MSFC-564_ Abstract

The University of Cincinnati

Department of Aerospace Engineering and Engineering Mechanics

Graduate Seminar

"Is There Water on the Moon? NASA's LCROSS Mission"

Mr. Steven Noneman NASA's Marshall Space Flight Center

Dates: November 9, 2007 Time: 3:00 - 4:00 p.m. Place: 755 Baldwin

ABSTRACT

NASA is preparing for its return to the moon with the Lunar CRater Observation and Sensing Satellite (LCROSS) mission. This secondary payload spacecraft will travel with the Lunar Reconnaissance Orbiter (LRO) satellite to the Moon on the same Atlas-V 401 Centaur rocket launched from Cape Canaveral Air Force Station, Florida.

The LCROSS mission will robotically seek to determine the presence of water ice at the Moon's South Pole. This mission provides a 2300kg (5070 lb) Kinetic Impactor that creates nearly a 1000 metric ton plume of lunar ejecta (more than 200 times the energy of Lunar Prospector (LP)) which will be visible from a number of Lunar-orbital and Earth-based assets. The impact will excavate a much larger area, and the resultant 70km plume will provide a much longer window of observation than would be possible if limited to a 1000kg Secondary Payload impact. The 1000kg Secondary Payload budget is efficiently used to provide a highly modular and reconfigurable LCROSS Spacecraft with extensive heritage to accurately guide the expended Centaur into the crater. Upon separation, LCROSS flies through the impact plume, telemetering real-time images and characterizing water ice in the plume with infrared cameras and spectrometers. LCROSS then becomes a 700kg impactor itself, to provide a second opportunity to study the nature of the Lunar Regolith. LCROSS provides a critical ground-truth for Lunar Prospector and LRO neutron and radar maps, making it possible to assess the total lunar water inventory.

BIOGRAPHICAL SKETCH

Steven R. Noneman is the Mission Manager for the Lunar Crater Observation and Sensing Satellite (LCROSS) in Lunar Precursor Robotic Program Office at NASA's Marshall Space Flight Center (MSFC). The LCROSS spacecraft is scheduled to launch in 2008, fly to the moon, and impact a permanently shadowed crater at its south pole in search of water.

He has worked for NASA since 1974. He is a 2006 graduate of NASA's Leadership Development Program that included assignments at NASA Headquarters in the Exploration Systems Mission Directorate and with the RAND Corporation.

He has chaired a Source Evaluation Board responsible for evaluating proposals to select a contractor for the Huntsville Operations Support Center (HOSC) services contract. He was the Lead Engineer for Operations Analysis for the Space Launch Initiative (SLI) in the Systems Engineering and Integration Office. He was the Assistant Group Lead for the Training and Crew Operations Group in the Flight Projects Directorate, and Chief of the Training Branch.

He is an Associate Fellow of the American Institute of Aeronautics and Astronautics (AIAA), and is a member of AIAA's Board of Directors representing the southeastern region of the United States. His education includes a Master of Science degree in Systems Engineering from University of Alabama in Huntsville (1984) and a Bachelor of Science in Aerospace Engineering from the University of Cincinnati (1978).

Please Post

Is there water on the moon?

NASA's LCROSS Mission
September 2007
Steven R. Noneman

We return to the Moon!

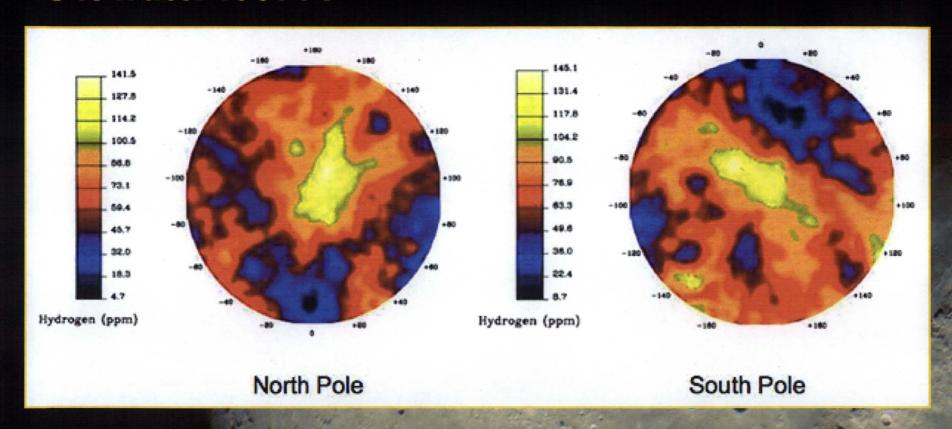
- The Vision for Space Exploration includes objectives for robotic and human spaceflight:
 - Implement a sustained and affordable human and robotic program to explore the solar system and beyond;
 - Extend human presence across the solar system, starting with a human return to the Moon by the year 2020, in preparation for human exploration of Mars and other destinations;
- A lunar outpost is envisioned... but how will it work???

Why look for water?

- Humans at a lunar outpost will need water:
 - Option 1: Carry it there.
 - Option 2: Use water that may be there already!
- Carrying water to the moon will be expensive!
- Learning to "Live off the land" could make sustainability of a lunar outpost easier and cheaper.



Hydrogen has been detected at the poles... Is it water ice???



Lunar Prospector neutron spectrometer maps of the lunar poles.

These low resolution data indicate elevated concentrations of hydrogen at both poles; it does not tell us the form of the hydrogen.

Map courtesy of D. Lawrence, Los Alamos National Laboratory.

Where will we look? **Radar Topography** (Margot et la., 1999) Cabaeus Sh Amundsen Fa Shackleton 100 km Lunar Prospector Hydrogen Map (Maurice et la., 2003)

How can we look for water?

With a robotic spacecraft:

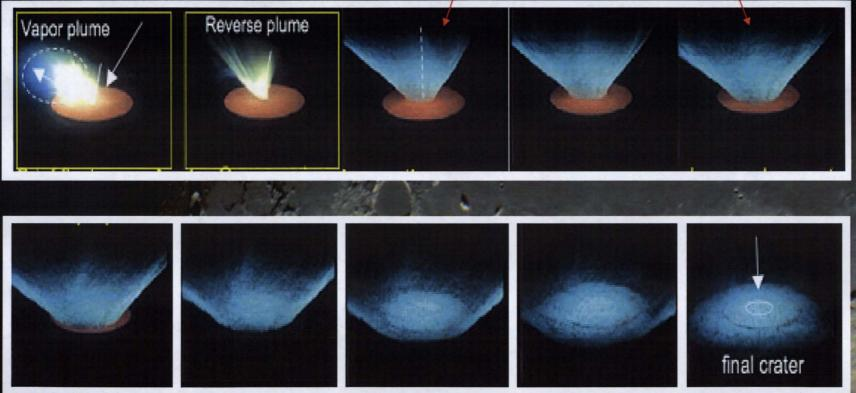
The Lunar Crater
 Observation and
 Sensing Satellite
 (LCROSS)



Concept



Ejecta Curtain



Peter Schultz

- Impact the moon at 2.5 km/sec with a Centaur upper stage and create an ejecta cloud that may reach 30 km about the surface
- Observe the impact and ejecta with instruments that can detect water

Instruments


LCROSS Payload Science Instrument		Sponsorship	Measurement		
	Visible Camera	Ecliptic Enterprises RocketCam	Visible context imagery; Monitor exacta cloud morphology; Determine visible grain properties		
	Near Infrared Cameras	Goodrich Sensors Unlimited SU320-KTX	NIR (1.1-1.7 um) context imagery; Monitor exacta cloud morphology; Determine NIR grain properties; Water concentration maps		
	Mid-Infrared Cameras	Thermoteknix MIRIC TB2-30	MIR (6.5-15 um) thermal image; Monitor the exacta cloud morphology; Determine MIR grain properties; Measure thermal evolution ejecta cloud; Remnant crater imagery		
	Visible Spectrometer	Ocean Optics	Visible (260-660 nm) emission and reflectance spectroscopy of vapor plume, ejecta cloud; Measure grain properties; Measure emission H2O vapor disso iation, OH- (308nm) and H2O+ (609nm) fluorescence		
	Near Infrared Spectrometers	Polychromix	NIR (1.4-2.4 um) emission and reflectance spectroscopy of vapor plume, ejecta cloud; Measure grain properties; Measure broad H2O ice features; Occultation viewer to measure water vapor absorption by cloud particles		
	Total Luminance Photometer (TLP)	Ames	Measure total impact flash luminance (400-1000 nm), magnitude and decay of luminance curve		
	Data Handling Unit (DHU)	Ecliptic Enterprises	Instrument control and data acquisition		

Mission System

 LCROSS Shepherding Spacecraft

CentaurUpper Stage

Shepherding Spacecraft



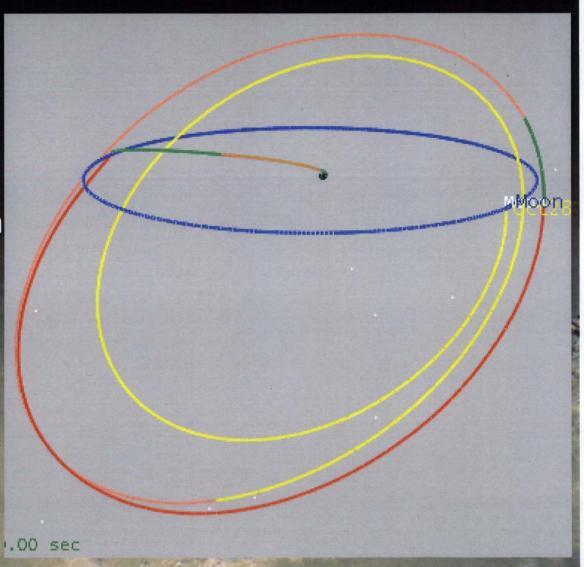
Subsystems


- Command and Data Handling
- Electrical Power
- Thermal Control
- Payload
- Communications
- Propulsion
- Structures
- Attitude Control

	SV State						
	Launch	Activation	Cruise	Maneuver	Science	Survival	
C&DH		The second second					
CADH		Grant B		N INC.		ERVINER	
PDE				S STORY			
EPS						Partie	
. PSE		MERCH	A CALLS	A MARCHIS		E STATE	
Solar Array	THE STATE OF THE S			The same	HANGE -	RANCE	
Batteries	R. Carl					TO A SA	
TCS							
Operational Htrs		FIRE DE					
Survival Htrs		No Alexander	AND STATES	A STATE OF		AGENER	
Payload							
DHU			140181		THE REAL PROPERTY.		
Sensors					STATE OF		
Comm					11/2/18		
Transponder		A SECTION	BENEFIT .	MERCH			
Omni		S. A. S. S.					
MGA					St. S. AV		
ACS					Magaz		
IRU			E TOTAL				
Sun Sensors			Bre.				
Star Tracker							
Propulsion					The state of		
5N Thrusters	127.36			N TELEPINE		Car Ton	
22N Thrusters	12,32						
5N Cat Bed Htr						1	
22N Cat Bed Htr							

Trajectory

- 3.5 Month Cruise
- 400,000x700,000km
 earth orbit
- Flyby of lunar north pole for lunar gravity assisted plane change
- Impacts south pole of Moon.

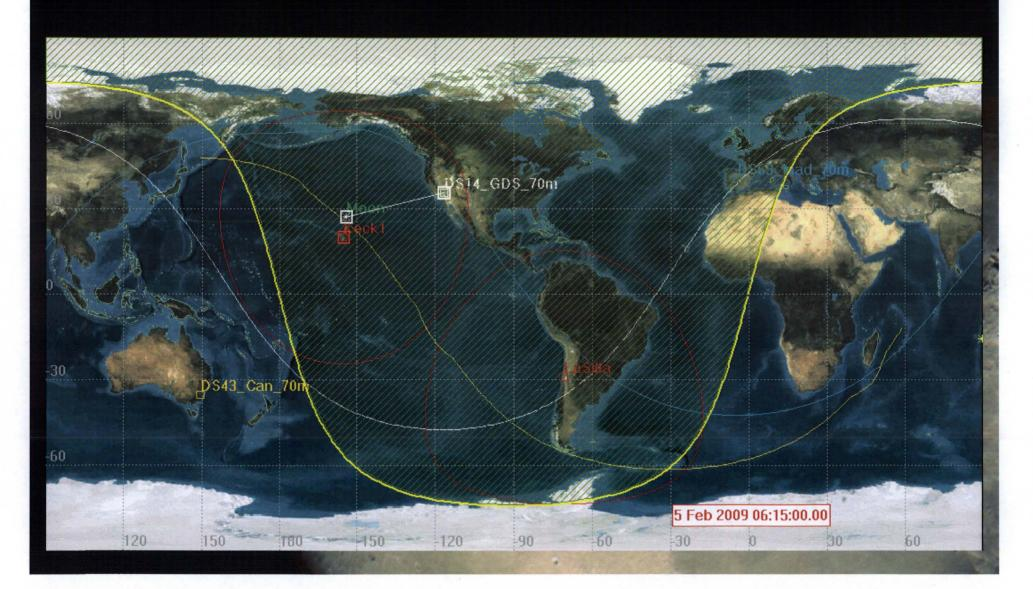




Schedule

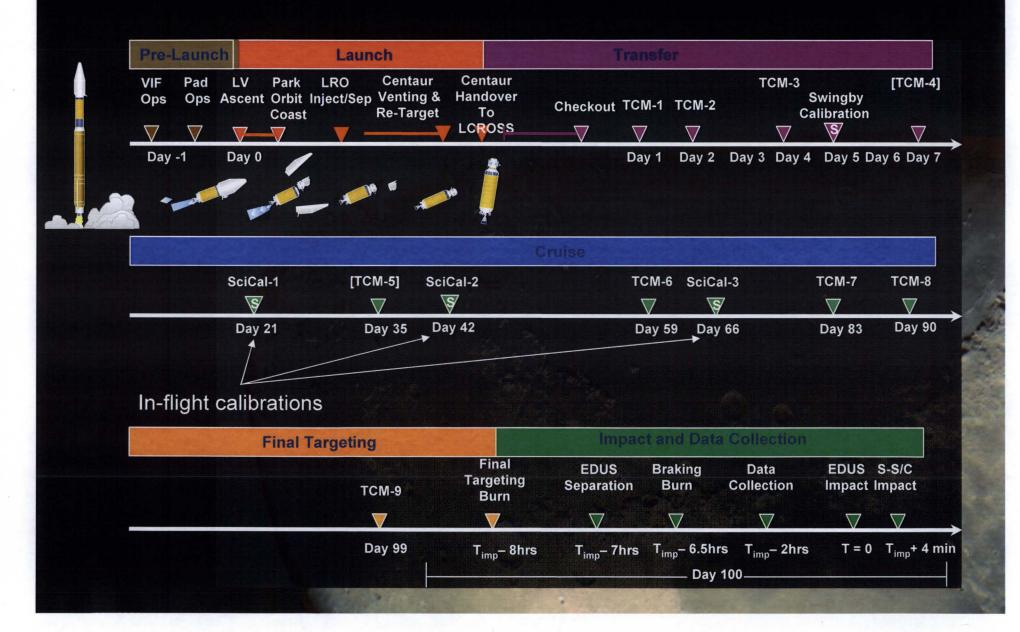
- Launch: October 28, 2008
- Impact: February 5, 2009; 0615Z
 - Mission duration: 3.5 months
 - Impact angle: ~65 degrees from local horizontal
 - Crater: Faustini

Oct. 28 Baseline Description: Impact Observation from Earth



Questions

Baseline Mission Timeline [Oct. 28, 2008 Launch]



Space to Ground Data Flow Diagram

