
2016 Mission Operations Working Group Earth Observing-1 (EO-1)



ALI False-Color Image, 2014 San Miguel Volcano



ALI True-Color Image, 2013 Bird Sanctuary in India




ALI False-Color Image, 2013 Fire in Australia





EO-1 Complimenting Landsat 8 and MODIS





EO-1 ALI complementing OLI. When the Villarrica Volcano erupted, EO-1 was able to acquire an image on March 5, 2015 – five days before the next Landsat 8 overpass.




EO-1 ALI night-time image of the Vatnajokull volcano complementing MODIS (top).





EO-1 Image Gallery




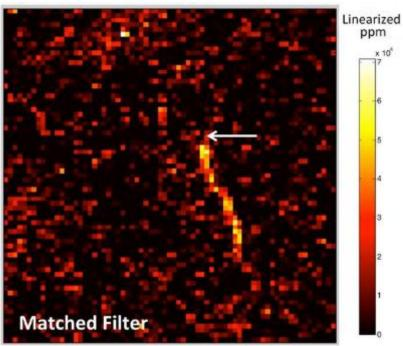


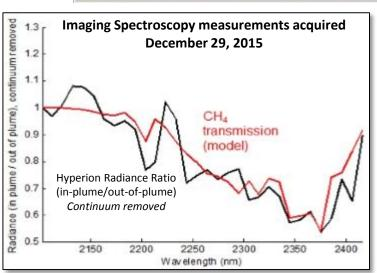
EO-1 ALI night-time image of Holuhraun Iceland volcano



Hyperion Detects the California Methane Leak








On January 1, 2016, Hyperion imaged the massive methane leak in the Aliso Canyon region of California. David Thompson's (JPL) algorithm detected the methane leak within the Hyperion data and showed a pronounced plume trending to the south. Since then, six additional acquisitions have been made, thanks to EO-1's ability to rapidly schedule, reorient satellite attitude, and quickly process and distribute the data.

Flooding on the Mississippi River



2016 Flooding on the Mississippi River

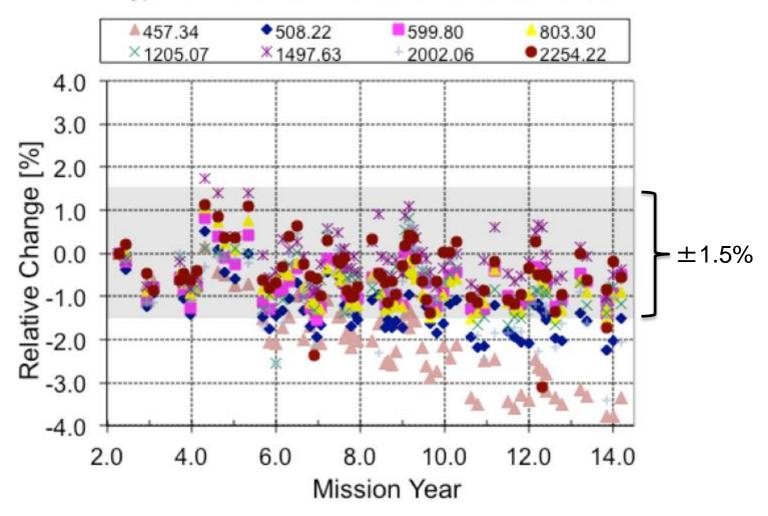


EO-1 Phase F Decommissioning Timeline

	Beginning Date				
Mission Operations, Science and Decommissioning Timeline	of Activity	Duration	Comments		
Science Activities			Selected Key Activities		
Generate Level 2 Reflectance		1 year	Provided on demand, improvements for water and diverse terrain		
Prototype Land Cover Products			For HyspIRI, NASA TE, C Cycle and Climate Change, Bio-physical variables (Veg. fraction, pigments, LAI, moisture, Albedo)		
Support NASA SLI and NEW Satellite Missions	10/1/16		Data fusion and prototype products (ALI, Hyperion, Landsat, SENTINEL 2 MSI)		
Spectral time series for VEGETATION targets			FLUX sites, instrumented sites (e.g. SpecNet, LED), LTER, etc.		
Spectral time series for CAL/VAL targets			CEOS PICS, VIS/NIR sensor intercomparison		
Disaster Response and Mitigation	12/31/16		Relief efforts- floods, hurricanes, fires, volcanoes		
Decommissioning Timeline			From receipt of termination notice to total close-out of EO-1 mission		
Receive direction for NASA HQ to begin termination process flow	8/31/16	1 day	Initial trigger to begin proposed steps below		
Update End of Mission Plan & develop decommissioning plan	9/30/16	30 days	As the mission is closer to a baseline EOMP, Final EOMP and Decommissioning Plan will require less time to be completed		
Notification of Intent to Terminate is sent to Administrator with updated EOMP	10/1/16	1 day	Per NASA Policy Directive NPD8010.3B Notification of Intent to Decommission o Terminate Operating Space Systems and terminate Missions		
Prepare for Decommission Review	11/15/16	45 days	Days from Intent to Terminate Notification		
Decommission Review	11/16/16	1 day	This is KDP-F #1		
HQ authorizes decommissioning & termination	11/23/16	5 days	Allowing HQ to make decision 5 days following Decommissioning Review		
Passivation Simulation and Rehearsals	12/15/16	25 days	Days from Intent to Terminate Notification		
EO-1 Key Decision Point – Phase F	12/15/16	30 days	Days from Decommission Review		
Wait a minimum of 90 days following Notification of Intent to Terminate	1/1/17	90 days	Per NASA Policy Directive NPD8010.3B Notification of Intent to Decommission or Terminate Operating Space Systems and terminate missions		
Perform Pulse Plasma Thruster Test with all instruments ON to assess contamination	1/12/17	7 days	Could consider performing prior to HQ authorization to decommission at KDP-F		
Disposal Readiness Review	2/1/17	7 days	This is KDP-F #2		
Execute passivation activities	2/15/17	15 days	See end of mission plan for details.		
Decommission Ground System Hardware (Excess)					
and Archive all documentation	2/21/17	30 days			
Code 500 (TWIKI)	3/31/17				
Facilities/Equipment Disposal					
Contract/Agreement Modification and/or Closeout	4/1/17	30 days			
EO-1 Operations and Science Documentation Closeout and Archive	4/1/17	180 days	Upload to Wiki and meet National Archive requirements with DVD's		
Spacecraft Final Report	6/30/17	75 days	Days from passivation completion		

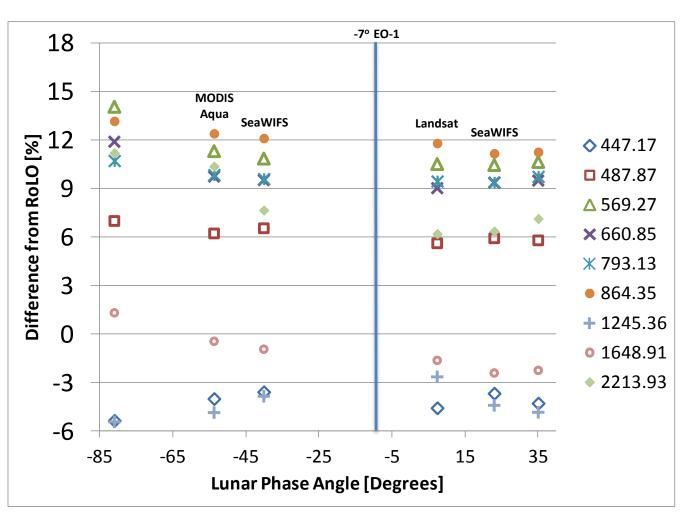
Hyperion Lunar Trends

Hyperion Lunar Cal. Trends for Selected Bands



This figure shows the trending of the lunar calibration data over the mission duration. The plot shows that, except for the shortest wavelength in the VNIR focal plane (\triangleq :457.34), the Hyperion data are stable to within \pm 1.5%. The data have been normalized to the first acquisition point, and are expressed as percent change from the beginning.

Comparisons with ROLO at Various Phase Angles



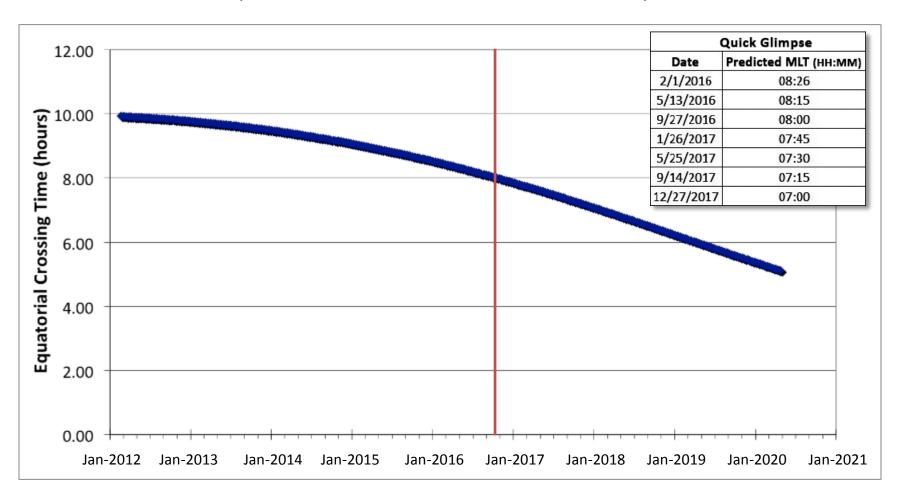
Some bands show signs of phase angle dependencies, e.g. 569, 660, 793, 864 and 1648 nm.



SUMMARY: The ROLO model provides a convenient avenue to conduct overall trending of instrument performance. But the ROLO model is unable to characterize individual detectors.

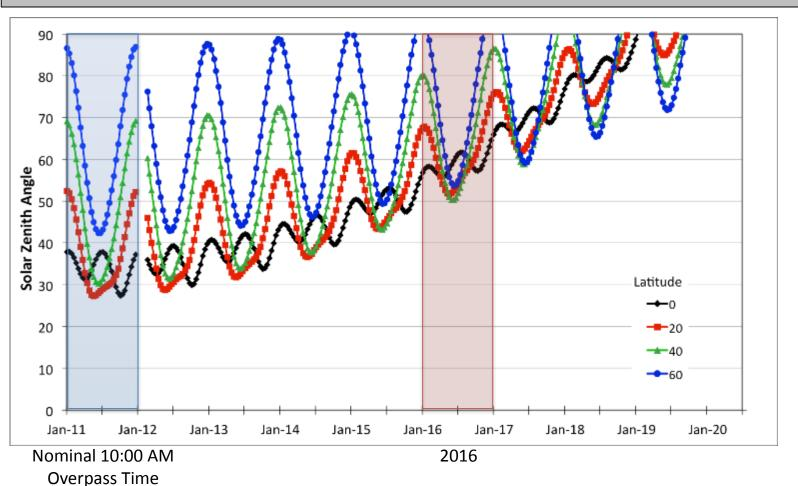
Change in EO-1 Equatorial Crossing Time

EO-1 ran out of orbital maintenance fuel in February 2011, when the Mean Local Time (MLT) was 10:00 AM. Since then it has been drifting lower in orbit and earlier in overpass time. EO-1 will reach 8:00 AM MLT by October 2016.



Solar Zenith Angle at EO-1 Overpass

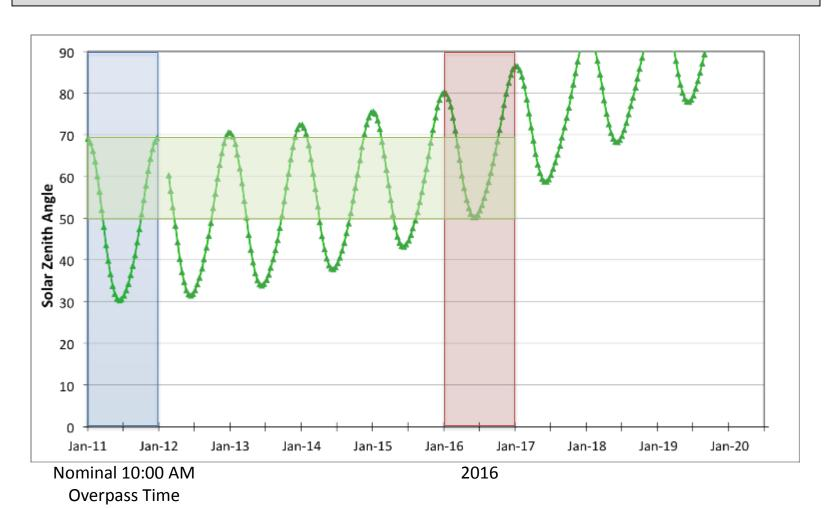
SZA depends on overpass time, latitude, and date. The larger SZAs occurring in 2016 have already been experienced by EO-1 in previous years (at higher latitudes and during winters).



Lines represent SZA at overpass time for different latitude bands

Solar Zenith Angle at EO-1 Overpass 40°N

For 40°N in 2016, approximately 60% of the time the SZA at EO-1 overpass time is within the previously experienced SZA range for that latitude.



EO-1 Flight Systems

- Health and Safety of spacecraft (S/C) and subsystems continuing nominal operations
- Power Systems are working nominally
 - After performing a cycle of VT changes to help condition the battery for longer use (improves state of charge, speed of charge and differential voltage), the EO-1 VT is now set to a VT level of 4.5
- Instruments performing nominally
 - Solar and Lunar Calibrations routine including slow scan Hyperion and a negative phase angle lunar calibration to aid Landsat-8 in calibration
- No Life Limiting items identified that would prohibit passivation

EO-1 Mission Enhancements

- The EO-1 mission is out of usable fuel since February
 2011 but attitude control system (ACS) fully functional
 - The spacecraft is no longer tasked to perform MLT maintenance burns (inclination burns).
- With a transition from MOPSS (old) to ASPEN (new) and CMS (old) to SCP (new) mission planning systems, the FOT couldn't initially perform Delta-V maneuvers.
- The FOT created procedures and implemented a way to perform Delta-V maneuvers on the new mission planning systems to perform debris avoidance maneuvers.

EO-1 Mission Enhancements

EO-1 Lunar Calibration Modifications

- EO-1 FOT created a way to perform a single scan Hyperion centered lunar calibration
 - This calibration is performed prior to a positive phase nominal 4 scan lunar calibration with ALI and Hyperion
- Removed all atmospheric corrector (AC) commands and reduced the nominal 5 scan positive phase lunar calibration to a nominal 4 scan positive phase lunar calibration (removed all AC scans/commands).
- Conducted negative phase lunar calibrations in conjunction with Landsat-8

EO-1 Debris Avoidance Maneuver

- The EO-1 spacecraft had a close approach with a (FENGYUN 1C DEB) on 5/10/2014 at 17:57:40 GMT
 - Miss distance of ~167m
- The EO-1 FOT team worked with ESMO and CARA to plan and perform a 10 second Delta-V maneuver on 9 May 2014 at 13:30 GMT.
 - The Burn was successful, the spacecraft thrusters fired for the full 10 seconds.

EO-1 Recent Anomalies

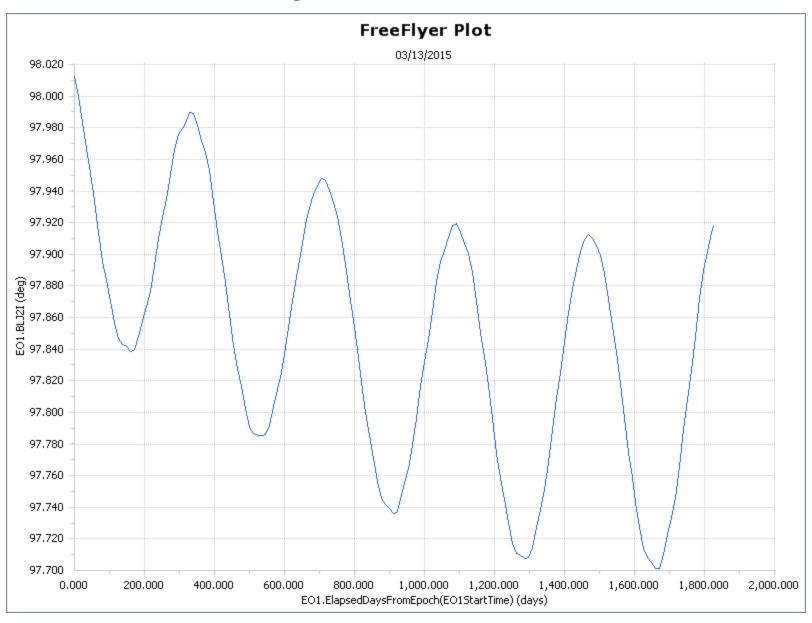
All Anomaly Reports available at

https://eo1.gsfc.nasa.gov/

EO-1 Orbital Information

- EO-1 Orbit Information on 03/13/15 00:00:00z
 - Semi-major Axis = 7065.655 Km
 - Eccentricity = 0.000545
 - Inclination = 97.936 Deg
 - RAAN = 338.705 Deg
 - Argument of Perigee = 50.504 Deg
 - True Anomaly = 137.525 Deg
 - Altitude at Apogee = 691.366 Km
 - Altitude at Perigee = 683.669 Km

Earth Observing-1 Inclination Status for the MOWG



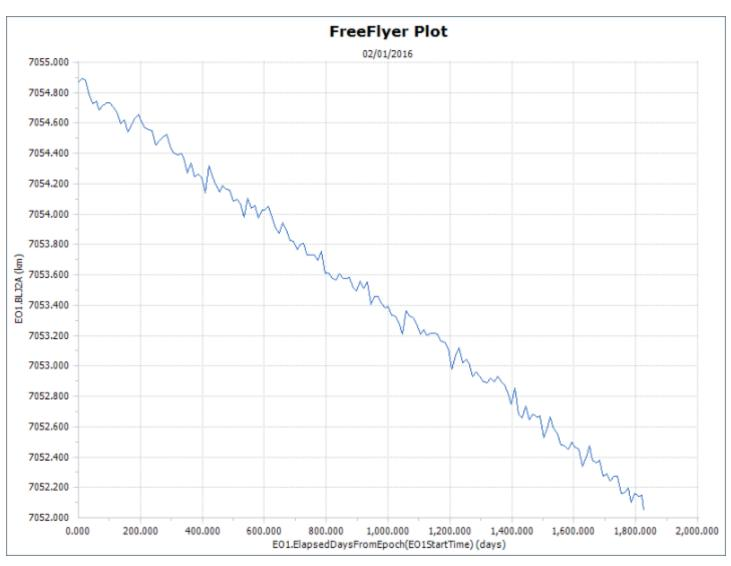
ALI data taken at an 8 AM equatorial crossing time is valuable in spite of the decline in SNR

- The ALI SNR is inherently 6 to 10X (~800%) that of ETM+.
- The ALI signal at 8 AM always exceeds 50% of the 10 AM.
- ALI SNR at 8 AM will be 3 to 5X better than that of ETM+ at 10 AM.
- EO-1 will not reach an 8 AM crossing time until October 2016.

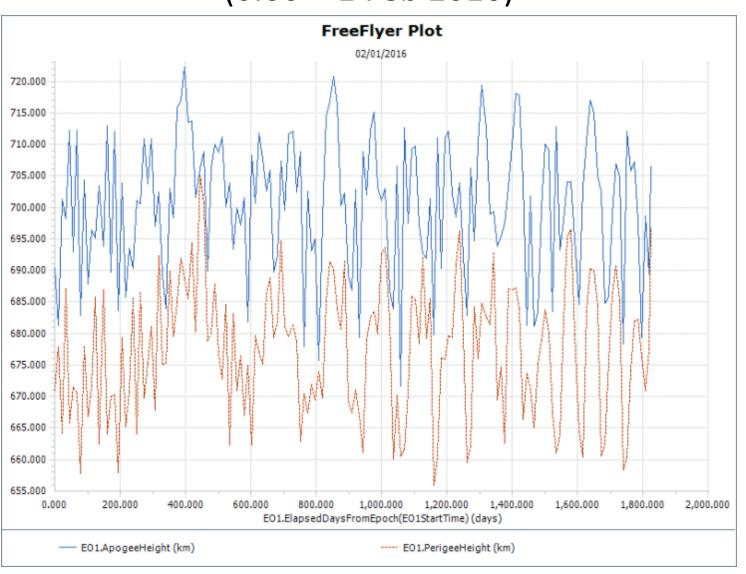
Crossing Time at Equator	March 22		June 22		September 22		December 22		
	Elevation (degrees)	cos(SZA)							
8:00 AM	28.3	0.47	26.9	0.45	31.8	0.53	27.7	0.46	
8:30 AM	35.8	0.58	33.5	0.55	39.3	0.63	34.3	0.56	
9:00 AM	43.8	0.69	40.1	0.64	54.3	0.81	40.8	0.65	
9:30 AM	50.8	0.77	46.3	0.72	46.8	0.73	47.0	0.73	
10:00 AM	58.3	0.85	52.3	0.79	61.8	0.88	52.9	0.80	
12:00 PM	88.14	1.00	66.57	0.92	88.17	1.00	66.57	0.92	
Signal@8 AM Signal@10 AM		0.56		0.57		0.60		0.58	

Signal (i.e. solar irradiance) is a function of the cosine of the solar zenith angle (SZA).

EO-1 Orbit Plots 5 Year Outlook Semi-Major Axis Altitude (0.00 Feb 2016)

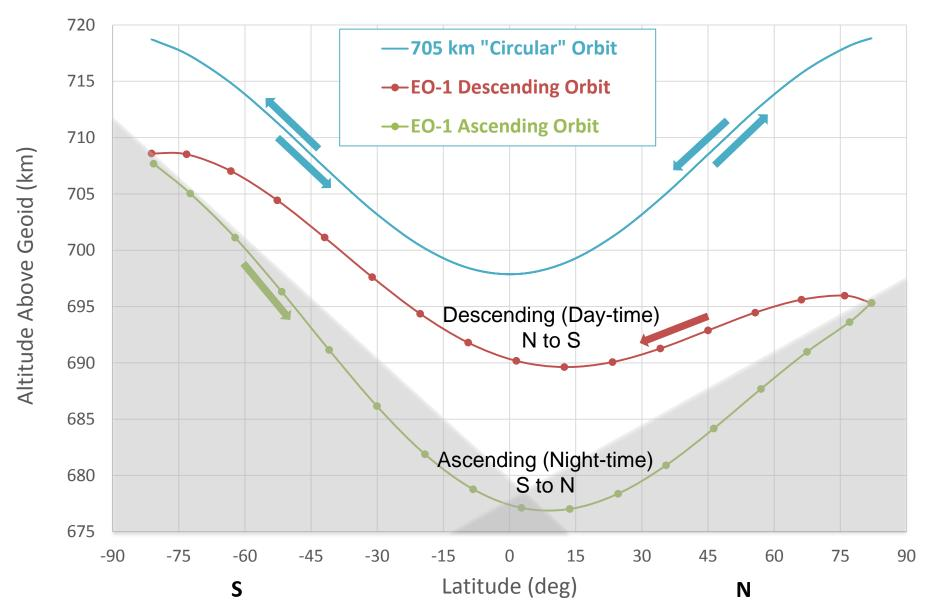


EO-1 Orbit Plots 5 Year Outlook Apogee and Perigee Altitude (0.00 = 1 Feb 2016)



EO-1 Altitude as a Function of Latitude

(for the first orbit on January 4, 2015)



Future NASA Budget Outlook

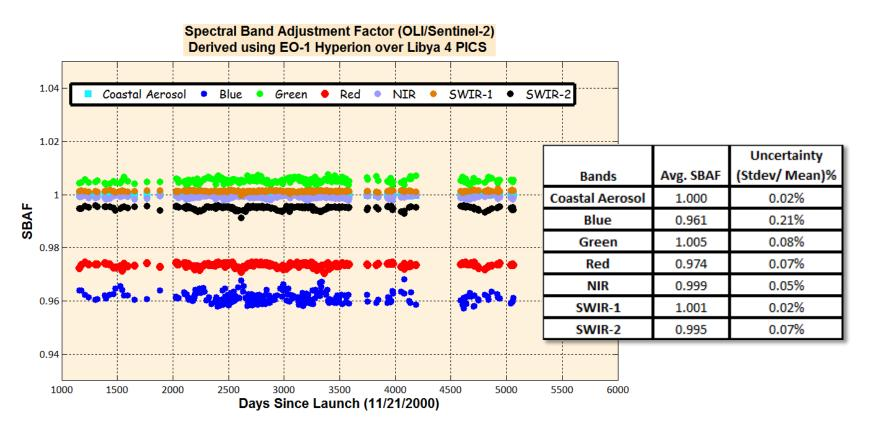
- Full year of operations during FY2016 with decommissioning starting October 2016 has been authorized
- Phase F report for decommissioning management starting October 2016 submitted to NASA Headquarters 31 March 2016

Backup

EO-1 New Ground Stations

- EO-1 Flight Operations Team (FOT), Earth Observing Systems (EOS) Data and Operations System (EDOS), Near Earth Networks Services (NENS), Universal Space Network (USN), and Wallops and White Sands scheduling personnel worked to switch from PF1/PF2 to Northern Alaska ground stations
 - testing of S-band uplink/downlink, X-band downlink, and telemetry tracking for new ground stations in northern Alaska designated USAK-02/03/04
 - coordination of firewall rule updates
 - conducting test passes over the new ground stations
 - implementation of modifications to the ground and flight software to point the satellite antenna at the correct locations
 - analysis of the command link, telemetry receipt, science data capture, and ranging/tracking data files for operational readiness

The Long Term Stability of Hyperion



- The alternative way to understand and assess the stability of Hyperion is to perform a SBAF time series study.
 - Figure shows the SBAF (OLI/S2) stability is better than 0.1% for last 12 years (except for blue band).
 - This would also mean that constraint on simultaneous image pair based cross calibration can be relaxed to take advantage of the long term stability of the site,

The stability of Landsat 8 and Sentinel-2 reduces the impact of an eventual loss of Hyperion.

Helder, et al. 2015