# **General Disclaimer**

# One or more of the Following Statements may affect this Document

- This document has been reproduced from the best copy furnished by the organizational source. It is being released in the interest of making available as much information as possible.
- This document may contain data, which exceeds the sheet parameters. It was furnished in this condition by the organizational source and is the best copy available.
- This document may contain tone-on-tone or color graphs, charts and/or pictures, which have been reproduced in black and white.
- This document is paginated as submitted by the original source.
- Portions of this document are not fully legible due to the historical nature of some of the material. However, it is the best reproduction available from the original submission.

Produced by the NASA Center for Aerospace Information (CASI)

SOLAR RADIATION OBSERVATION STATIONS

WITH

COMPLETE LISTING OF DATA ARCHIVED BY THE NATIONAL CLIMATIC CENTER, ASHEVILLE, NORTH CAROLINA AND

INITIAL LISTING OF DATA NOT CURRENTLY ARCHIVED

# Center for Environmental and Energy Studies



(NASA-CR-150177) SOLAR RADIATION OBSERVATION STATICNS WITH COMPLETE LISTING OF DATA ARCHIVED BY THE NATIONAL CLIMATIC CENTER, ASHEVILLE, NOFTH CARCLINA AND INITIAL LISTING OF DATA NOT (Alabama Univ., G3/92 13844

November 1976



# SOLAR RADIATION OBSERVATION STATIONS

WITH

COMPLETE LISTING OF DATA ARCHIVED BY THE NATIONAL

CLIMATIC CENTER, ASHEVILLE, NORTH CAROLINA

AND

INITIAL LISTING OF DATA NOT CURRENTLY ARCHIVED

by

E. A. Carter R. E. Wells B. B. Williams

CENTER FOR ENVIRONMENTAL AND ENERGY STUDIES The University of Alabama in Huntsville P. O. Box 1247 Huntsville, Alabama 35807

November 1976

prepared for:

4

1

•

ي أ م

.

The second second

 $\sim$ 

THE UNITED STATES ENERGY RESEARCH AND DEVELOPMENT ADMINISTRATION DIVISION OF SOLAR ENERGY UNDER CONTRACT NAS8-31293

# SOLAR RADIATION OBSERVATION STATIONS

WITH

COMPLETE LISTING OF DATA ARCHIVED BY THE NATIONAL

CLIMATIC CENTER, ASHEVILLE, NORTH CAROLINA

AND

INITIAL LISTING OF DATA NOT CURRENTLY ARCHIVED

by

E. A. Carter R. E. Wells B. B. Williams

prepared for:

Character 1

i i

f i

ALTERNAL CALL

THE UNITED STATES ENERGY RESEARCH AND DEVELOPMENT ADMINISTRATION DIVISION OF SOLAR ENERGY UNDER CONTRACT NAS8-31293

Reviewed and Approved by:

en

David L. Christensen, Research Associate Principal Investigator, NASA Contract NAS8-31293 The University of Alabama in Huntsville Huntsville, Alabama

#### FOREWORD

This document presents the results of work performed by the Center for Environmental and Energy Studies, The University of Alabama in Huntsville, under Contract NAS8-31293. Mr. E. A. Carter is the UAH Task Team Leader and and Mr. O. L. Smith is the NASA Task Coordinator. Mr. David L. Christensen is the Principal Investigator of the contract. Mr. Fred Koomanoff is the ERDA Technical Coordinator.

#### ACKNOWLEDGEMENT

The authors acknowledge the help and cooperation from many organizations listed herein and appreciate the willing support of individuals who provided information for this report. Particular thanks are expressed to Mr. Fred Koomanoff and Mr. Michael Riches of the ERDA Division of Solar Energy; Mr. Edwin Flowers of the NOAA, Boulder, Colorado; and Mr. Frank Quinlan of the National Climatic Center, Asheville, North Carolina, for their direct support and participation.

#### NOTICE

3

.

. .

"This report was prepared to document work sponsored by the United States Government. Neither the United States nor its agent, the United States Energy Research and Development Administration, nor any federal employees, nor any of their contractors, subcontractors or their employees, make any warranty, express or implied, or assume any legal liability or responsibility for the accuracy, completeness, or usefulness of any information, apparatus, product or process disclosed, or represent that its use would not infringe privately owned rights."

i

#### ABSTRACT

The National Climatic Center (NCC) is re-evaluating the solar radiation data of the National Weather Service (NWS) which has been collected over the past 25 years and stored at the NCC, Asheville, North Carolina. Appendix A is a listing of these data from 150 solar radiation stations.

Hourly data from twenty-six stations in the contiguous United States are being rehabilitated and a standard year will be established for these stations. This work should be completed in December 1976. Daily solar radiation data for an additional twenty-nine stations will be rehabilitated. The twenty-six stations plus the additional twenty-nine stations will then have a standard year established using daily solar radiation data.

The Energy Research and Development Administration (ERDA) is examining solar radiation data from areas of the U. S. not covered by the observations archived at the NCC. These data which can be rehabilitated will supplement the NCC data and augment the historical solar radiation data of the U. S.

The NWS is initiating a program to collect solar radiation data with better controls on maintenance of equipment and recording procedures. A new NWS solar radiation station network with thirty-four stations in the contiguous U. S. and one in Alaska will be in operation in the near future.

Various state government organizations, utilities, universities, and private companies are also measuring solar radiation, as well as the Energy Research and Development Administration (ERDA), the Environmental Protection Agency (EPA), and other Federal government organizations. This report lists these organizations, the 166 stations where solar radiation observations were taken, the type of equipment used, the form of the recorded data, and the period of operation of each station. With this broader knowledge of solar radiation data sources, an expanded data base can be established which should benefit all who are interested in solar energy.

This document was prepared with the support and cooperation of the Energy Research and Development Administration, the National Aeronautics and Space Administration, the National Oceanic and Atmospheric Administration, and many other organizations. A source list of all organizations which participated in this survey is included herein.

1

Much of the solar radiation data listed in this report was recorded for specific requirements and may not be applicable to solar energy projects. Careful consideration should be exercised during the process of selecting data which may be applicable. Also, this report does not include evaluations of the radiation observational data nor was actual data collected as part of this research effort.

i1

Many changes should occur over the next few years in station locations, observational equipment, and recording techniques for solar radiation measurements. The assistance of the reader is respectfully requested in reporting these changes and in identifying any sources of solar radiation data not included in this report.

1.1

ŝ.

Karana A

ù i

<u>h</u> - #

# TABLE OF CONTENTS

÷...÷

e in

8 i 4

÷.,

4 E

3.

I.	INTRODUCTION		. 1
II.	SOURCES OF D	DATA	. 3
	Energy Resea State Organi Environmenta Power Compar Universities Other Organi	ather Service	3 4 4 4 4
III.	CONCLUSIONS AND RECOMMENDATIONS		
	FIGURE 1.	Location of Solar Radiation Stations with Data Archived at the National Climatic Center, Asheville, North Carolina, from Appendix A	. 8
	FIGURE 2.	Location of Solar Radiation Stations with Data Not Archived at the National Climatic Center, Asheville, North Carolina, from Appendix B and Addendum	• 9
	FIGURE 3.	New National Weather Service Solar Radiation Station Network (Station at Fairbanks, Alaska, Not Indicated)	. 10
	FIGURE 4.	Stations with Solar Radiation Observations to Augment the Historical Data at NCC	. 11
	FIGURE 5.	NWS Stations with Rehabilitated Solar Radiation Data and with an Hourly and Daily Standard Year Established	. 12
	LIST OF SOURCES OF INFORMATION ON SOLAR RADIATION STATIONS		
	REFERENCES		
	APPENDIX A	Solar Radiation Observing Stations with Data Archived at the National Climatic Center, Asheville, North Carolina	Δ-1

APPENDIX	В	Solar Radiation Observing Stations with Data Not Archived at the National	
		Climatic Center, Asheville, North Carolina (With Addendum)	B-1
APPENDIX	C	Methodology Used to Screen Solar Radiation Sites for Data to Augment the Historical Data at NCC	C-1
APPENDIX	D	Questionnaire to Identify Solar Radiation Data	D-1

v

1. 1. 1.

a strange

and the second second

-104 42752.04 B

L instantion

a pressent a

ſ

trace and the

kontrais.

furne a

#### I. INTRODUCTION

With the recent increased interest in uses of solar energy, there is a corresponding need for solar radiation data. While there have been programs for many years to collect such data, interest and support of the programs have been varied and generally short-lived. Until recently, the solar radiation data collection program maintained by the National Weather Service received only modest support because there was no urgent demand for the data, and organizations with local needs could establish their own programs. Some solar radiation data reached the National Weather Service (NWS) archives at the National Climatic Center (NCC) in Asheville, North Carolina, through the NWS Cooperative Program. However, if the solar radiation data was not recorded at or near a National Weather Service Station, it was not included in the standard NCC solar radiation card decks used for automated data processing.

The present urgent need for solar radiation data justified a project to locate as many additional solar radiation data sources as possible. This report is the documented results of the UAH efforts to locate such data and to record such potentially useful information. To make the report as complete as possible, locations where National Weather Service data have been recorded, stations which will have their data rehabilitated and a standard year established, areas under consideration by the Energy Research and Development Administration from which solar radiation data could be obtained to augment the historical data at NCC, and a map of the new National Weather Service solar radiation network are also included.

To keep this recorded information up to date and as useful as possible, it is hoped that those interested will provide any needed changes or comments and additional data for future publications. As a result of this project, the technical community may learn of the efforts and existence of solar radiation observations and possibly avoid expensive and time consuming duplication of such research activities.

This report does not attempt to evaluate solar radiation data nor confirm validity of any of the information provided by the various sources. Solar radiation observations generally have been taken to meet special local requirements and may or may not be appropriate for a new requirement. The National Climatic Center is currently re-evaluating solar radiation data and their advice should be sought for the use of the data. Comments on the quality of the National Weather Service pyranometer network data are included in Reference 1. The quality of any recorded solar radiation data should be carefully reviewed in order to use it properly.

Reports of summarized solar radiation data encountered during the preparation of this document are listed in the references. This listing is not intended to be comprehensive and the references are included for the reader's convenience.

1

The list of National Weather Service solar radiation stations with data archived at the National Climatic Center is organized by states in Appendix A and the locations of data stations in the contiguous U. S. are shown in Figure 1. The stations with data not archived at the National Climatic Center are listed in Appendix B, with sub-groupings to identify the sources. The locations of these stations are shown in Figure 2. ERDA will collect some of these data and evaluate the observations. If the solar radiation measurements can be rehabilitated, ERDA will add these data to the historical data at NCC. The stations under consideration are shown in Figure 4.

An addendum has been added to list those stations from which information was received after Appendix B was printed.

The information on most of the radiation observational stations listed in Appendix B was obtained by contacting the organization and requesting that a questionnaire be completed. A copy of the questionnaire form which was used is included as Appendix D. Announcements of the project with a request for pertinent information were published in the <u>Bulletin of the</u> American Meteorological Society and The Solar Engineering Magazine.

Some of the information in Appendix B was obtained from various publications and in the section, "List of Sources of Information on Solar Radiation Stations", the publication or office from which the information was obtained is indicated. Reference 15 is a comprehensive listing of solar radiation measuring equipment which may be helpful in determining the types and quality of equipment used at the various locations. This effort was also a related research activity performed by The University of Alabama in Huntsville, Center for Environmental and Energy Studies.

#### II. SOURCES OF DATA

#### National Weather Service

The National Weather Service data from both prime and cooperative stations provide the greatest assortment and geographical distribution of any solar radiation data available in this country (Figure 1 and Appendix A). Most of the data is stored on magentic tape and is available for purchase from the National Climatic Center. Further details are included in References 1 and 2. The national solar radiation archives are being re-evaluated and considerable progress on improving quality is expected.

The data from twenty-six stations in the contiguous U.S. have been selected for rehabilitation and a standard year for hourly data and daily data will be established by December 1976. The stations are indicated in Figure 5. Daily solar radiation data for an additional twenty-nine stations will be rehabilitated. This will provide fifty-five stations which will have standard years established for daily solar radiation. The twenty-nine stations have not been determined at present.

#### Energy Research and Development Administration (ERDA)

ERDA and the National Oceanic and Atmospheric Administration (NOAA) are cooperating in the upgrading of solar radiation measurements. ERDA and the National Climatic Center of NOAA are coordinating the rehabilitation of solar radiation data and expansion of the data base. Locations with solar radiation stations have been selected to supplement the NWS stations which have data archived at NCC (Figure 4).

The rationale used in the selection of these locations was: (1) basic network of NWS did not have a solar radiation station in the area; (2) climatic and solar radiation maps indicated the weather regime of the area was different from weather in surrounding areas where solar radiation stations were located; (3) a study by The University of Alabama in Huntsville had determined that a solar radiation station existed at the location with data which could possibly be rehabilitated using the same basics as used by NCC to rehabilitate NWS data. Appendix C gives more detail on methodology used to screen possible additional archival sites. These data will supplement and expand the data base and augment the historical solar radiation data of the United States.

#### State Organizations

Various state departments have recorded and/or compiled solar radiation measurements. Some state organizations have published summaries of their state's climatic conditions and solar radiation measurements. References 3, 4 and 5 are examples.

The Department of Water Resources, Division of Resources Development for the State of California, has compiled an extensive collection of solar radiation observations which were taken in and near California (Reference 6). The Atmospheric Science Research Center, State University of New York at Albany, has published a report of solar radiation measurements with summaries of radiation conditions for New York State (Reference 7).

Agriculture experiment stations have been recording solar radiation data for many years. Because these data were being used in conjunction with crop experiments and monitored closely, they probably represent the most reliable long-term records available. Many of the agricultural experiment stations have been part of the National Weather Service Cooperative Network with most of them operated in conjunction with state agricultural colleges and universities. Colleges and universities have frequently published solar radiation summaries. References 8 and 9 are examples.

#### Environmental Protection Agency

In recent years, the National Environmental Protection Agency (EPA) and some state and local environmental protection agencies have been measuring solar radiation because of its role in the formation of photochemical smog. Some of these data measurements recorded only ultraviolet radiation, with wavelengths of approximately 0.295 - 0.385 Microns. The most comprehensive data recorded by EPA has been in the St. Louis, Missouri, area, but EPA radiation studies include the administration of an atmospheric turbidity network of 80 stations (50 in the U.S. and 30 in other countries) to provide information on the earth's optical quality as it may relate to the distribution of the aerosol and gaseous pollution of the atmosphere (Reference 10).

# Power Companies and Tennessee Valley Authority (TVA)

Most power companies that record solar radiation data have started to do so only in the past few years. The initial purpose was for determining solar radiation effects on emissions and atmospheric thermal effects. TVA has a network of ten solar radiation and meteorological measuring stations, and several stations have been in operation for about ten years.

#### Universities

Solar radiation measurements at universities have been recorded for a variety of uses, from instruction to serious research. The records, therefore, vary widely in quality. Those supporting agricultural experiment stations are the most consistent, although their equipment was not intended for high resolution.

#### Other Organizations

The following organizations have been identified as having recorded some solar radiation data, but the observations have been generally sporadic, covering short periods for specific test purposes.

- 1. National Aeronautics and Space Administration
  - a. Marshall Space Flight Center
  - b. Jet Propulsion Laboratory
  - c. Flight Research Center
  - d. White Sands Test Facility

2. Department of Defense

a. U. S. Army b. U. S. Navy

1.

3. U. S. Geological Survey

4. U. S. Forest Service

5. U. S. Bureau of Reclamation

Private companies and organizations, some of which have provided data to the National Climatic Center for inclusion in the National Weather Service data tape, include:

Smithsonian Institution Eppley Laboratories Desert Sunshine Exposure Tests, Inc. Scripps Institute of Oceanography

#### Special Data Collections

Some organizations are compiling electronic tapes with weather and solar radiation data for special uses such as input for computer simulations. Examples include the following:

- 1. Sandia Laboratories is collecting previously recorded solar radiation data into three samples. Copies of these will be available through the Argonne Data Center, Argonne National Laboratories, Lemont, Illinois.
  - a. The first sample consists of readings of direct-normal intensity and global intensity recorded at ten-minute intervals for the year 1962 for Albuquerque, New Mexico.
  - b. The second solar data sample consists of four weeks of data from each of three locations in the country. These four weeks of data samples are representative of the four seasons at each of the locations. The locations are: Omaha, Nebraska; Blue Hill, Massachusetts; and Albuquerque, New Mexico. Each data sample consists of readings of directnormal intensity and global intensity at ten-minute intervals.
  - c. The third solar data sample consists of hourly readings of global radiation at eight locations spread throughout the U. S. for the years 1962 and 1963. This data sample also contains estimates of hourly readings of direct-normal intensity for these same locations and years. The relevant surface weather observations are included on the same computer tape.
- 2. The Solar Energy Laboratory, University of Wisconsin, Madison, Wisconsin, has compiled a data tape with eight years of Madison, Wisconsin, solar radiation data and relevant surface weather data. Also, one year of "representative data" is included for Albuquerque, New Mexico; Miami, Florida; Boulder, Colorado; Charleston, South Carolina; and Blue Hill, Massachusetts.

3. The Aerospace Corporation has compiled data tapes for 32 locations in the contiguous United States using the 1962 and 1963 hourly National Climatic Center data. Where observational data were inadequate, statistical procedures were used to estimate the hourly direct and global insolation. The Blue Hill, Massachusetts, and Albuquerque, New Mexico, data were used to obtain substantially independent measurements of direct and global solar radiation.

#### III. CONCLUSIONS AND RECOMMENDATIONS

The recent increase in the interest of solar energy to aid the nation's energy demands has produced a corresponding interest in the measurement of solar radiation. Many changes are occurring in locations of solar radiation stations, the type of equipment used, and methods of recording and evaluating the data.

Appendix A includes 150 solar radiation measuring stations and Appendix B and the Addendum includes 166 for a total of 316 stations. This is not a complete listing of past and present solar radiation stations. Some stations with a short period of operation or with data of limited use are not included in the listing, and there are some which were not directly contacted.

By collecting, evaluating, and rehabilitating the data from selected stations, the NCC and ERDA will expand and strengthen the historical data base of the United States. Then, by storing these data in a retrievable form, a valuable source of historical information will be provided.

The National Weather Service is establishing a new network of 35 solar radiation stations (Figure 3). To expand our knowledge of this basic energy resource, solar radiation observations from locations other than these 35 stations need to be taken. By upgrading the equipment and developing more strict standards for obtaining and evaluating solar radiation observations, many non-NWS solar radiation stations could have their data processed and added to the national data base.

Considering the climatology of the states, the data from at least 35 additional solar radiation stations could be added to the basic NWS network for solar radiation coverage. This is assuming that areas with similar weather patterns will have similar solar radiation patterns. Of course, there will be variations in detail, and some requirements will demand a micro network.

This report attempts to inform those in the research and engineering fields, who are interested in solar energy, of the past historical records which are available, the locations of the present and future solar radiation stations, and to understand the observational and evaluative procedures of solar radiation measurements. By making the past records and present activity in solar radiation measurements available to the community active in solar energy, the duplication of efforts should be prevented, thereby saving money, manpower, and materials.

7

ai.

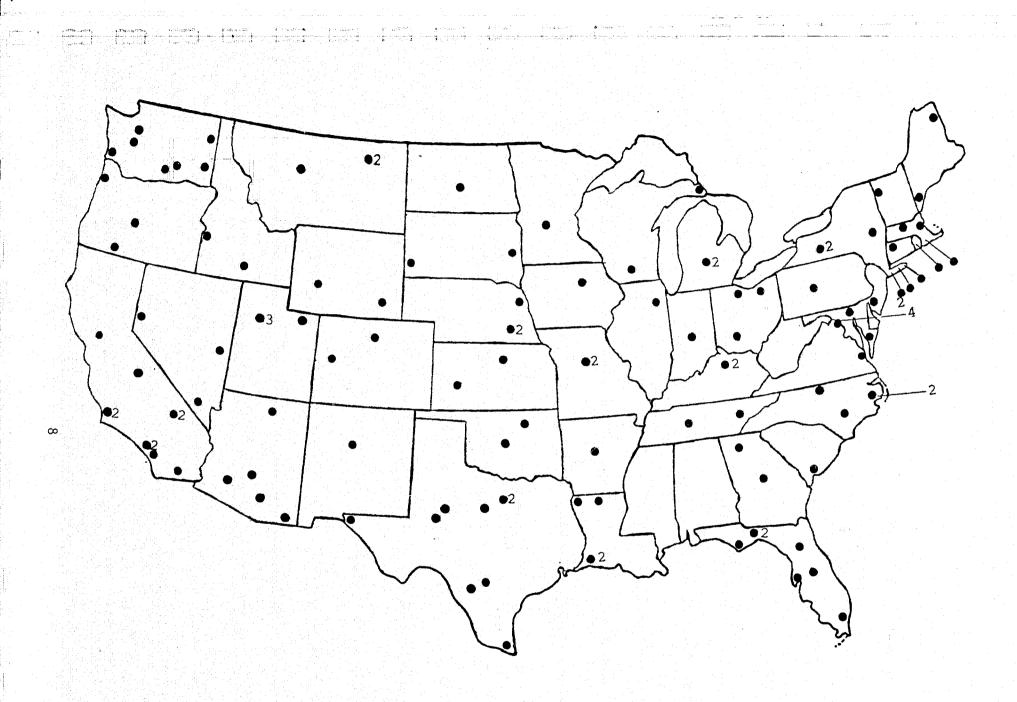


Figure 1. Location of Solar Radiation Stations with Data Archived at the National Climatic Center, Asheville, N. C. Numbers indicate more than one station in area.

n de la calendar de la Calendar de Salar

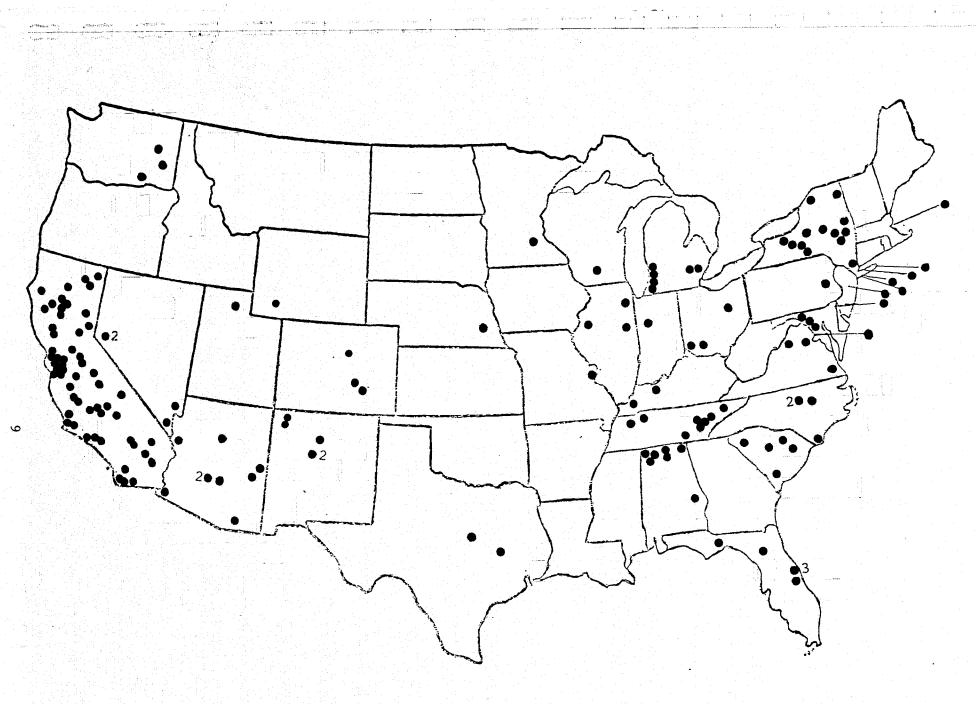
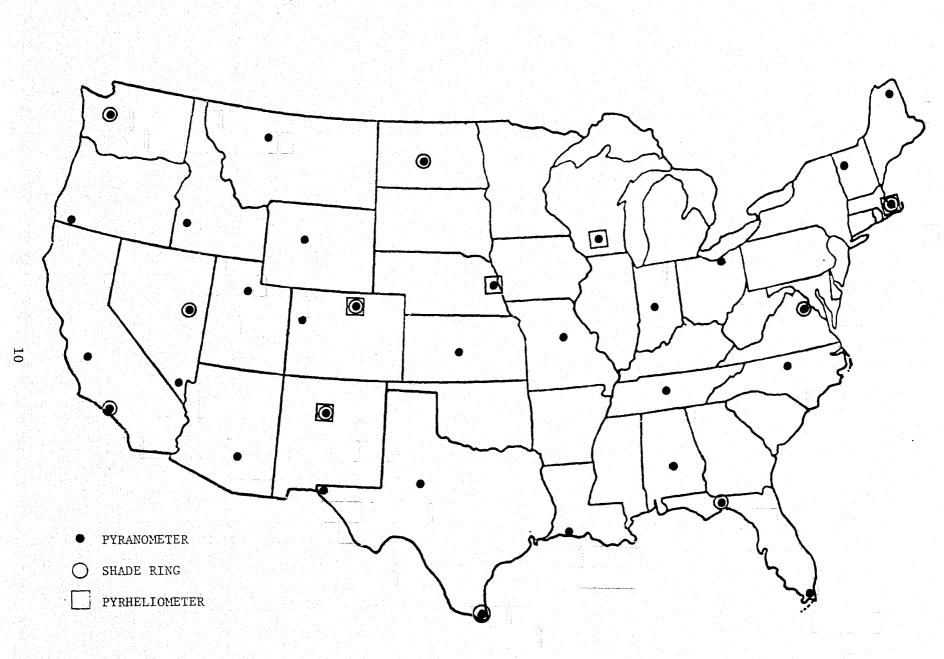


Figure 2. Location of Solar Radiation Stations with Data Not Archived at the National Climatic Center, Asheville, N. C. Numbers indicate more than one station in an area.

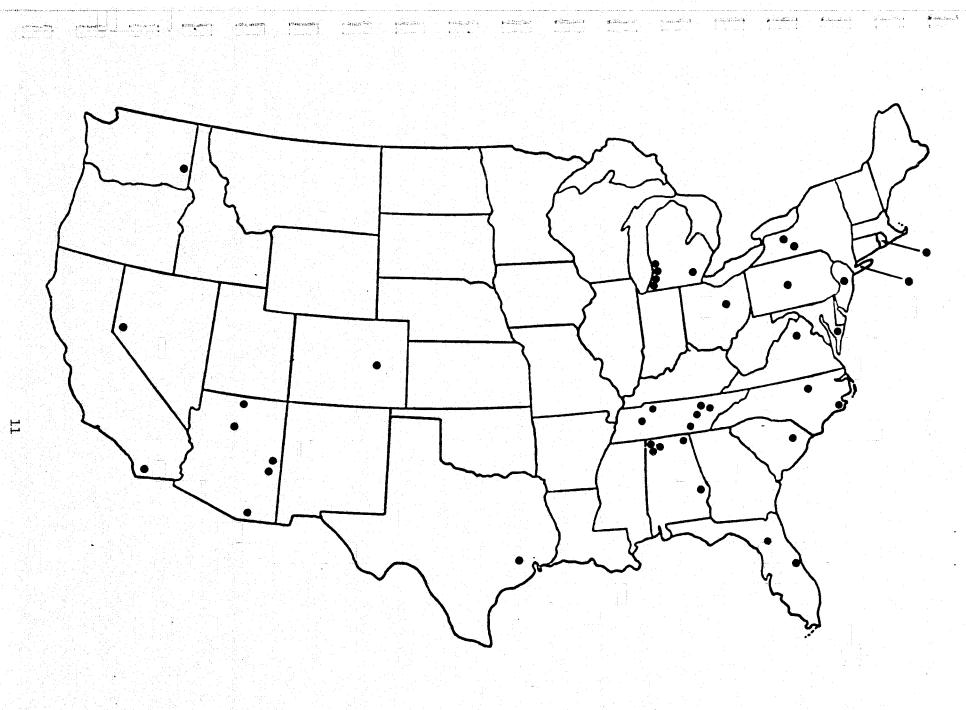
designed and the second



and the second second

a menander

Figure 3. New National Weather Service Solar Radiation Station Network (Station at Fairbanks, Alaska, not indicated)



1

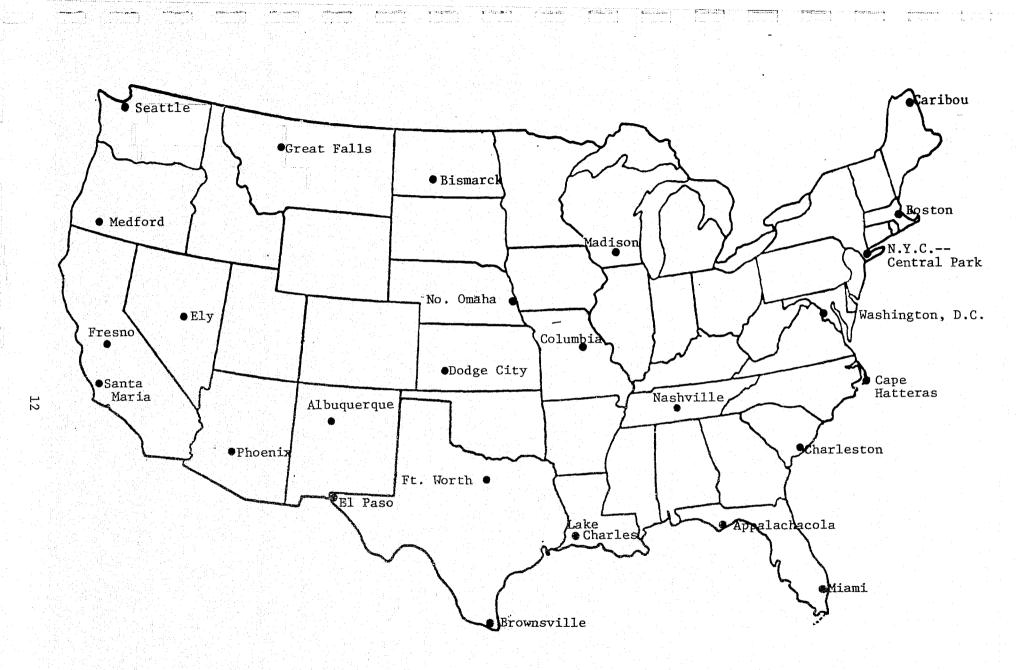
.

Figure 4 Stations with Solar Radiation Observations to Augment the Historical Data at NCC

30 No. 10

ŧ.

医静静性 医结肠 机成化化试验 医口口的变形 医马克氏试验检尿清热 医子子的



5

Figure 5 NWS Stations with Rehabilitated Solar Radiation Data and with an Hourly and Daily Standard Year Established

¶rie be

#### LIST OF SOURCES OF INFORMATION

ON SOLAR RADIATION STATIONS

# ALABAMA

ي. د

. •\*\*\* 13

R Aliana Maria

1.4

di limiter entre 1. . . . . . . . . . . . .

Same and

4 \*

al de la de al contration

a sisteria

Plantanili Lass and the

(terest

Auburn University Agricultural Meteorological Station Environmental Study Service Center Auburn, AL 36830 ATTENTION: Mr. D. R. Davis, Meteorologist-in-Charge

Tennessee Valley Authority River Oaks Building Muscle Shoals, AL 35660 ATTENTION: Dr. T. L. Montgomery, Chief, Air Quality Branch

Commander, U.S. Army Missle Command Redstone Arsenal, AL 35809 ATTENTION: Dr. O. M. Essenwanger, DRSMI-RRA

Lockheed-Huntsville 4800 Bradford Dr. NW Huntsville, AL 35807 ATTENTION: Mr. P. O. McCormick

#### ALASKA

Smithsonian Radiation Lab - See MARYLAND

NOAA-Air Resources Lab - See COLORADO

ARIZONA

Arizona State University The Laboratory of Climatology Tempe, AZ 85281 ATTENTION: Robert W. Durrenberger

Motorola Corp. 4039 E. Raymond Street Phoenix, AZ 85040 ATTENTION: Mr. William Bailey

# ARIZONA cont.

Indiated
 Indiated<

11

second second

1 8

1.

<u>т</u>.н.

х**ь** – •

T

te nego e

Ι.,

1

.

Desert Sunshine Exposure Tests, Inc. P. O. Box 185 Black Canyon Stage Phoenix, AZ 85020

Northern Arizona University, Physics Dept. P. O. Box 6010 Flagstaff, AZ 86001 ATTENTION: Mr. William G. Delinger

Lake Mojave Yuma (Data from California Department of Water Resources, reference 6)

Castle Creek Seven Springs Fort Huachucha G. M. Proving Grounds (Data from Solar Energy Commission of Arizona, reference 12)

Solar Energy Commission State Capitol Phoenix, AZ 85007 ATTENTION: Mr. Robert M. Handy

# CALIFORNIA

University of California Davis, Station at Coon Creek (reference 6)

University of California Extension Service Blythe (reference 6)

Scripps Institute of Oceanography La Jolla (reference 6)

Metropolitan Water District of Southern California Los Angeles (reference 6) CALIFORNIA cont.

1 1

California Department of Water Resources Newville Alturas Old River Arvin Frick Red Bluff Bakersfield Berenda Redding Buttonwillow Ruth Res San Luis Obispo Covelo Soledad Cummings Valley Stockton Finley Thornton Gerber Glenburn Upper Lake Guadalupe Willows Kerman Los Banos Equip. Yard Maze Bridge McArthur (Data from California Department of Water Resources, reference 6) Bay Area Pollution District Fremont Oakland Pittsburg Redwood City Richmond San Jose (Data from California Department of Water Resources, reference 6) Department of Agriculture Brawley Lompoc (Data from California Department of Water Resources, reference 6) U.S. Department of Reclamation Coachella (reference 6) Department of Interior Barrett Reservation Salton Sea Sandy Beach San Vicente Challenge (Data from California Department of Water Resources, reference 6) U.S. Army High Point Jolon Soda Springs Sno Lab (Data from California Department of Water Resources, reference 6) U.S. Navy Point Mugu (reference 6)

# CALIFORNIA cont.

1979 H

Part Section 1

Lunine d

R. Martin Call

No.

Q 3

A constraints

L. Galació

T-MINING - 5

A. Karatana J.

Antonia a

Contracting a

ſ

Contraction of the second s

California State Resources Department of Water Resources Division of Resource Development State Capitol Sacramento, CA 95814 ATTENTION: Mr. James Goodrich

Hopkins Marine Station Pacific Grove, CA 93950 ATTENTION: Mr. Delane Munson

San Diego State University School of Engineering San Diego, CA 92182 ATTENTION: Mr. Charles Morgan

Lawrence Berkeley Laboratory University of California Energy and Environment Division Berkeley, CA 94702 ATTENTION: Mr. Arlon J. Hunt

Lawrence Livermore Laboratory University of California Box 808 L-40 Livermore, CA 94550 ATTENTION: Mr. Richard Neifert

Jet Propulsion Laboratory California Institute of Technology 4800 Oak Grove Drive Pasadena, CA 91130 ATTENTION: Mr. M. S. Reid (mail code 238-737)

#### COLORADO

United States Air Force Academy Department of Civil Engineers United States Air Force Academy, CO 80840 ATTENTION: Col. Wallace E. Fluhr

National Radiation Laboratory/ERL-NOAA Boulder, CO 80302 ATTENTION: Mr. Edwin C. Flowers

# COLORADO cont.

#11.522.27F

1000

nation and

á . [.

1997.

n - Frank

a -

oner F

5

of the second

Kaman Sciences Corp.
P. O. Box 7463
Colorado Springs, CO 80433
ATTENTION: Mr. Doug U. Jardine, Phoenix Project

National Oceanic and Atmospheric Administration (NOAA) Air Resources Lab RF 329 Boulder, CO 80302 ATTENTION: Mr. Bernard G. Mendonca

#### DELAWARE

University of Delaware Institute of Energy Conversion Newark, DE 19711 ATTENTION: Dr. Fredrick A. Costello, Mechanical Engineering Department

#### FLORIDA

IN-OMO-2
NASA-KSC, Data Branch
J. F. Kennedy Space Center, FL 32899
ATTENTION: Mr. W. G. Jelen

University of Florida Experiment Station Quincy, FL

University of Florida Mechanical Engineering Building Room 325 Gainesville, FL 32611 ATTENTION: Dr. Erick A. Farber

Florida Solar Energy Center 300 S. R. 401 Cape Canaveral, FL 32920 ATTENTION: Mr. James D. Roland

# ILLINOIS

Č.

i denta

100

and the second sec

Careto A

Carter of the

Illinois State Water Survey P. O. Box 232 Urbana, IL 61801

Western Illinois University Department of Geography Mocomb, IL 61455 ATTENTION: Dr. Thomas Van Heuklon

Argonne National Laboratories Radiological and Environmental Research Div. Atmospheric Physis Section Building 181 Argonne, IL 60439 ATTENTION: Mr. Marvin L. Wesely

### INDIANA

Purdue University NWS Office for Agriculture Agronomy Department West Lafayette, IN 47904 ATTENTION: Mr. W. L. Stirm

#### KENTUCKY

TVA - See ALABAMA

MARYLAND

Goddard Space Flight Center Greenbelt, MD 20771 ATTENTION: Dr. M. P. Thekaekara (mail code 219) Mr. William Bandeen

University of Maryland College Park, MD 20742 ATTENTION: Dr. H. E. Landsburg

Smithsonian Radiation Biology Laboratory 12441 Parklawn Drive Rockville, MD 20852 (reference 11)

## MASSACHUSETTS

Grover Cleveland School - See PENNSYLVANIA (General Electric)

# MICHIGAN

The University of Michigan College of Engineering Department of Atmosphere and Ocean Science 2455 Haywood Ann Arbor, MI 48105 ATTENTION: Dr. Dennis G. Baker

Smith, Hinchman & Grylls Associates, Inc. 455 W. Fort Street Detroit, MI 48226 ATTENTION: Mr. David C. Miller

#### MINNESOTA

University of Minnesota Agriculture Experiment Station Soil Science Department St. Paul, MN 55108 ATTENTION: Mr. Don G. Baker

#### MISSOURI

Environmental Protection Agency (reference 10)

#### NEBRASKA

Lambda Instruments Corporation 4421 Superior Street P. O. Box 4425 Lincoln, NE 68504

#### NEVADA

University of Nevada Sead Campus Desert Research Institute Reno, NV 89507 ATTENTION: Dr. V. Smiley

University of Nevada Department of Geography Reno, NV 89507 ATTENTION: Dr. John Haughton

Lake Mead (reference 6)

#### NEW JERSEY

Department of Meteorology & Physical Oceanography Cook College, Box 231 Rutgers University New Brunswick, NJ 08903 ATTENTION: Dr. Nathan M. Reiss

NEW MEXICO

Sandia Laboratories Albuquerque, NM 87115 ATTENTION: Mr. Eldon C. Boes, Energy Program Development Division 5711

Solar Energy Group, LASL P. O. Box 1663 Group Q-24 Los Alamos, NM 87545 ATTENTION: Mr. S. W. Moore

Lawrence Berkeley Laboratory - See CALIFORNIA

#### NEW YORK

. .

Cornell University Aurora (reference 7)

Cornell University Canton (reference 7)

State University of New York at Albany Lak. George (reference 7)

#### NEW YORK cont.

LUCIDIC

0.00

 $\mathbf{k}^{\mathrm{T}}$ 

State University of New York at Albany Whiteface Mountain (reference 7)

Department of Environmental Conservation Eisenhower Park Fonda Mamaroneck Schenectady Welfare Island (Data from Solar Energy Atlas for New York State, reference 7)

Brookhaven National Laboratory Meteorology Group, Division of Atmospheric Sciences Upton, NY 11973 ATTENTION: Dr. Constance Nagle

State University of New York at Albany Atmospheric Sciences Research Center 1400 Washington Avenue Albany, NY

Cornell University Department of Agronomy Ithaca, NY (reference 7)

Grumman Aerospace Coporation Energy Programs, Plant 25 Bethpage, NY 11714 ATTENTION: Mr. K. Speiser

E. S. Department SUC Brockport Brockport, NY (reference 7)

Department of Veg. Crops Geneva Research Farm Geneva, NY (reference 7)

New York Ocean Science Laboratory Drawer EE Montauk, NY 11954 ATTENTION: Dr. Rudolph Hollman

SUNY College of Environmental Science and Forestry Department of Silviculture Syracuse, NY 13210 ATTENTION: Mr. Richard A. Schwab

#### NORTH CAROLINA

National Climatic Center Asheville, NC 28801 ATTENTION: Dr. Nathan Gutman

Carolina Power & Light Company P. O. Box 1551 Raleigh, NC 27602 ATTENTION: Mr. D. G. Wilder

Environmental Sciences Research Laboratory, EPA Research Triangle Park, NC 27711 ATTENTION: Mr. Charles R. Hosler

NC/STRC P. O. Box 12235 Research Triangle Park, NC 27709 ATTENTION: Mr. Leon Neal

#### OHIO

.

NOAA - See COLORADO

USDA-ARS-NCR P. O. Box 478 Coshocton, OH 43812 ATTENTION: Mr. J. L. McGuinness

#### PENNSYLVANIA

General Electric Company P. O. Box 8661 Philadelphia, PA 19101 ATTENTION: Mr. John E. Notestein

Lehigh University Department of Mechanical Engineering & Mechanics Bethlehem, PA 18015 ATTENTION: Mr. R. Sarubbi Mr. D. Leenov

#### SOUTH CAROLINA

Clemson University South Carolina Agricultural Experiment Station Clemson, SC 29631

# SOUTH CAROLINA cont.

Carolina Power & Light Company - See NORTH CAROLINA

ERDA Savannah River Operation Office Environmental Activities Branch P. O. Box A Aiken, SC 29801 ATTENTION: Mr. S. R. Wright Dr. Jerry Nelsen

#### TENNESSEE

ASG Industries, Inc. P. O. Box 929 Kingsport, TN 37662 ATTENTION: Mr. George H. Gose

NOAA Atmospheric Turbulence & Diffusion Laboratory P. O. Box E Oak Ridge, TN 37830 ATTENTION: Mr. Detlef R. Matt

TVA - See ALABAMA

# TEXAS

100000114

-----

Contractions of

Ser Lines

All a subscription

÷.,

Environmental Studies Service Center Room 161, Bizzel Hall, TAMU College Station, TX 77843 ATTENTION: Mr. Ray L. Jensen or Professor John Griffiths

Lawrence Berkeley Laboratory - See CALIFORNIA

#### UTAH

Utah State University Logan, UT 84322 ATTENTION: Mr. Inge Dirmhirn

#### VIRGINIA

NASA/Langley Research Center Mail Stop 261 Hampton, VA 23665 ATTENTION: Mr. I. L. Hamlet

# VIRGINIA cont.

171 23

100

-

41. 20

mt 27

ui u

 $\dot{\mathbf{u}}$   $\dot{\mathbf{u}}$ 

د فل

1

Tainer and a

11

Ι.

1 ;

Wallops Flight Center Wallops Island, VA 23337 ATTENTION: Mr. J. Holland Scott or Robert L. Krieger

Intertechnology Corporation 100 Main Street Warrenton, VA 22186

### WASHINGTON

Washington State University Department of Agronomy Pullman, WA 99163 ATTENTION: Professor Gaylon S. Campbell

Battelle Pacific Northwest Laboratories P. O. Box 999 Richland, WA 99352 ATTENTION: Mr. W. A. Stone

#### WISCONSIN

University of Wisconsin Solar Energy Laboratory Engineering Research Building 1500 Johnson Drive Madison, WI ATTENTION: Dr. Jack Duffy

#### WASHINGTON, D. C.

Smithsonian Radiation Laboratory (reference 11) See MARYLAND

#### ANTARTICA HAWAII SAMOA

NOAA - Air Resources Lab - See COLORADO

#### REFERENCES

T

100

en ts

10.47

\*\*\*

₿ŭ ŝta antesta ŝta antesta ŝta

1000

5

1.02

4.

5 L

100

- Turner, Charles, Editor, "Solar Energy Data Workshop" for NSF, by NOAA, Silver Springs, Md. November, 1973.
- Reference Manual, Solar Radiation Summary of Day, Card Deck 480, NOAA, NCC, Asheville, N.C. Revised 1967 and 1969.
- "A Floridian's Guide to Solar Energy", Published March, 1976. State Energy Office, University of Florida and Florida Solar Energy Center.
- Houghton, Sakamoto, and Gifford, "Nevada's Weather and Climate", Special Publication 2, 1975, Nevada Bureau of Mines and Geology, Mackay School of Mines, University of Nevada, Reno.
- Baker, Donald G., "Climate of Minnesota, Part IV, Solar Radiation at St. Paul". Technical Bulletin 280-1971, Agriculture Experiment Station, University of Minnesota.
- Goodridge, James D., "Solar Radiation Measurements in California", State of California Department of Water Resources, Sacramento, California 95802. January 1974.
- 7. Healey, James, Richard T. Nelson, and Ronald Stewart, "Solar Energy Atlas for New York State", Atmospheric Sciences Research Center, State University of New York at Albany, March, 1975.
- Anon. "Auburn University 1974 Micrometeorological Data", NOAA, NWS, Environmental Study Service Center, Auburn University, Auburn, Ala. Agricultural Weather Series No. 12, October 1975. (Similar reports for prior years).
- 9. Kish, Alex J. "Clemson University and South Carolina Agricultural Experiment Stations 1974 Climatological Data", NOAA in conjunction with Clemson University, Clemson, S.C., Agricultural Weather Research Series no. 44, January 1975. (Similar reports for prior years, some out of print).
- Hosler, Charles R., "The Meteorology Program of the Environmental Protection Agency", Bulletin of the American Meteorological Society, Vol. 56, No. 12, December, 1975.

11. Klein, W. H. and Goldburg, B., "Solar Radiation Measurements/1968-1973", Smithsonian Radiation Biology Laboratories/Rockville, MD.

(重力)

1

alunutura Alunutura

1 manual s

- 12. Durrenberger, Robert W. & Robert M. Handy, "Solar Radiation and Sunshine Data for the Southwestern United States, 1966-1974". Solar Energy Research Commission, State Capitol, Phoenix, Arizona and the State Climatologist for Arizona, Arizona State University, Tempe, Arizona, February, 1976.
- 13. Baker, Donald G. and John C. Klink, "Solar Radiation Reception Probabilities, and Areal Distribution in the North-Central Region". North Central Regional Research Publication 225. Technical Bulletin 300, 1975. Agriculture Experiment Station, University of Minnesota.
- 14. "Annual Report of the Solar Heating Experiment on the Grover Cleveland School, Boston, Massachusetts", conducted for ERDA, Contract No. E(11-1)-2626, 15 July 1975.
- 15. Carter, E. A., S. A. Greenbaum, A. M. Patel, "Listing of Solar Radiation Measuring Equipment and Glossary". ERDA/NASA/31293/76/3. Prepared by the University of Alabama in Huntsville for ERDA, July, 1976.

# APPENDIX A SOLAR RADIATION OBSERVING STATIONS WITH DATA ARCHIVED AT THE NATIONAL CLIMATIC CENTER, ASHEVILLE, NORTH CAROLINA

#### Explanation:

......

10

- Stations with data ending as of July 1976 probably are continuing to operate, but because changes are occurring in the National Weather Service solar radiation data program, data after 1975 should be verified by contacting the National Climatic Center, Asheville, N. C.
- When two stations are listed in the same location, the hourly magnetic tape deck 280 may contain data from both stations.
- "TO DATE" is valid as of July 1976.
- "X" prefix in the Station Number indicates a cooperative station.

			1. A.														
1	1 L L L		1	ຈັນກະນະນີ້.	E likesin i k	for a set of the	£	1. 1. 1. 1. 1. 1.	5. S. S. S. M.	2	and the second			FREE STREET			- 1
	Sec. 1997 - 1				1. S.								Second constant of the	- 뢴프 이상 프로그램 유민이 많은 -	I	10 July 1	1 t .
- <b>K</b> ana ang P	3	an a	ب با والمصادر المقالية الم	بالبيب وتعتبت فتنوشق أستجسا الالاب								G					

ORIGINAL PAGE IS OF POOR QUALITY

A-2

STATE	STATE			TABULATED		MAG	NETIC TAPE	
STATION NUMBER	STATION LOCATION	TYPE CHART	HOURLY DATA BEGIN END	DAILY DATA BEGIN END	REMARKS	TAPE DECK 280 HOURLY DATA BEGIN END	TAPE DECK 480 DAILY DATA BEGIN END	NOTE
ALASKA								
25308	ANNETTE ISLAND	CIR.		7/49 7/75			7/52 7/75	
27502	BARROW	ROLL	4/51 9/74			1/57 3/57	7/52 10/74	(в)
26625	BETHEL	ROLL	1/50 11/75		ROLL BEGAN 10/49	1/57 3/57	7/52 10/75	(B)
26411	FAIRBANKS	ROLL	8/31 7/76		ROLL BEGAN 1/42	1/57 3/57	7/52 TO DATE	(B)
X5733	MATANUSKA	ROLL	11/55 7/76		ROLL BEGAN 4/54	1/57 3/57	12/54 TO DATE	(C)
X6870	PALMER •			3/67 7/76	TOTAL NET EXCHANGE 6/72 - 12/75		1/67 TO DATE	
ARIZONA								
X3120	FORT HUACHUCA						6/56 8/56	
X5471	MESA			8/73 7/76			8/73 TO DATE	
X6180	PAGE	ROLL	6/59 6/70	6/59 7/76	ROLL BEGAN 1/59		1/59 TO DATE	(A)
23183	PHOENIX	ROLL	6/49 7/52	4/73 7/76	ROLL 6/49 - 7/76	7/52 6/67	7/52 TO DATE	(D)
X8815	TUCSON		3/59 7/76		NIP 4/61 - 12/75 7 OBSERVATIONS ON CLEAR DAYS	1/57 4/57	8/55 TO DATE	( B)
ARKANSAS								
13963	LITTLE ROCK	CIR.	7/49 3/52 4/73 7/76		CIR. 7/49 - 6/76 (FEW BREAKS)		ll/52 to date	

NOTE: (A) HOURLY DATA TABULATED BUT NOT ON MAG TAPE.

(B) ADDITIONAL HOURLY DATA ON PUNCH CARDS BUT NOT ON MAG TAPE.

(C) CHARTS ARE IN THE NCC BUT HOURLY DATA UNWORKED.

(D) HOURLY DATA DISCONTINUED IN 1967. CHARTS CAN BE WORKED.

A STATUTE

STATE					TABUI	LATED			MAG	NETIC TA	PE	
STATION NUMBER	STATION LOCATION	TYPE CHART	HOURLY BEGIN	Y DATA END	DAIL BEGIN	<u>( DATA</u> END	REMARKS		DECK 280 LY DATA END		DECK 480 Y DATA END	N
CALIFORNIA						ener en El secon			······································		· · · · · · · · · · · · · · · · · · ·	Γ
X1732	CHINA LAKE		10/50	10/75						10/71	TO DATE	ł
X4279	CHINA LAKE							1/57	2/57	7/52	9/71	
X2294	DAVIS				9/42	7/76				7/52	TO DATE	
X2718	EL CENTRO	an an Arrena. An t-shear			2/63	7/76				2/63	TO DATE	
91393	FRESNO	ROLL	10/28	7/52	4/73	7/76	ROLL BEGAN 1/42	7/52	8/67	7/52	TO DATE	
23174	LOS ANGELES AP	ROLL/CIR.			12/51 4/73	12/52 12/73	CIR. 1/51 - 12/61; ROLL 12/61 - 6/68; CIR. 6/68 - 6/76	1/62	6/67	12/51	TO DATE	
93134	LOS ANGELES CO	ROLL/CIR.			4/49	6/74	CIR. 12/49 - 6/68 ROLL 6/68 - 7/74			7/52	6/74	
x7473	RIVERSIDE		6/33 1/59	4/55 3/76				1/57	4/57	7/52	TO DATE	
23236	SANTA MARIA	ROLL	1/49	7/52	4/73	1/75	ROLL 1/49 - 1/75			7/52	10/54	
23273	SANTA MARIA							7/52	3/69	11/55	10/75	
COLORADO												
23066	GRAND JUNCTION	CIR.			5/49 4/73	7/52 7/76	CIR. 4/49 - 6/76			7/52	TO DATE	
X3492	GRAND LAKE	ROLL	2/48 4/55	12/52 11/55	5/55	9/55	ROLL 1/53 - 9/53	1/57	4/57	7/52	12/58	
CONNECTICUT												
14740	WINDSOR LOCKS									11/59	1/62	
DISTRICT OF	COLUMBIA											
X9285	WASHINGTON	ROLL	7/09	8/53			ROLL 1/42 - 8/53			7/52	7/53	
93722	WASHINGTON	ROLL					ROLL 8/53 - 11/60			8/53	11/60	

NOTE: (D) HOURLY DATA DISCONTINUED IN 1967. CHARTS CAN BE WORKED.

ų.

أتصأه

141213

÷.

¥....

k .....

¥[.....

 $k \in \mathbb{N}$ 

¥

HOURLY DATA UNWORKED AND CHARTS ARE CONSIDERED UNRELIABLE. (E)

ORIGINAL PAGE IS OF POOR QUALITY

胞

STATE					TABUL	ATED			MAG	NETIC TA	PE	
STATION NUMBER	STATION LOCATION	TYPE CHART	HOURLY BEGIN	DATA END	DAILY BEGIN	DATA END	REMARKS		DECK 280 LY DATA END		DECK 480 LY DATA END	NOTE
DISTRICT O	F COLUMBIA (CONT	D)										
93725	WASHINGTON	ROLL/CIR.	10/50	9/52			ROLL 8/50 - 9/52 CIR. 9/52 - 8/58			7/52	2/53	
93734	WASHINGTON - STERLING, VA.	ROLL	4/73	7/76			ROLL 11/60 - 7/76	7/52	TO DATE	12/60	TO DATE	
FLORIDA												
12832	APALACHICOLA	ROLL	1/49 4/73	7/52 11/75	na Shina Shina Shina Shina		ROLL 5/49 - 11/75	7/52	11/75	7/52	11/75	
X3311	GAIŅESVILLE		10/29	12/33	4/46 1/55	7/51 12/73				.3/57	12/73	
12883	LAKELAND	CIR.			4/73	11/74	CIR. 10/63 - 11/74			10/63	11/74	
12839	MIAMI	ROLL	2/49 4/73	7/52 7/76	7/30	11/40	ROLL 2/49 - 7/76	7/52	TO DATE	7/52	TO DATE	
X8753	TALLAHASSEE		*2/63	12/66			*SCATTERED REPORTS FROM 4/56 - 7/59			3/54	11/56	
93805	TALLAHASSEE	ROLL	*10/68	7/76		аналан 1997 - Сайн 1997 - Сайн ()	*MISSING DATA: 9/71 - 5/72 9/73 - 11/73	11/74	TO DATE	1/69	TO DATE	(B)
12842	TAMPA	CIR.			4/49 4/73	7/52 5/74	CIR. 4/49 - 5/74			7/52	5/74	
GEORGIA										<u> </u>		
13874	ATLANTA	CIR.			3/49 4/73	7/52 10/74	CIR. 4/49 - 9/74			7/52	10/74	
X3941	GRIFFIN				4/50	2/66				7/52	2/66	
HAWAII											· · · · · · · · · · · · · · · · · · ·	
21504	HILO		4/56 3/61	5/56 7/62						3/61	7/62	
X6198	MAUNA LOA		12/57	11/75						₹	TO DATE	(A)

Salatan (

j¥ra Lana), ar, in ar, a

13

4. 41

R 30.14

NOTE: HOURLY DATA TABULATED BUT NOT ON MAG TAPE. (A)

> (B) ADDITIONAL HOURLY DATA ON PUNCH CARDS BUT NOT ON MAG TAPE.

ORIGINAL PAGE IS

÷.

\$0°0,00,3

ŧ.

residentia

Radio

A PRESS A

S. S. Contest in the

Alternation and a second second

1 (20) (20) **1** 

🐐 instance of

r Aans, g

\_mailings

Charge 1 +

i and i

E-Allerande

P Marine .

÷.,...

A-4 (1997) - 1997 - 199

STATE	TATE				TABUI	LATED		MAG	NETIC TA	PE	
STATION NUMBER	STATION LOCATION	TYPE CHART	HOURLY BEGIN	DATA END	DAIL BEGIN	<u>Z DATA</u> END	REMARKS	TAPE DECK 280 HOURLY DATA BEGIN END		DECK 480 <u>Y DATA</u> END	NOT
IDAHO											
24131	BOISE	CIR.			8/49 4/73	7/52 7/76	CIR. 8/49 - 7/76		7/52	TO DATE	
X9294	TWIN FALLS	ROLL	1/30	9/50			ROLL 1/42 - 9/50		7/52	8/52	
ILLINOIS											
X5023	ARGONNE NAT. LAB.	ROLL	9/23	4/76			ROLL 1/42 - 12/42		1/57	TO DATE	
INDIANA											
93819	INDIANAPOLIS	CIR.			11/49 4/73	12/52 11/74	CIR. 11/49 - 11/74		7/52	3/75	
IOWA											
X0201	AMES	ROLL	7/59	8/72					7/59	8/72	(
KANSAS											
13985	DODGE CITY	ROLL	6/49	6/52	n Seata an Ata		ROLL 6/49 - 7/76	7/52 TO DATE	7/52	TO DATE	
X4972	MANHATTAN		4/73 3/57	7/76 7/76					4/57	TO DATE	
KENTUCKY											
X4741	LEXINGTON		6/67	6/76			BROKEN PERIOD OF RECORD		3/68	TO DATE	
93820	LEXINGTON				10/50 1/57	12/54 7/62			7/57	12/61	
LOUISIANA											
13941	LAKE CHARLES	ROLL	4/49 4/73	6/52 7/76			RDLL 4/49 - 7/76		7/52	10/61	
03937	LAKE CHARLES							7/52 TO DATE	11/61	TO DATE	
X8067	RUSTON		4/63	7/76					5/65	TO DATE	
X8445	SHREVEPORT		4/57	4/65					4/57	4/64	1

A 4 5

یو <u>ا د</u> د د ۲۰۰۰ ۲۰۰۰ ۲۰۰۰

ł

. . 1

NOTE: (A) HOURLY DATA TABULATED BUT NOT ON MAG TAPE.

A-5

P<sup>it</sup>

s Russia Constant

STATE					TABU:	LATED			MAG	NETIC TA	PE	
STATION NUMBER	STATION LOCATION	TYPE CHART	HOURL BEGIN	Y DATA END	DAIL) BEGIN	Y DATA END	REMARKS		DECK 280 LY DATA END		DECK 480 Y DATA END	NOTE
MAINE									- <u>,</u>			
14607	CARIBOU	ROLL	4/49 4/73	7/52 7/76			ROLL 4/49 - 7/76	7/52	TO DATE	7/52	TO DATE	
14764	PORTLAND	CIR.	3/49 4/73	7/52 4/75			CIR. 3/49 - 4/75			7/52	4/75	
MARYLAND												1
X8010	SALISBURY				7/73	2/76				7/73	TO DATE	
X9070	UPPER MARBORO		2/63	1/73			BROKEN PERIOD OF RECORD			8/69	1/73	
MASSACHUSE	<u>TTS</u>					· ·						
14753	BLUE HILL	ROLL	1/33 1/59	9/52 7/76				7/52	TO DATE	7/52	TO DATE	
94701	BOSTON	ROLL	1/47	11/68			ROLL 1/53 - 11/68	7/52	11/68	7/52	11/68	
x2456	EAST WAREHAM		6/42	12/56						7/52	12/56	
MICHIGAN				••				<u> </u>				
X2393	EAST LANSING		12/42	5/60						1/53	5/60	
x2395	EAST LANSING		6/60	6/71						6/60	6/71	
14847	SAULT STE. MARIE	ROLL/CIR.	6/50	7/52	4/73	5/75	ROLL 7/50 - 8/58 CIR. 8/58 - 5/75	7/52	8/58	7/52	6/75	-
MINNESOTA				• •••••				<u> </u>				
14926	SAINT CLOUD	CIR.			8/49 4/73	8/58 4/75	CIR. 5/49 4/75			7/54	4/75	an a
MISSOURI												
13983	COLUMBIA	ROLL	2/44 7/73	12/53 7/76			ROLL 1/50 - 7/76			7/52	12/70	
03945	COLUMBIA							7/52	TO DATE	1/71	TO DATE	

 $\int_{\mathbb{T}^{n}} \frac{d g^{2}}{d t} \frac{d g}{d t} \frac{1}{t} d t \frac{1}{t} \frac{1}{t} \frac{d g}{d t} \frac{1}{t} \frac{1$ 

- 22

4. - 7. - 1. - 4. - 7. - 1. ¥

5.

ţ

94.12 4 #

4

 $\frac{4}{2}, \frac{1}{2}, \frac{1}{2}$ 

1 C 20 1

8 (1<sub>44</sub> ≈ 1 ∦ - - - •

ORIGINAL PAGE IS OF POOR QUALITY

. С

Without Sta

. .....

1 million

4 114 12518 1 4 12 - 12518

ي المسيري (1, 1). ♦, 11, 12, 13, 14 i 4 ordaniana Tananganana

 $C = \{0, \dots, p\}$ 

R.

i ∰`Cated I a

**A-6** 

MAGNETIC TAPE TABULATED STATE TYPE CHART TAPE DECK 280 TAPE DECK 480 STATION HOURLY DATA STATION HOURLY DATA DAILY DATA REMARKS DAILY DATA NUMBER LOCATION BEGIN END BEGIN END BEGIN END BEGIN END NOTE MONTANA 7/52 10/55 24034 GLASGOW CIR. 1/50 12/52 CIR. 1/50 - 12/74 STATION NUMBER CHANGED 10/55 TO 94008 12/74 12/74 94008 GLASGOW CIR. 4/73 11/55 8/67 5/75 (D) 7/52 7/52 24143 GREAT FALLS ROLL 4/49 8/67 1/52 12/56 ROLL 4/49 - 4/75 1/68 5/75 NEBRASKA ROLL 1/42 - 12/59 11/57 12/59 14971 LINCOLN ROLL 7/15 12/59 14939 8/52 12/59 8/52 8/55 LINCOLN 94918 NORTH OMAHA ROLL 8/56 7/76 6/57 TO DATE 6/57 TO DATE NEVADA 12/51 23154 ELY ROLL 6/49 7/76 7/67 12/51 TO DATE (D) 23169 LAS VEGAS CIR. 3/49 7/76 7/52 TO DATE 23185 4/73 7/76 12/65 TO DATE RENO NEW JERSEY X7941 SEABROOK 1/50 12/53 5/49 12/59 7/52 9/57 8/56 9/57 NEW MEXICO 1/42 7/76 23050 ALBUQUERQUE ROLL 10/39 ROLL 8/49 - 7/76 7/52 TO DATE 7/52 TO DATE NIP 4/61 - 12/75 8/49 NEW YORK 7/76 X3177 GENEVA 1/64 1/69 TO DATE X4177 10/34 1/51 2/51 6/76 7/52 TO DATE ITHACA

19.00

NOTE: (D) HOURLY DATA DISCONTINUED IN 1967. CHARTS CAN BE WORKED.

ORIGINAL PAGE IS OF POUR QUALITY

.

A-7

| STATE             |                     |               |                |               | TABU          | LATED          |   |      | MAC                        | GNETIC TA | PE                        |          |
|-------------------|---------------------|---------------|----------------|---------------|---------------|----------------|---|------|----------------------------|-----------|---------------------------|----------|
| STATION<br>NUMBER | STATION<br>LOCATION | TYPE<br>CHART | HOURL<br>BEGIN | Y DATA<br>END | DAIL<br>BEGIN | Y DATA<br>END  | REMARKS   |      | DECK 280<br>LY DATA<br>END |           | DECK 480<br>Y DATA<br>END | NOT      |
| NEW YORK (C       | CONTD)              |               |                |               |               |                |   |      |                            | [         | · · ·                     |          |
| 94706             | NEW YORK, CP        |               |                |               |               |                |   |      |                            | 7/52      | 12/70                     |          |
| 94728             | NEW YORK, CP        | ROLL          | 4/24           | 7/52          |               |                | ROLL 1/42 - 5/75  | 7/52 | 5/75                       | 1/71      | 5/75                      | 1        |
| X7493             | SAYVILLE            |               | 10/49          | 12/63         |               |                |   |      |                            | 7/52      | 11/63                     |          |
| X7518             | SCHENECTADY         |               |                |               | 2/51          | 6/59           |   |      |                            | 7/52      | 5/59                      | 1        |
| 04729             | UPTON               |               | 6/49           | 7/57          |               |                |   | 7/52 | 10/52                      | 7/52      | 6/57                      |          |
| NORTH CAROL       | INA                 |               |                |               |               |                |   |      |                            |           |                           |          |
| 13745             | CAPE HATTERAS       | ROLL          | 1/49           | 7/52          |               |                | ROLL AVAILABLE  |      |                            | 7/52      | 2/57                      |          |
|                   |                     |               |                |               |               |                | 1/49 - 7/76;<br>STATION NUMBER<br>CHANGE 3/57<br>TO 93729 |      |                            |           |                           |          |
| 93729             | CAPE HATTERAS       | ROLL          | 7/73           | 7/76          |               |                |   | 7/52 | TO DATE                    | 3/57      | TO DATE                   |          |
| 13723             | GREENSBORO          | CIR.          |                |               | 1/51<br>4/73  | 12/53<br>12/75 | CIR. 7/49 - 12/75   |      |                            | 7/52      | 12/75                     |          |
| X7079             | RALEIGH             |               | 4/50           | 6/51          | 1/57          | 5/59           |   |      |                            | 1/57      | 5/59                      |          |
| NORTH DAKOT       | <u>'A</u>           |               |                |               |               |                |   |      |                            |           |                           |          |
| 24011             | BISMARCK            | ROLL          | 6/50           | 7/52          | 4/73          | 7/76           | ROLL 6/50 - 7/76  | 7/52 | TO DATE                    | 7/52      | TO DATE                   |          |
| OHIO              |                     |               |                |               |               |                |   |      |                            |           |                           |          |
| 14820             | CLEVELAND           | ROLL/CIR.     | 1/50           | 7/52          | 9/50          | 7/53           | ROLL 6/49 - 7/53<br>CIR. 3/55 - 3/75                      | 7/52 | 7/53                       | 7/52      | 3/75                      |          |
| X1788             | COLUMBUS            |               | 1/51           | 7/58          |               |                |   |      |                            | 7/52      | 9/57                      | 1 1      |
| X6882             | PUT-IN-BAY          |               | 4/42           | 11/52         |               |                |   |      |                            | 7/52      | 8/53                      |          |
| OKLAHOMA          |                     |               |                |               |               |                | lenter en             |      |                            | :         |                           | <b> </b> |
| 13967             | OKLAHOMA CITY       | CIR.          |                |               | 5/49<br>4/73  | 12/52<br>2/75  | CIR. 5/49 - 2/75  |      |                            | 7/52      | 2/75                      | 1.1      |
| X8501             | STILLWATER          |               | 4/50           | 12/53         | -715          | 6/15           |   |      |                            | .7/52     | 12/67                     | 1        |

و ۲۸۰ میشو . از به ۲۹۰میر، ۲۹

 $\frac{d^2}{dt} = \frac{1}{dt} \frac{dt}{dt} + \frac{1}{dt} + \frac{1$ 

Sector Sea

A Star Sec.

se≣ later ≠ latera

F

14-01-01-18

• · ....

to a second second

KLITVILU JUUL JU ST TISTICU JUUL JU ST TISTICU JUUL JUU

2

Real Property in the second

و- میلو ۱۹۵۲م. ایک دوروس ا

and the second sec

**A-8** 

|                    | STATE   |                      | 1                 |                      | TABU                  | LATED                         |                                       |               | MAG                           | NETIC TA               | PE                        |      |
|--------------------|---|----------------------|-------------------|----------------------|-----------------------|-------------------------------|---------------------------------------|---------------|-------------------------------|------------------------|---------------------------|------|
|                    | STATION STATION<br>NUMBER LOCATION                            | TYPE<br>CHART        | HOURLY E<br>BEGIN | DATA<br>END          | DAIL<br>BEGIN         | Y DATA<br>END                 | REMARKS                               |               | DECK 280<br>RLY DATA<br>I END |                        | DECK 480<br>Y DATA<br>END | NOTE |
| ALL NOT OF ALL NOT | OREGON<br>94224 ASTORIA<br>X1860 CORVALLIS<br>24225 MEDFORD   | CIR.<br>ROLL         | 4/49              | 6/52                 | 3/73<br>5/59<br>4/73  | 7/7 <i>F</i><br>7/64<br>11/74 | CIR. 1/53 - 6/76<br>ROLL 4/49 - 11/74 | 12/51         | 8/67                          | 1/53<br>7/57<br>12/51  | TO DATE<br>7/64<br>12/74  | (D)  |
|                    | PACIFIC<br>60703 CANTON IS.                                   | ROLL                 |                   | 9/67                 |                       |                               | ⊂BRÓKEN PERIOD<br>OF RECORD           | 1/57          | 3/57                          | 7/52                   | 12/67                     |      |
|                    | 21603 JOHNSTON IS.<br>40604 KWAJALEIN IS.<br>40710 MAJURO IS. | ROLL<br>ROLL<br>ROLL | 2/74<br>12/74     | 7/76<br>3/75<br>7/76 |                       |                               |                                       | 10/74<br>2/74 | TO DATE<br>3/75               | 10/74<br>2/74<br>11/74 | 3/75<br>TO DATE           |      |
| <b>A-9</b>         | 41606 WAKE IS.<br><u>PENNSYLVANIA</u><br>X8454 STATE COLLEGE  | ROLL                 |                   | 7/76                 |                       |                               | BROKEN PERIOD<br>OF RECORD            | 11/74         | TO DATE                       |                        | TO DATE                   | (B)  |
|                    | <u>RHODE ISLAND</u><br>X5230 NEWPORT-EPPLEY                   |                      | *6/73             | 4/76.                | 6/37                  | 6/76                          | *PERIOD BROKEN                        |               |                               | 7/52                   | TO DATE                   |      |
|                    | SOUTH CAROLINA<br>13880 CHARLESTON                            | ROLL                 |                   | 7/52<br>7/76         |                       |                               | ROLL 8/49 - 7/76                      | 7/52          | TO DATE                       | 7/52                   | TO DATE                   |      |
|                    | <u>SOUTH DAKOTA</u><br>X1076 BROOKINGS<br>24090 RAPID CITY    | CIR.                 |                   |                      | 12/69<br>5/49<br>4/73 | 3/76<br>12/52<br>3/75         | CIR. 5/49 - 3/75                      |               |                               | 1/70<br>7/52           | TO DATE<br>3/75           |      |

NOTE: (B) ADDITIONAL HOURLY DATA ON PUNCH CARDS BUT NOT ON MAG TAPE.

(D) HOURLY DATA DISCONTINUED IN 1967. CHARTS CAN BE WORKED.

÷.,

r insignity

Anderson

1.4.22234

• 1:0 • · · ·

+ Linguist

Acres 4400 1

10-22:22.1

M. Sugara

المتابع شرية

S and the second

1942.954

100

\$ 19 Banks 8

1. Sec. 3

600 (j) (**)** 

| STATE             |                     |               |                 |               | TABUI                     | LATED                                    |   | MAG                                       | NETIC TAPE                               |  |
|-------------------|---------------------|---------------|-----------------|---------------|---------------------------|--|---|---|--|--|
| STATION<br>NUMBER | STATION<br>LOCATION | TYPE<br>CHART | HOURLY<br>BEGIN | Y DATA<br>END | DAIL)<br>BEGIN            | Y DATA<br>END                            | REMARKS   | TAPE DECK 280<br>HOURLY DATA<br>BEGIN END | TAPE DECK 480<br>DAILY DATA<br>BEGIN END | NOTE                                     |
| TENNESSEE         |                     |               |                 |               |                           |  |   |   |  |  |
| 13897             | NASHVILLE           | ROLL          | 1/42<br>4/73    | 7/52<br>7/76  |                           |  | ROLL 1/42 - 7/76                                    | 7/52 TO DATE                              | 7/52 TO DATE                             |  |
| 03841             | OAK RIDGE           |               | 1/49            | 7/76          |                           |  |   | 7/52 8/52                                 | 7/52 TO DATE                             | (A)                                      |
| TEXAS             |                     |               |                 |               |                           |  |   |   |  |  |
| 23041             | BIG SPRING          | CIR.          |                 |               | 5/49                      | 6/52                                     | CIR. 6/49 - 11/53                                   |   | 4/53 11/53                               |  |
| 12919             | BROWNSVILLE         | ROLL          | 1/49<br>4/73    | 7/52<br>7/76  |                           |  | ROLL 1/49 - 7/76                                    | 7/52 TO DATE                              | 7/52 TO DATE                             |  |
| 23044             | EL PASO             | ROLL          | 5/49<br>4/73    | 7/52<br>7/76  |                           |  | ROLL 5/49 - 7/76                                    | 7/52 TO DATE                              | 7/52 TO DATE                             |  |
| 13961             | FORT WORTH          |               | 1/49            | 7/52          |                           |  |   |   | 7/52 4/53                                |  |
| 03927             | FORT WORTH          | ROLL          | 4/73            | 7/74          |                           |  | ROLL 1/49 - 7/74                                    | 7/52 7/74                                 | 5/53 7/74                                |  |
| 12962             | HONDO               | CIR.          |                 |               | 2/75                      | 7/76                                     |   |   | 2/75 TO DATE                             |  |
| 23023             | MIDLAND             | CIR.          |                 |               | 4/73                      | 5/75                                     | CIR. 11/53 - 5/75                                   |   | 11/53 5/75                               | an a |
| 12921             | SAN ANTONIO         | CIR.          |                 |               | 3/49<br>4/73              | 12/52<br>11/74                           | CIR. 3/49 - 1/47                                    |   | 7/52 11/74                               |  |
| 13901             | STEPHENVILLE        | ROLL          | 10/74           | 7/76          |                           | an a |   | 10/74 TO DATE                             | 10/74 TO DATE                            | 8.<br>                                   |
| UTAH              |                     |               |                 |               |                           |  |   |   |  |  |
| X2864             | FLAMING GORGE       | ROLL          | 6/59            | 7/70          | 6/59                      | 7/76                                     | CIR. 6/59 - 8/70                                    |   | 6/59 TO DATE                             | (A)                                      |
| X7603             | SALT LAKE CITY      | ROLL          | 10/46           | 12/52         | n an star e<br>Ne read ar |  |   |   | 7/52 7/53                                |  |
| x0302             | SALT LAKE CITY      |               | 9/59            | 8/66          |                           |  |   |   | 9/59 8/66                                |  |
| 24127             | SALT LAKE CITY      | ROLL          |                 |               | 7/66                      | 12/74                                    | ROLL 7/66 - 2/75                                    |   | 7/66 2/75                                | (C)                                      |
| VERMONT           |                     |               |                 |               |                           |  |   |   |  |  |
| 14742             | BURLINGTON          | CIR.          |                 |               | 4/73                      | 7/76                                     | CIR. 7/62 - 10/65;<br>9/67 - 12/73 &<br>3/76 - 6/76 |   | 1/63 TO DATE                             |  |

For all 1

NOTE: (A) HOURLY DATA TABULATED BUT NOT ON MAG TAPE.

(C) CHARTS ARE IN THE NCC BUT HOURLY DATA UNWORKED.

A-10

e list all

4. ........

\$ 20

19-16-16 W. I

| STATE                                |  |               |                 |                    | TABUI                        | ATED                          |  | MAG                                       | NETIC TAPE                               |      |
|--------------------------------------|--|---------------|-----------------|--------------------|------------------------------|-------------------------------|--|---|--|------|
| STATION<br>NUMBER                    | STATION<br>LOCATION                      | TYPE<br>CHART | HOURLY<br>BEGIN | <u>DATA</u><br>END | DAILY<br>BEGIN               | DATA<br>END                   | REMARKS  | TAPE DECK 280<br>HOURLY DATA<br>BEGIN END | TAPE DECK 480<br>DAILY DATA<br>BEGIN END | NOTE |
| VIRGINIA<br>X3422                    | GLOUCESTER PT.                           |               | 1/71<br>3/74    | 10/71<br>12/75     |                              |                               |  |   | 1/71 TO DATE                             |      |
| <u>WASHINGTON</u><br>24226<br>X6768  | NORTH HEAD<br>PROSSER                    | CIR.          |                 |                    | 7/49<br>4/53<br>6/61<br>4/65 | 7/52<br>4/57<br>9/63<br>12/73 | CIR. 7/49 - 1/53                                       |   | 7/52 1/53<br>4/53 12/73                  |      |
| X6784<br>X7018                       | PULLMAN<br>RICHLAND                      |               | 5/55            | 4/70               | 1/55                         | 7/76                          | STATION NUMBER<br>CHANGED TO 94140                     |   | 5/55 4/70<br>7/65 to date                |      |
| x7478                                | SEATTLE,<br>U. OF WASH.                  |               |                 |                    | 7/50<br>3/57                 | 9/54<br>7/74                  |  |   | 7/52 7/74                                |      |
| 24233<br>24157                       | SEATTLE-<br>TACOMA<br>SPOKANE            | ROLL<br>CIR.  | 12/49           | 9/50               | 4/73<br>5/49<br>3/73         | 7/76<br>7/52<br>7/76          | ROLL 12/49 - 7/76<br>CIR. 5/49 - 9/52<br>& 9/54 - 7/76 | 12/51 5/67                                | 12/51 TO DATE<br>7/52 TO DATE            | (D)  |
| <u>WEST INDIES</u><br>10707<br>11807 | LA CHORRERA,<br>PANAMA<br>SWAN IS., W.I. | ROLL          | 3/49            | 12/75              |                              |                               | BROKEN PERIOD  | 11/74 TO DATE                             | 3/54 11/55<br>7/52 to date               | (B)  |
| WISCONSIN<br>14837                   | MADISON                                  | ROLL          | 4/11<br>4/73    | 7/52<br>7/56       |                              |                               | OF RECORD<br>ROLL 1/40 - 10/40;<br>7/43 - 5/44 &       |   | 7/52 TO DATE                             |      |
| <u>WYOMING</u><br>24021              | LANDER                                   | CIR.          |                 |                    | 7/49<br>4/73                 | 7/52<br>5/75                  | <u>1/51 - 7/76</u><br>CIR. 7/49 - 5/75                 |   | 7/52 5/75                                |      |

NOTE: (B) ADDITIONAL HOURLY DATA ON PUNCH CARDS BUT NOT ON MAG TAPE.

(D) HOURLY DATA DISCONTINUED IN 1967. CHARTS CAN BE WORKED.

A-11

新王

ringt it

ettingen-

t strangenster.

Philippine 1 F statistics

Alexandria Alexandria

درتجيت<sup>، در</sup> در در در در د 1. Same

4340.00G ·

3 (Card) (S

\$.100 Sec. 9

ORIGINAL PAGE IS OF POOR QUALITY

A-12

2

e s Asabares veg

1473a.-252/3

Alatans Stra

₹ ukurtatat

**ب**ېتېنې د بې د د د د n de la d La de la d لا سامیر (ی) - ۱۹ ۱ 8-242

Contractor

F CLUE DE

1876-1979 1 (1979-1979) 17 - Line 1

ļ

8.4. A

.\*

7

| STATE             |                                |                      |                      |                         | TABU          | LATED         |                   | MAG                                       | NETIC TAPE                               | •    |
|-------------------|--------------------------------|----------------------|----------------------|-------------------------|---------------|---------------|-------------------|---|--|------|
| STATION<br>NUMBER | STATION<br>LOCATION            | TYPE<br>CHART        | HOURLY<br>BEGIN      | Y DATA<br>END           | DAIL<br>BEGIN | Y DATA<br>END | REMARKS           | TAPE DECK 280<br>HOURLY DATA<br>BEGIN END | TAPE DECK 480<br>DAILY DATA<br>BEGIN END | NOTE |
| WYOMING (C        | <u>ONTD)</u>                   |                      |                      |                         |               |               |                   |   |  |      |
| X5410             | LARAMIE                        |                      | 5/59                 | 6/69                    | 7/69          | 5/76          |                   |   | 12/57 TO DATE                            |      |
| FOREIGN           |                                |                      |                      |                         |               |               |                   |   |  |      |
| x3020             | AKLAVIK,<br>NWT CANADA         |                      | 4/52<br>9/56         | 3/52<br>12/59           | 5/49          | 12/53         |                   |   | 7/52 12/59                               |      |
| x3114             | DARTMOUTH-<br>HALIFAX, NS, CAN |                      | 5/57                 | 12/59                   |               |               |                   |   | 12/57 12/59                              |      |
| X3168             | EDMONTON,<br>ALBT. CAN.        |                      | 4/52<br>9/56         | 4/53<br>12/59           | 5/49          | 12/53         |                   |   | 7/52 12/59                               |      |
| X3500             | MOOSONEE,<br>ONT. CANADA       |                      | 7/57                 | 12/59                   |               |               |                   |   | 7/57 12/59                               |      |
| x3520             | NANAIMO,<br>BC, CANADA         |                      | 1/59                 | 12/59                   |               |               |                   |   | 1/59 12/59                               |      |
| x3542             | NORMANDIN,<br>QUEBEC, CAN.     |                      | 11/57                | 12/59                   |               |               |                   |   | 11/57 12/59                              |      |
| X3632             | OTTAWA,<br>ONT. CANADA         |                      | 4/52<br>9/56         | 4/53<br>12/59           | 6/49          | 12/54         |                   |   | 7/52 12/59                               |      |
| X3684             | RESOLUIE,<br>NWT, CANADA       | ROLL                 | 1/50<br>7/57         | 2/51<br>11/59           |               |               | ROLL 4/49 - 9/57  |   | 7/57 11/59                               |      |
| X3700             | SCARBORO,<br>ONT. CANADA       |                      | 9/59                 | 12/59                   |               |               |                   |   | 9/59 12/59                               |      |
| x3752             | SUFFIELD,<br>ALBT, CANADA      |                      | 1/59                 | 12/59                   |               |               |                   |   | 1/59 12/59                               |      |
| X3864             | TORONTO,<br>ONT. CANADA        |                      | 9/45<br>1/50<br>9/56 | 12/46<br>12/53<br>12/59 | 9/45          | 12/53         |                   |   | 5/54 12/59                               |      |
| X3932             | VANCOUVER,<br>BC, CANADA       |                      | 1/59                 | 12/59                   |               |               |                   |   | 1/59 12/59                               |      |
| X3966             | WINNIPEG,<br>MAN. CANADA       | l feith i s<br>Stait | 4/49<br>9/56         | 4/50<br>12/59           | 5/49          | 12/53         |                   |   | 7/52 12/59                               |      |
| X4424             | KEFLAVIK,<br>ICELAND           | ROLL                 | 10/50                | 7/53                    |               |               | ROLL 10/50 - 9/51 |   | 7/52 9/52                                |      |

# SOLAR RADIATION OBSERVING STATIONS

# WITH DATA NOT ARCHIVED AT THE

NATIONAL CLIMATIC CENTER, ASHEVILLE, NORTH CAROLINA

| STATE  | STATION LOCATION   | EQUIPMENT<br>TYPE, MFG, MODEL                                      | RECORD FORM                          | PERIOD OF<br>RECORD |
|--------|--|--|--------------------------------------|---------------------|
| ALABAM | Ĵ  |  |                                      |                     |
|        |  | UNIVERSITIES   |                                      |                     |
|        | AUBURN AGRICULTURE<br>EXPERIMENT STATION<br>AUBURN         | PYRANOMETER, EPPLEY  | TABULATED                            | 1964-present        |
|        |  | Private  |                                      |                     |
|        | LOCKHEED-HUNTSVILLE<br>HUNTSVILLE                          | PYRHELIOMETER, HYCAL   | STRIP CHARTS                         | 10/75-present       |
|        |  | Tennessee Valley Authority   |                                      |                     |
|        | NATIONAL FERTILIZER<br>DEVELOPMENT CENTER<br>MUSCLE SHOALS | PYRANOMETER, EPPLEY 8-48   | TAPE & PRINTOUT                      | 1968-present        |
|        | BROWNS FERRY NUCLEAR<br>PLANT<br>DECATUR                   | PYRANOMETER, EPPLEY 8-48;<br>RADIOMETER                            | TAPE & PRINTOUT                      | 1967-present        |
|        | COLBERT STEAM PLANT<br>TUSCUMBIA                           | PYRANOMETER, EPPLEY 8-48;<br>RADIOMETER                            | TAPE & PRINTOUT                      | 12/75-present       |
|        | WIDOWS CREEK STEAM<br>PLANT<br>STEVENSON                   | PYRANOMETER, EPPLEY 8-48;  | TAPE & PRINTOUT                      | 11/75-present       |
|        |  | <u>U. S. Army</u>  |                                      |                     |
|        | U. S. ARMY MISSILE<br>COMMAND<br>REDSTONE ARSENAL          | PYRANOMETER, EPPLEY PSP<br>(PYRHELIOMETER/HORIZON-<br>TAL SURFACE) | STRIP CHART<br>(2INCHES PER<br>HOUR) | 2/76-present        |
| ALASKA |  |  |                                      |                     |
|        |  | <u>Other</u>   |                                      |                     |
|        | SMITHSONIAN RADIATION<br>LABORATORY<br>BARROW              | PYRANOMETER, EPPLEY PSP HORI-<br>ZONTALLY & AT VARIOUS ANGLES      | SPECTRAL<br>PUBLISHED                | 1968-9/75           |
| ARIZON | $\mathbf{A}$   |  |                                      |                     |
|        |  | <u>UNIVERSITIES</u>  |                                      |                     |

| NORTHERN ARIZONA | PYRANOMETER, INTERNATIONAL | STRIP CHART | 1974-1975 |
|------------------|----------------------------|-------------|-----------|
| UNIVERSITY       | SCIENTIFIC INDUSTRIES      |             |           |
| FLAGSTAFE        |                            |             |           |

# ORIGINAL PAGE IS OF POOR QUALITY

1

a a

(CONTINUED)

STATE STATION LOCATION

EQUIPMENT TYPE, MFG. MODEL

RECORD FORM

PERIOD OF RECORD

# ARIZONA (CONTD)

4

#### PRIVATE

DESERT SUNSHINE EXPO-SURE TESTS, INC. PHOENIX PYRANOMETER, EPPLEY PSP & 50, SPECTROLAB-SR-75 1969-PRESENT STRIP CHART, DIGI-TAL RECORD & TABU-LATED PYRHELIOMETERS, EPPLEY NIP (DATA: DAILY SOLAR RADIATION IN LANGLEYS, TEMPERATURE, HUMIDITY, HOURS OF SUNSHINE, SEVERAL TYPES OF EXPOSURE, PERIOD OF RECORD; ABOUT 1970 TO PRESENT, PUBLISHED MONTHLY.) MOTOROLA CORP. PHOENIX PYRANOMETER PYRHELIOMETER 10/74-PRESENT CASSETTE DISK 1966-1974 GM PROVING GROUND EPPLEY DEPARTMENT OF INTERIOR 1959-1961 LAKE MOJAVE EPPLEY U. S. FOREST SERVICE CASTLE CREEK 1966-1974 1966-1974 SEVEN SPRINGS U. S. ARMY YUMA EPPLEY 1961-1974 1966-1974

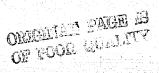
FORT HUACHUCA

#### CALIFORNIA

#### UNIVERSITIES

| LAWRENCE BERKELEY LABS<br>BERKELEY                                  | PYRANOMETER, EPPLEY PSP;<br>PYRHELIOMETER, RADIOMETRICS                                   | DIGITAL MAG TAPE         | 6/75-present<br>(intermittant) |
|---|---|--------------------------|--------------------------------|
|   | CIRCUMSOLAR TELESCOPE,<br>LAWRENCE BERKELEY   |                          |                                |
| <ul> <li>LAWRENCE BERKELEY LABS<br/>CHINA LAKE</li> </ul>           | (SAME TYPE EQUIPMENT AS<br>BERKELEY)  | DIGITAL MAG TAPE         | 7/76-present                   |
| JET PROPULSION<br>LABORATORY<br>PASADENA                            | PYRANOMETERS, SPECTROLAB SR-75<br>KENDALL RADIOMETER SYSTEM<br>MARK 3, JET PROPULSION LAB | J MAG TAPE               | 6/74-present                   |
| <ul> <li>LAWRENCE LIVERMORE<br/>LABORATORY<br/>LIVERMORE</li> </ul> | PYRANOMETER, EPPLEY 8-48  | STRIP CHART<br>TABULATED | 1/74-present                   |

Energy Research and Development Administration Center



# (CONTINUED)

| STATE            | STATION LOCATION   | EQUIPMENT<br>TYPE, MFG. MODEL   | RECORD FORM   | PERIOD OF<br>RECORD   |
|------------------|--|---|---|---|
| CALIFO<br>(contd | RNIA   |   |   |   |
|                  | THORNTON<br>UPPER LAKE<br>WILLOWS  | PYRANOGRAPH<br>PYRANOGRAPH<br>PYRANOGRAPH   |   | 1963-1968<br>1970-1972<br>1958-1967   |
|                  |  | BAY AREA AIR POLLUTION DISTRIC  | i de la composición d<br>I composición de la co |   |
|                  | FREMONT<br>LIVERMORE<br>OAKLAND<br>PITTSBURG<br>REDWOOD CITY<br>RICHMOND<br>SAN JOSE                   | PYRANOGRAPH<br>PYRANOGRAPH<br>PYRANOGRAPH<br>PYRANOGRAPH<br>PYRANOGRAPH<br>PYRANOGRAPH<br>PYRANOGRAPH |   | 1971-1971<br>1970-1970<br>1970-1971<br>1970-1973<br>1970-1973<br>1970-1973<br>1970-1972 |
|                  |  | U. S. GOVERNMENT  |   |   |
|                  |  | DEPARTMENT OF AGRICULTURE   |   |   |
|                  | BRAWLEY<br>LOMPOC  | EPPLEY<br>EPPLEY<br><u>U. S. Bureau of Reclamation</u>  |   | 1962-1972<br>1950   |
|                  | COACHELLA  | PYRANOGRAPH   |   | 1967-1973   |
|                  |  | Department of Interior  |   |   |
|                  | BARRETT RESERVATION<br>SALTON SEA<br>SANDY BEACH<br>SAN VICENTE<br>CHALLENGE<br>(U, S, FOREST SERVICE) | EPPLEY<br>EPPLEY<br>EPPLEY<br>EPPLEY<br>EPPLEY<br>EPPLEY  |   | 1959-1961<br>1967-1968<br>1961-1962<br>1957-1959  |
|                  |  | Department of Defense   |   |   |
|                  |  | U. S. ARMY  |   |   |
|                  | HIGH POINT<br>JOLON<br>SODA SPRINGS<br>SNO LAB   | EPPLEY  |   | 1972<br>1969<br>1946  |
|                  |  | U. S. NAVY  |   |   |
|                  | POINT MUGU   | EDDIEV  |   |   |

POINT MUGU

> н. се 1. 1.

lia ⊲

. • • • •

Section 1
 Section 2

¥aadaun e.'''''''

61 To 10 To 10

Particular - P

17

Record Constant

and a stand of the

1. A. 2. 19 (2) (

2

States in

- Stratun

31755 TROUGH

Parterstow.

EPPLEY

MARKERS CUALT

# (CONTINUED)

| STATE   | STATION LOCATION  | EQUIPMENT<br>TYPE, MFG. MODEL RECORD FORM                                | PERIOD OF<br>RECORD |
|---------|---|--|---------------------|
| ÇALIFO  |   |  |                     |
| (CONTD. | UNIVERSITY OF CALIFORNIA<br>DAVIS STATION AT COON<br>CREEK              |  | 1961-1966           |
|         | UNIVERSITY OF CALIFORNIA<br>EXTENTION SERVICE<br>BLYTHE                 | (DATA UNAVAILABLE FOR THIS REPORT)                                       |                     |
|         | SAN DIEGO STATE UNIV,<br>SAN DIEGO                                      | PYRANOMETER, EPPLEY 8-48 STRIP CHART                                     | 3/74-present        |
|         | SCRIPPS INSTITUTE OF<br>OCEANOGRAPHY<br>LA JOLLA                        | EPPLEY   | 1928-1950           |
|         | HOPKINS MARINE STATION<br>PACIFIC GROVE                                 | PYRHELIOMETER  | 11/70-present       |
|         |   | STATE & METROPOLITAN   |                     |
|         | METROPOLITAN WATER<br>DISTRICT OF SOUTHERN<br>CALIFORNIA<br>LOS ANGELES | PYRANOMETER, WEATHERMEASURE STRIP CHART<br>CORP, R413 STAR (72 JUNCTION) | 9/75-present        |
|         | <u>Calif</u>  | ORNIA DEPT. OF WATER RESOURCES   |                     |

| ALTURAS  | PYRANOGRAPH   | 1958-1964   |
|--|---|---|
| ARVIN FRICK                                      | PYRANOGRAPH   | 1959-1965   |
| BAKERSFIELD                                      | PYRANOGRAPH   | 1969-1970   |
| BERENDA  | PYRANOGRAPH   | 1962-1963   |
| BUTTONWILLOW                                     | PYRANOGRAPH   | 1965-1966   |
| COVELO   | PYRANOGRAPH   | 1966-1969   |
| CUMMINGS VALLEY                                  | PYRANOGRAPH   | 1965-1972   |
| FINLEY   | PYRANOGRAPH   | 1972-1973   |
| GERBER   | PYRANOGRAPH   | 1973  |
| GLENBURN   | PYRANOGRAPH   | 1963-1966   |
| GUADALUPE  | PYRANOGRAPH   | 1961-1964   |
| KERMAN   |   | 1964-1964   |
|  | 이 사장은 이 집에서는 이 모습을 수 있는 것이라. 그런지 않는 것이 가지만 하는 것으로 생각하지?   | 1959-1962   |
|  | 이번 사람이 전망한 것이 물었다. 것은 것 같은 것 것은 것 같다. 그는 것 같아요?   | 1962-1965   |
|  |   | 1958-1958   |
| 변화 이번에 이렇게 가지 않는 것이 있었다. 가지 않는 것 같               | 에 사업[[18] - 비행한 관광 프라이어 그는 것이 없다. 것이 없다. 한 것이 가슴 공급 수 있는 것이 나도 그는 것   | 1966-1970   |
|  | 그는 사람들은 전문을 가지 않는 것을 하는 것을 하는 것을 하는 것을 하는 것이 있는 것이 가지 않는 것이 같이 하는 것이 같이 같이 같이 같이 같이 하는 것이 같이 같이 같이 하는 것이 같이 하는 것이 같이 하는 것이 같이 같이 같이 하는 것이 같이 같이 같이 같이 같이 같이 같이 하는 것이 같이 | 1965-1967   |
|  | 아파는 아파는 이상품을 전화되었다. 이는 것을 만들었다. 그는 것은 것으로 나타는 것은 것이 같아.   | 1967-1969   |
| · 김 사람은 전에 있는 것 같아요. 이 가지 않는 것 같아요. 가지 않는 것 같아요. | 이 사람들은 영향은 동안을 가지 않는 것이 가지 않는 것 같이 가지 않는 것 같아.  | 1958-1958   |
|  | 사이 이렇게 하는 것 같은 것 같은 것 같은 것 같은 것 같아요. 이번 것은 가슴에 가슴 것 같아요. 가슴 가슴 것 같아요.   | 1967-1967   |
| 그는 지방에도 한 것이 없는 것이 같이 많이 했다.                     | · 경험에 있었던 데이터 이 것은 것 같이 있는 것은 것은 것이라. 것 같이 많은 것 같이 있는 것   | 1969  |
| 일이 가장에 가지 않는 것 같아. 나는 것 같아. 것 같아.                | 그는 승규와 같은 것에서 집에요? 그는 것에서 가지 않는 것이 나는 것을 알려야 하지만 것이 없을까? 것 같은 것 같은 것이 없다.   | 1953  |
|  | 같은 사람이 가격하지 않는 것 같은 것이 같은 것을 많이 것 같아. 것 같은 것 같은 것 같은 것 같이 많이 많이 없는 것 같이 없는 것 같이 없다.   | 1960-1961   |
|  |   | T000-T00T   |
|  | ARVIN FRICK<br>BAKERSFIELD<br>BERENDA<br>BUTTONWILLOW<br>COVELO<br>CUMMINGS VALLEY<br>FINLEY<br>GERBER<br>GLENBURN  | ARVIN FRICKPYRANOGRAPHBAKERSFIELDPYRANOGRAPHBERENDAPYRANOGRAPHBUTTONWILLOWPYRANOGRAPHCOVELOPYRANOGRAPHCUMMINGS VALLEYPYRANOGRAPHFINLEYPYRANOGRAPHGERBERPYRANOGRAPHGUADALUPEPYRANOGRAPHKERMANPYRANOGRAPHLOS BANOS EQUIP. YARDPYRANOGRAPHMAZE BRIDGEPYRANOGRAPHNEWVILLEPYRANOGRAPHNEWVILLEPYRANOGRAPHRED BLUFFPYRANOGRAPHRED BLUFFPYRANOGRAPHRED BLUFFPYRANOGRAPHRED BLUFFPYRANOGRAPHREDDINGPYRANOGRAPHREDDINGPYRANOGRAPHREDDINGPYRANOGRAPHREDDINGPYRANOGRAPHREDDINGPYRANOGRAPHREDDINGPYRANOGRAPHREDDINGPYRANOGRAPHREDDINGPYRANOGRAPHREDDINGPYRANOGRAPHREDDINGPYRANOGRAPHSAN LUIS OBISPOPYRANOGRAPHSOLEDADPYRANOGRAPH |

#### (CONTINUED)

EQUIPMENT PERIOD OF STATE STATION LOCATION TYPE, MFG, MODEL RECORD FORM RECORD COLORADO

PYRANOMETER, EPPLEY

UNITED STATES AIR FORCE ACADEMY 11/75-present

PRIVATE

KAMAN SCIENCES CORP. COLORADO SPRINGS PYRANOMETER, EPPLEY PSP

TABULATED

DAILY

2/75-6/75 11/75-12/75

1964-PRESENT

DELAWARE

55 .3

1.00

ú.

26.1.12

ii ¥ \$

and and and a large of the second s

1263

ł

ŝ

#### <u>UNIVERSITIES</u>

UNIVERSITY OF DELAWARE PYRANOMETER, EPPLEY 8-48 TABULATED HOURLY 1/74-PRESENT NEWARK PYRANOMETER, EPPLEY 8-48 11/74-PRESENT HORIZONTAL 11/74-PRESENT

FLORIDA

#### UNIVERSITIES

| UNIVERSITY OF FLORIDA<br>GAINESVILLE             | PYRANOMETER, EPPLEY 8-48<br>PYRANOMETER, EPPLEY 10-   | STRIP CHART   | 1954-present            |
|--|---|---|-------------------------|
| GAINESVILLE                                      | JUNCTION  | STRIP CHART   | 1954-present            |
| FLORIDA SOLAR ENERGY<br>CENTER<br>CAPE CANAVERAL | PYRANOMETER, EPPLEY PSP;<br>PYRHELIOMETER, EPPLEY NIP | STRIP CHART,<br>CASSETTE TAPE,<br>TABULATED COM-<br>PUTER PRINTOUTS | BEGIN OPERATION<br>7/76 |

#### DEPARTMENT OF AGRICULTURE

UNIVERSITY OF FLORIDA EXPERIMENT STATION QUINCY

#### NATIONAL AERONAUTICS & SPACE ADMINISTRATION

| J. F. KENNEDY S<br>CENTER LAUNCH<br>COMPLEX 39B | SPACE   | MKIII YELLOTT,<br>MOUNT | EQUATORIAL | STRIP CHART ON<br>MICROFILM | 6/66-present |
|---|---|-------------------------|------------|-----------------------------|--------------|
|   |   | MK-I-G YELLOTT          |            | STRIP CHART ON<br>MICROFILM | 6/66-present |
| J. F. KENNEDY S<br>CENTER LAUNCH<br>COMPLEX 39A | SPACE   | MKIII YELLOTT,<br>MOUNT | EQUATORIAL | STRIP CHART ON<br>MICROFILM | 6/66-present |
| COMPLEX JJA                                     | ende oor gebeure be<br>Geboorde of teacher<br>Marine of teacher | MK-I-G YELLOTT          |            | STRIP CHART ON              | 1966-present |

|        |  | (CONTINUED)   |  |  |
|--------|--|---|--|--|
| STATE  | STATION LOCATION                               | EQUIPMENT<br>TYPE, MFG. MODEL   | RECORD FORM                              | PERIOD OF<br>RECORD  |
| ELORID | )  |   |  | 1000   |
|        | J. F. KENNEDY SPACE<br>CENTER<br>RURAL STATION | PYRANOMETER, EPPLEY   | STRIP CHART                              | 1965-PRESENT   |
|        |  |   |  |  |
| ILLINO | IS   |   |  |  |
|        |  | UNIVERSITIES  |  |  |
|        | WESTERN ILLINOIS<br>UNIVERSITY<br>MACOMB       |   | HOURLY DATA<br>RECORD ON 7-DAY<br>CHARTS | 1/73-present   |
|        |  | <u>Other</u>  |  |  |
|        | ILLINOIS STATE WATER<br>SURVEY<br>URBANA       | PYRANOGRAPH, WEATHERMEASURE<br>R401   | UNANALYZED STRIP<br>Charts               | 1966-PRESENT   |
| •      | ARGONNE NATIONAL LAB<br>LEMONT                 | PYRANOMETERS, EPPLEY 8-48<br>OCCULTING DISK ON EQUATORIAL<br>MOUNT, DIFFUSE AND TOTAL | STRIP CHART AND<br>PRINTOUTS             | 6/75-present   |
| INDIA  | <u>NA</u>                                      |   |  |  |
|        |  | UNIVERSITIES  |  |  |
|        | PURDUE UNIVERSITY<br>WEST LAFAYETTE            | PYRANOMETER, EPPLEY PSP   | HOURLY ON COM-<br>PUTER & HARD<br>COPY   | 1968-present   |
| KENTUC | <u>ΚΥ</u>                                      |   |  |  |
|        |  | Tennessee Valley Authority  |  |  |
|        | PARADISE STEAM PLANT<br>DRAKESBORO             | PYRANOMETER, EPPLEY 8-48,<br>RADIOMETER   | TAPE & PRINTOUT                          | 1967-present   |
|        | SHAWNEE STEAM PLANT<br>PADUCAH                 | PYRANOMETER, EPPLEY 8-48,<br>RADIOMETER   | TAPE & PRINTOUT                          | late 1975-<br>present  |
| MARYLA | ND   |   |  |  |
|        |  | Universities  |  | an an geologica de Santan<br>Anton y Anno an Anno an Anno<br>Anno an Anno an Anno an Anno an |
|        | UNIVERSITY OF MARYLAND<br>COLLEGE PARK         | PYRANOMETER, EPPLEY 50-<br>JUNCTION   | ANALOGUE RECORDS<br>HOURLY TABULA-       | 2/69-present   |

UNIVERSITY OF MARYLAND PYRANOMETER, EPPLEY 50-COLLEGE PARK JUNCTION HOURLY TABULA-TIONS, EXCEPT 2/74-4/75

• Energy Research and Development Administration Center

ORIGINAL PAGE IS OF POOR QUALITY

4

1.7.8

Constant of

も問題

r costar

udentaren.h

Alter att

Constantion of

H TU

and the second

And and a second se

# APPENDIX B (CONTINUED)

| STATE            | STATION LOCATION  | EQUIPMENT<br>TYPE, MFG. MODEL            | RECORD FORM                               | PERIOD OF<br>RECORD |
|------------------|---|--|---|---------------------|
| MARYLA<br>(contd |   |  |   |                     |
| CCONTD           | NATIO   | NAL AERONAUTICS & SPACE ADMINI           | STRATION                                  |                     |
|                  | GODDARD SPACE FLIGHT  | PYRHELIOMETER, EPPLEY NIP;               | TAPE & PRINTOUT                           | 2/75-present        |
|                  | CENTER<br>GREENBELT   | PYRANOMETERS, EPPLEY PSP & 8-48          |   |                     |
|                  |   | Other                                    |   |                     |
|                  | SMITHSONIAN RADIATION<br>BIOLOGY LABORATORY<br>ROCKVILLE    | PYRANOMETERS, EPPLEY PSP                 | SPECTRAL<br>PUBLISHED                     | 1968-1975           |
| MASSAC           | HUSETTS   |  |   |                     |
|                  | GROVER CLEVELAND SCHOOL                                     | <u>Other</u><br>Pyranometer, eppley 8-48 | PRINTED TAPE                              | 5/74-5/75           |
|                  | BOSTON  |  |   |                     |
|                  |   |  |   |                     |
| MICHIG           | <u>ian</u>  |  |   |                     |
|                  |   | <u>UNIVERSITIES</u>                      |   |                     |
|                  | UNIVERSITY OF MICHIGAN<br>ANN ARBOR                         | PYRANOMETER CHARTS                       |   | 1962-present        |
|                  | UNIVERSITY OF MICHIGAN<br>4 STATIONS IN WESTERN<br>MICHIGAN | PYRANOMETERS                             | HOURLY ON MAG-<br>NETIC TAPE IN<br>FUTURE | 10/72-present       |
|                  |   | PRIVATE                                  |   |                     |
|                  | SMITH, HINCHMAN & GRYLLS ASSOCIATES, INC.                   | 2 PYRANOMETER, EPPLEY PSP;               | every 15 minutes<br>tape                  | 1975-present        |

GRYLLS ASSOCIATES, INC. DETROIT

PYRHELIOMETER, EPPLEY

TAPE

### MINNESOTA

- All

بینیو د در این این

P. G. GOLDEN

-

Production and American and American American American American American American American American American Am American Ameri American Ameri American A American Ame

#### UNIVERSITIES

UNIVERSITY OF MINNESOTA ST. PAUL PYRANOMETER, EPPLEY;

CIR. CHARTS

1965-present

KIPP & ZONEN

ORIGINAL PAGE IS OF POOR QUALITY

#### (CONTINUED)

| E(    | <b>NAT DC</b> | ENT   |
|-------|---------------|-------|
| TYPE, | MFG.          | MODEL |

#### PERIOD OF RECORD

4/75-5/75

1952-1953

MISSOURI

STATE STATION LOCATION

G2 (7

Se ...

....

Erran . . . R. . . . .

a hanada 1

÷ . 4

-1.1

1.00

19. ja 19. ja • • • 

ENVIRONMENTAL PROTECTION AGENCY

| ENVIRONMENTAL<br>PROTECTION AGENCY | PYRANOMETERS, EPPLEY   | MAG TAPE | 7/72-present |
|------------------------------------|------------------------|----------|--------------|
| ST. LOUIS                          | PYRGEOMETERS, EPPLEY   |          |              |
|                                    | PYRHELIOMETERS, EPPLEY |          |              |

RECORD FORM

#### **NEBRASKA**

| KA                                | Private                                       |  |
|-----------------------------------|---|--|
| LAMBDA INSTRUMENTS<br>CORPORATION | PYRANOMETER, EPPLEY 10-JUNC-<br>TION & L2-500 |  |
| LINCOLN                           |   |  |

**NEVADA** 

# UNIVERSITIES

| DESERT RESEARCH<br>INSTITUTE<br>UNIVERSITY OF NEVADA<br>BOULDER CITY | PYRANOMETER, EPPLEY PSP;<br>PYRHELIOMETER, EPPLEY NIP | CHARTS &<br>DIGITAL | 2/74-present<br>12/74-present |
|--|---|---------------------|-------------------------------|
| DESERT RESEARCH<br>INSTITUTE<br>UNIVERSITY OF NEVADA<br>RENO         | PYRANOMETER, EPPLEY PSP;<br>PYRHELIOMETER, EPPLEY NIP | CHARኘ5 &<br>Digital | 4/74-present                  |
| UNIVERSITY OF NEVADA<br>RENO   | pyranograph r401                                      | CHARTS              | 2/72-present                  |

DEPARTMENT OF INTERIOR

EPPLEY

LAKE MEAD

1

#### NEW JERSEY

#### UNIVERSITIES

|            | • COOK COL |            | F | YRANOMETER,  | EPPLEY | 645-48 | STRIP  | CHART | 10/47-1972   |
|------------|------------|------------|---|--------------|--------|--------|--------|-------|--|
|            |            | UNIVERSITY |   |              |        |        |        |       | SPOTTY DURING  |
|            |            |            |   |              |        |        |        |       | 1961, 1962, AND  |
|            |            |            |   |              |        |        |        |       | 1972. RETURN TO<br>OPERATION LATE  |
|            |            |            |   |              |        |        |        |       | 1976   |
| MEM        | MEXICO     |            |   |              |        |        |        |       |  |
| <u>NLR</u> |            |            |   |              |        |        |        |       | ia.<br>National de la companya de la comp |
|            |            |            |   | 2011 a. 911  | )THER  |        |        |       |  |
|            | • SANDIA L | AB         | P | YRANOMETERS, | EPPLEY | PSP;   | MAG TA | PE    | 7/76-present   |

| ● SANDIA LAB<br>ALBUQUERQUE                                 | PYRANOMETERS, EPPLEY PSP;<br>HORIZONTAL AND TRACKING<br>PYRHELIOMETERS, EPPLEY, NIP | MAG TAPE         | 7/76-present<br>(irregular data<br>since 1973) |
|---|---|------------------|--|
|   | <u>Universities</u>   |                  |  |
| <ul> <li>SOLAR ENERGY GROUP, LASL<br/>LOS ALAMOS</li> </ul> | PYRANOMETERS, EPPLEY 8-48<br>at 45 and 60 degrees                                   | MAG TAPE         | 1974-present                                   |
| LAWRENCE BERKELEY LABS<br>ALBUQUERQUE                       | PYRANOMETER, EPPLEY PSP;<br>PYRHELIOMETER, RADIOMETRICS                             | DIGITAL MAG TAPE | 5/76-present                                   |
|   | CIRCUMSOLAR TELESCOPE,<br>LAWRENCE BERKELEY   |                  |  |

 Energy Research and Development Administration Center SAGE I

3.45

4

14 2

ú.

र्थ क

# (CONTINUED)

| STATE.  | STATION LOCATION  | EQUIPMENT<br>TYPE, MFG, MODEL             | RECORD FORM                     | PERIOD OF<br>RECORD              |
|---------|---|---|---------------------------------|----------------------------------|
| NEW_YOF | ₹K  |   |                                 |                                  |
|         |   | UNIVERSITIES                              |                                 |                                  |
|         | SUNY COLLEGE OF<br>ENVIRONMENTAL<br>SCIENCE AND FORESTRY  | PYRANOMETER, MATRIX INC.<br>MARK I-G;     | DATA SHEETS                     | SUMMER OF 1973<br>SPECIAL TESTS  |
|         | SYRACUSE  | POTENTIOMETER, LEEDS &<br>Northrup 8690-2 |                                 | NEAR WOODED AREA                 |
|         | CORNELL UNIVERSITY<br>AURORA  | PYRANOMETER, EPPLEY 10                    | DAILY                           | 1/70-12/73                       |
|         | CORNELL UNIVERSITY<br>CANTON  | PYRANOMETER, EPPLEY 10                    | DAILY                           | 1/70-12/73                       |
|         | CORNELL UNIVERSITY<br>ITHACA  | PYRANOMETER, EPPLEY 10                    | DAILY-SOME PER-<br>IODS MISSING | 1/35-4/74                        |
|         | STATE UNIVERSITY OF<br>NEW YORK AT ALBANY<br>ATMOSPHERIC SCIENCES<br>RESEARCH CENTER                  | PYRANOMETER, EPPLEY 50-<br>JUNCTION       | DAILY                           | 7/71-12/74                       |
|         | LAKE GEORGE   |   |                                 |                                  |
|         | STATE UNIVERSITY OF<br>NEW YORK AT ALBANY<br>ATMOSPHERIC SCIENCES<br>RESEARCH CENTER<br>WHITEFACE MT. | PYRANOMETER<br>KIPP & ZONEN CM-2-63       | DAILY                           | 1/72-12/73                       |
|         | STATE UNIVERSITY OF<br>NEW YORK AT ALBANY<br>ATMOSPHERIC SCIENCES<br>RESEARCH CENTER                  | pyranometer<br>kipp & zonen cm-5          | HOURLY AND<br>DAILY TOTALS      | 3/73- <u>12</u> /74              |
|         | ALBANY  | OTHER                                     |                                 |                                  |
|         | E, S. DEPARTMENT<br>SUC BRUCKPORT<br>BROCKPORT  | pyranometer eppley 8-48                   | DAILY                           | 1/70-12/73                       |
|         | DEPARTMENT OF VEGE-<br>TABLE CROFS<br>GENEVA RESEARCH FARM<br>GENEVA                                  | PYRANOMETER, EPPLEY<br>Model 2            | DAILY                           | 1/72-3/74                        |
|         | NEW YORK OCEAN SCIENCE<br>LABORATORY<br>FORT POND BAY, MONTAUK  | PYRANOMETER, EPPLEY 8-48                  | CHARTS                          | 6/72-present                     |
|         | GRUMMAN AEROSPACE<br>CORPORATION<br>BETHPAGE  | PYRANOMETER, EPPLEY 8-48                  | STRIP CHARTS                    | 1974 & 1975 only<br>during tests |
| •       | BROOKHAVEN NAT, LAB<br>UPTON  | PYRANOMETER, EPPLEY<br>50-JUNCTION        | STRIP CHARTS                    | 1950-1958                        |
|         |   | PYRANOMETER, EPPLEY 8-48A                 | STRIP CHART,<br>TABULATIONS     | 1968-present                     |
|         | Depar   | TMENT OF ENVIRONMENTAL CONSER             | VATION                          |                                  |
|         | EISENHOWER PARK<br>IKE PARK   | PYRANOMETER, EPPLEY 8-48                  | DAILY                           | 1/73-12/73                       |
|         | FONDA   | PYRANOMETER, EPPLEY 8-48                  | DAILY                           | 1/73-12/73                       |
|         | MAMARONECK  | PYRANOMETER, EPPLEY 8-48                  | DAILY                           | 1/73-12/73                       |
|         | 「「「「「「」」」を見ていた。 「「」」、「「」」、「」、「」、「」、「」、「」、「」、「」、「」、「」、「」、  |   |                                 |                                  |
|         | SCHENECTADY   | PYRANOMETER, EPPLEY 8-48                  | DAILY                           | 1/73-12/73                       |

• ENERGY RESEARCH AND DEVELOPMENT ADMINISTRATION CENTER

# APPENDIX B (Continued)

| STATE STATION LOCATION                               | EQUIPMENT<br>TYPE, MFG, MODEL        | RECORD FORM | PERIOD OF<br>RECORD                  |
|--|--------------------------------------|-------------|--------------------------------------|
| NORTH CAROLINA                                       |                                      |             |                                      |
|  | Private                              |             |                                      |
| CAROLINA POWER & LIGHT<br>COMPANY<br>SOUTHPORT       | PYRANOMETER, EPPLEY 8-48             | TAPE        | 1/75-present                         |
| CAROLINA POWER & LIGHT<br>COMPANY<br>APEX            | PYRANOMETER, EPPLEY 8-48             | TAPE        | 4/73-present                         |
| NC/STRC<br>RESEARCH TRIANGLE PARK                    | PYRANOMETER<br>PYRHELIOMETER         | STRIP CHART | 1974                                 |
|  | ENVIRONMENTAL PROTECTION AGENCY      |             |                                      |
| ENVIRONMENTAL SCIENCES<br>RESEARCH LABORATORY<br>EPA | PYRANOMETERS, EPPLEY PSP<br>(16 Ea.) | TAPE        | 7/72-present                         |
| RESEARCH TRIANGLE PARM                               | (4 EA.)                              | TAPE        | (summer 1975 &<br>1976 major effort) |
|  | PYRHELIOMETERS, EPPLEY<br>(4 EA.)    | ТАРЕ        |                                      |

<u>OHIO</u>

ś.

14.5

l'inverte

3...

. . . .

A state is a
 A state is a

a tradition a sub-

'n.

| DEPARTMENT OF AGRICULTURE  | este strate handele<br>Nationalista |   |
|--|-------------------------------------|---|
| USDA-ARS-MCR PYRANOMETER, EPPLEY<br>COSHOCTON                                | CHART &<br>HOURLY DATA              | 1/72-present                            |
| NATIONAL OCEANIC & ATMOSPHERIC ADMINI  | STRATION                            |   |
| NATIONAL RADIATION PYRANOMETERS, EPPLEY UV<br>LABORATORY, ERL<br>CINCINNATI  | STRIP CHART<br>TABULATED            | 1/68-2/68<br>7/68-6/69<br>broken record |
| NATIONAL RADIATION PYRANOMETER, EPPLEY UV<br>LABORATORY, ERL<br>FAYETTEVILLE | STRIP CHART<br>TABULATED            | 7/68-6/69<br>BROKEN RECORD              |

2

# PENNSYLVANIA

| LEHIGH UNIVERSITY PYRANOMETER, EPPLEY 8-48 MAG TAPE | 9/75-present |
|---|--------------|

ORTRINAL LAND

-----

±.1

-

, je na 14

, estate . . . مجا میم 4

8.5

-----

4. 21

ៃ) បាន ទៅទៅ

14 37

ini Seran

13 i. Maring

# (CONTINUED)

| STATE         | STATION LOCATION  | EQUIPMENT<br>TYPE, MFG. MODEL                           | RECORD FORM                               | PERIOD OF<br>RECORD                |
|---------------|---|---|---|------------------------------------|
| SOUTH         | CAROLINA  |   |   |                                    |
|               |   | PRIVATE   |   |                                    |
|               | CAROLINA POWER & LIGHT<br>COMPANY<br>HARTSVILLE                                 | PYRANOMETER, EPPLEY 8-48                                | COMPUTER TAPE                             | 5/75-present                       |
|               |   | DEPARTMENT OF AGRICULTURE                               |   |                                    |
|               | CLEMSON UNIVERSITY<br>AGRICULTURE STATION<br>CLEMSON                            | PYRANOGRAPH, BELFORT                                    | DAILY RECORD<br>PUBLISHED THROUGH<br>1974 | 1964-present                       |
|               | CLEMSON UNIVERSITY<br>EDISTO AGRICULTURAL<br>EXPERIMENTAL STATION<br>BLACKVILLE | PYRANOGRAPH, BELFORT                                    | DAILY RECORD                              | 1968-present                       |
|               | CLEMSON UNIVERSITY<br>SAND HILL AGRICULTURAL<br>EXPERIMENTAL STATION<br>PONTIAC | PYRANOGRAPH, BELFORT                                    | DAILY RECORD<br>PUBLISHED THROUGH<br>1974 | 1965-present                       |
|               |   | Other   |   |                                    |
|               | SAVANNAH RIVER<br>LABORATORY<br>AIKEN   | pyranometer, eppley 8-48                                | STRIP CHARTS                              | 8/74-present<br>(approx.)          |
| TENNES        | SFF   |   |   |                                    |
| 1 - 1111 - 12 |   | Private   |   |                                    |
|               | ASG INDUSTRIES, INC.<br>KINGSPORT   | ASG INDUSTRIES, INC.                                    | CHARTS                                    | 5/75-2/76<br>monday thru<br>friday |
|               |   | TENNESSEE VALLEY AUTHORITY                              |   |                                    |
|               | BULL RUN STEAM PLANT<br>CLINTON   | PYRANOMETER, EPPLEY 8-48;<br>RADIOMETER                 | TAPE & PRINTOUT                           | 1969-present                       |
|               | CUMBERLAND STEAM PLANT<br>CUMBERLAND CITY                                       | PYRANOMETER, EPPLEY 8-48;<br>RADIOMETER                 | TAPE & PRINTOUT                           | 1971-present                       |
|               | SEQUOYAH NUCLEAR PLANT<br>DAISY   | PYRANOMETER, EPPLEY 8-48;<br>RADIOMETER                 | TAPE & PRINTOUT                           | 1971-present                       |
|               | JOHNSONVILLE STEAM PLANT<br>NEW JOHNSONVILLE                                    | PYRANOMETER, EPPLEY 8-48;                               | TAPE & PRINTOUT                           | 12/75-present                      |
|               | KINGSTON STEAM PLANT<br>KINGSTON  | PYRANOMETER, EPPLEY 8-48;<br>RADIOMETER                 | TAPE & PRINTOUT                           | LATE 1975-<br>PRESENT              |
|               | WATTS BAR   | pyranometer, eppley 8-48;<br>radiometer<br><u>Other</u> | TAPE & PRINTOUT                           | 1973-present                       |
|               | NOAA/ATMOS.TURB. &<br>DIFFUSION LAB   | SOLARIMETERS, LITRONIC<br>LIMITED                       | MAG TAPE                                  | 10/71-11/73<br>(intermittent)      |
|               | OAK RIDGE   | PYRANOMETER, EPPLEY                                     | STRIP CHART                               | 1953-PRESENT                       |
|               |   | PYRANOMETER, PYRHELIOMETER<br>RADIOMETER, UV PHOTOMETER | MAG TAPE                                  | TO BEGIN 1/77                      |

Energy Research and Development Administration Center

# (CONTINUED)

| STATE  | STATION LOCATION   | EQUIPMENT<br>TYPE, MFG. MODEL                     | RECORD FORM      | PERIOD OF<br>RECORD                      |
|--------|--|---|------------------|--|
| TEXAS  |  |   |                  |  |
|        |  | UNIVERSITIES                                      |                  |  |
|        | ENVIRONMENTAL STUDIES<br>SERVICE CENTER<br>COLLEGE STATION | PYRANOMETER, EPPLEY                               | HOURLY TOTALS    | 12/66-PRESENT<br>NOT CONTINUOU           |
| •      | LAWRENCE BERKELEY LABS                                     | PYRANOMETER, EPPLEY PSP;                          | DIGITAL MAG TAPE | 7/76-present                             |
|        | FT, HOOD   | PYRHELIOMETER, RADIOMETRICS                       |                  |  |
|        |  | CIRCUMSOLAR TELESCOPE,<br>LAWRENCE BERKELEY       |                  |  |
| JTAH   |  |   |                  |  |
|        |  | UNIVERSITIES                                      |                  |  |
|        | UTAH STATE UNIVERSITY<br>LOGAN                             | PYRANOMETER, KIPP & ZONEN CM-3                    | STRIP CHART      | 6/68-present                             |
| VIRGIN | IA   |   |                  |  |
|        |  | PRIVATE   |                  |  |
|        | INTERTECHNOLOGY<br>CORP;<br>WARRENTON                      | PYRANOMETERS, HY-CAL,<br>P8495-a different angles | CHARTS & TAPE    | 2/75-present<br>contract ends<br>5/31/76 |
|        | <u>IOITAN</u>  | AL AERONAUTICS & SPACE ADMINI                     | STRATION         |  |
|        | WALLOPS FLIGHT CENTER<br>WALLOPS ISLAND                    |   |                  |  |
|        | LANGLEY RESEARCH CENTER<br>HAMPTON                         | PYRANOMETER, WEATHERMEA-<br>SURE CORP., R413      | STRIP CHART      | 1/74-10/75                               |
|        |  |   |                  |  |
| WASHIN | GTON!  |   |                  |  |

#### <u>WASHINGLUN</u>

I

-

-----

NG - 74 ن. قدر يدو

ي. مريد

.

And And And And

# UNIVERSITIES

| WASHINGTON STATE<br>UNIVERSITY<br>LIND  | PYRANOMETER                        | DAILY TOTALS &<br>MONTHLY SUMMARY<br>SHEETS | 1974-present |
|---|------------------------------------|---|--------------|
| WASHINGTON STATE<br>UNIVERSITY<br>PULLMAN   | PYRANOMETER                        | DAILY TOTALS &<br>MONTHLY SUMMARIES         | 1974-present |
|   | Other                              |   |              |
| <ul> <li>BATTELLE,<br/>PACIFIC NORTHWEST<br/>LABORATORIES<br/>RICHLAND</li> </ul> | PYRANOMETER, EPPLEY<br>10-JUNCTION | STRIP CHART,<br>TABULATED HOURLY            | 1953-present |

ENERGY RESEARCH AND DEVELOPMENT ADMINISTRATION CENTER ۲

## (CONTINUED)

|       |                  | EQUIPMENT        |             | PERIOD OF |
|-------|------------------|------------------|-------------|-----------|
| STATE | STATION LOCATION | TYPE, MFG. MODEL | RECORD FORM | RECORD    |
|       |                  |                  |             |           |

### WISCONSIN

1.2

.

1

de p

id o

Antonia Second

第二十二日

1874 1177 1170

84575 1/342

> 200733 201423

**يېچ** د ک

ne.

13,3

UNIVERSITIES

SOLAR ENERGY LABORA-TORY UNIVERSITY OF WISCONSIN MADISON COMPILED DATA FROM VARIOUS SOURCES

#### WASHINGTON DC

| SMITHSONIAN RADIATION       | PYRANOMETER, E | EPPLEY PSP | SPECTRAL  | 9/68-11/72 |
|-----------------------------|----------------|------------|-----------|------------|
| LABORATORY<br>WASHINGTON DC |                |            | PUBLISHED |            |

#### EOREIGN

PANAMA CANAL ZONE

| SMITHSONIAN          | RADIATION | PYRANOMETER, | EPPLEY PSP | SPECTRAL  | 3/73-12/75 |
|----------------------|-----------|--------------|------------|-----------|------------|
| LABORATORY<br>BALBOA |           |              |            | PUBLISHED |            |

NATIONAL OCEANIC AND ATMOSPHERIC ADMINISTRATION

#### AIR RESOURCES LABORATORY

| ALASKA                  |  |                           |                         |
|-------------------------|--|---------------------------|-------------------------|
| 이 동생 사람이 가슴이 많은 것을 물었다. | PYRANOMETERS, GLOBAL AND<br>SPECTRAL, EPPLEY, MOD II       | STRIP CHART & MAG TAPE    | SUMMER 1974-<br>PRESENT |
| ANTARTICA               |  |                           |                         |
|                         | PYRANOMETERS, EPPLEY, MOD II<br>PYRHELIOMETER, EPPLEY, NIP | STRIP CHART &<br>MAG TAPE | SUMMER/1974-<br>PRESENT |
| HAWAII                  |  |                           |                         |
|                         | PYRANOMETERS, EPPLEY, MOD II<br>PYRHELIOMETER, EPPLEY, NIP | STRIP CHART &<br>MAG TAPE | 1958-present            |
| Samoa                   |  |                           |                         |

| 140 1 - 1                    | 그 가슴 소문을 다 같을 것 같아요. 한 것을 가 물었는 것을 가 봐요. |                      |
|------------------------------|--|----------------------|
| (lat. s 14 <sup>0</sup> 15.1 | PYRANOMETERS, EPPLEY, MOD II STRIP       | CHART & 2/76-PRESENT |
|                              | GLOBAL AND SPECTRAL MAG TA               |                      |
| LONG W 1700 33 7')           |  |                      |

# ADDENDUM TO APPENDIX B

| STATE STATION LOCATION   | EQUIPMENT<br>TYPE, MFG, MODEL                               | RECORD FORM   | PERIOD OF<br>RECORD |
|--|---|---|---------------------|
| CALIFORNIA   |   |   |                     |
| SAN FRANCISCO STATE<br>UNIVERSITY<br>PALO ALTO   | PYRANOMETER, KAHL<br>INSTRUMENTS                            | STRIP CHART   | 11/74 - PRESEN      |
| SOURCE: CATHERINE M. M.<br>METEOROLOGY - C<br>SAN FRANCISCO S<br>1600 HOLLOWAY A<br>SAN FRANCISCO, | FELTON<br>IIS<br>TATE UNIVERSITY<br>VE.<br>CALIFORNIA 94132 |   |                     |
| COLORADO   |   |   |                     |
| ROCKWELL INTERNATIONAL<br>GOLDEN   | RADIOMETER, EPPLEY I<br>RADIOMETER, EPPLEY II<br>PRECISION  | 10-min, instan-<br>taneous  | 4/75 - present      |
| NEW MEXICO   |   |   |                     |
| 20 MILES S.W.<br>FARMINGTON  | PYRANOMETER<br>MATRIX, INC.                                 | 10-min, instan-<br>taneous in<br>langleys in digi-<br>tal form from<br>original mag<br>tapes  | 6/73 - present      |
| 10 miles w.<br>Farmington  | PYRANOMETER<br>MATRIX, INC.                                 | 10- MIN. INSTAN-<br>TANEOUS IN<br>LANGLEYS IN DIGI-<br>TAL FORM FROM<br>ORIGINAL MAG<br>TAPES | 3/75 - present      |
| WYOMING  |   |   |                     |
| ROCK SPRINGS   | PYRANOMETER<br>MATRIX, INC.                                 | 10-min, instan-<br>taneous in<br>langleys in digi-<br>tal form from<br>original mag<br>tapes  | 8/71-present        |
| SOURCE FOR FOUR STATIONS   | ABOVF:  |   |                     |

LOREN W. CROW 2422 SOUTH DOWNING STREET DENVER, COLORADO 80210

T

-

425

E

1000

ORIGINAL PAGE IS OF POOR QUALITY

#### APPENDIX C

METHODOLOGY USED TO SCREEN SOLAR RADIATION SITES FOR DATA TO AUGMENT THE HISTORICAL DATA AT NCC

1.

u.i.i

ہ میں

ці. ці.а

2.2

istan. Santa

Ruf Alladian European

1

A meeting between ERDA, NOAA and UAH representatives was held at the University of Alabama in Huntsville 19-23 July 1976. One of the studies of this working group selected additional solar radiation sites whose data may be a valuable adjunct to the presently archived data. Figure 4 in this report shows the stations selected as a result of this screening. The methodology used to select these stations included:

- Examination of the locations from which data are currently archived.
- Consideration of the new 35 station NOAA network.
- Overlays of climatic maps to identify climatic regions which were not well represented by archived data and planned locations.

Detailed examination of the UAH list of stations with data not currently archived. This included examining the type of equipment used and length of record and reaching a preliminary decision that the data was acceptable for a reasonable confidence level.

- Considering the locations where the users were most likely to need the data.
- Weighing all of the preceding factors and selecting the most promising locations.
- 2. It was agreed that the data from the stations selected would require additional screening, and the following guidelines would be used in this screening:
  - Select a representative sample of the data.
  - Determine its quality for computer reduction to hourly or daily data.
  - Perform quality control of the data by comparing representative records with computed solar noon radiation data.
  - Arrive at a confidence factor for the data.
- 3. The data which met all of the preceding requirements at an acceptable confidence level would be prepared in standard NOAA formats for storage and retrieval for use in solar energy projects.

### APPENDIX D

# QUESTIONNAIRE TO IDENTIFY SOLAR RADIATION DATA

I

Į

17

ste p

iii naina

đ

| If you have   | Solar Radiation Data, please complete this form and mail t   |
|---|--|
| Center for<br>P. O. Box 1   | Alabama 35807  |
| Location wh<br>(Use separa  | ere Solar Radiation was recorded: Lat.N<br>te form for each recording site) Long.W   |
|   | Elevation, MSLFt. orMeters   |
| Description<br>surface, et  | of recording site (urban, rural, grass, rooftop, horizonta<br>c.)  |
|   |  |
| Period(s) o   | of Record  |
|   | lipment  |
|   | Model Number   |
|   | cord (disc, strip chart, tabulated, units)   |
|   |  |
| Hourly Data   |  |
|   |  |
| Other Meteo   | orological Data Available  |
| Other Meteo<br>Daily Data_  | prological Data Available  |
| Other Meteo<br>Daily Data_<br>Published D   | orological Data Available  |
| Other Meteo<br>Daily Data_<br>Published D<br>Copies Atta<br>Will you re   | orological Data Available<br>Data  |
| Other Meteo<br>Daily Data_<br>Published D<br>Copies Atta<br>Will you re<br>Center for                               | prological Data Available<br>Data<br>ached<br>elease copies of the data to UAH or Marshall Space Flight  |
| Other Meteo<br>Daily Data_<br>Published D<br>Copies Atta<br>Will you re<br>Center for<br>Reporting O                | prological Data Available<br>Data<br>ached<br>elease copies of the data to UAH or Marshall Space Flight<br>use in the Solar Energy Projects?<br>Drganization, Name of Custodian of Records |
| Other Meteo<br>Daily Data_<br>Published D<br>Copies Atta<br>Will you re<br>Center for<br>Reporting O<br>Mailing Add | orological Data Available<br>Data<br>ached<br>elease copies of the data to UAN or Marshall Space Flight<br>use in the Solar Energy Projects?   |