# Feasibility of Estimating Relative Nutrient Contributions of Agriculture and Forests Using MODIS Time Series



Authors: Kenton W. Ross,<sup>1</sup> Gerald Gasser,<sup>2</sup> Bruce Spiering<sup>3</sup>

<sup>1</sup> Science Systems and Applications, Inc., Stennis Space Center, MS 39529 <sup>2</sup> Lockheed Martin Mission Services, Stennis Space Center, MS 39529

<sup>2</sup> Lockheed Martin Mission Services, Stennis Space Center, MS 39529 <sup>3</sup> NASA, Stennis Space Center, MS 39529

POC: Kenton.W.Ross@nasa.gov

## Abstract

Around the Gulf of Mexico, high-input crops in several regions make a significant contribution to nutrient loading of small to medium estuaries and to the near-shore Gulf. Some crops cultivated near the costs include sorghum in Texas, rice in Texas and Louisiana, sugarcane in Florida and Louisiana, citrus orchards in Florida, pecon orchards in Mössissippi and Alabama, and heavy sod and ornamental production around Mobile and Tampa Bay. In addition to crops, management of timberdands in proximity to the coasts also lays a role in nutrient loading. In the summer of 2008, a feasibility project is planned to explore the use of NASA data to enhance the spatial and temporal resolution of near-coast nutrient source information available to the coastal community. The purpose of this project is to demonstrate the viability of nutrient source information source information somal to medium watersheds surrounding the Gulf of Mexico. Conceptually, these products are intended to complement estuaring nutrient more information routed and the source information routed to some the source information and theorem is a source of the source of the source information and the source information routed more information source information and the source information routed more information and the source information information products are information and the source information information information information and the source information information information information information the source information information



## Introduction

This project seeks to use NASA data to enhance the spatial and temporal resolution of near-coast cropping information available to the coastal community. In doing so, we hope to contribute to an improved understanding of nutrient loading and nutrient sources for sensitive water bodies around the Gulf of Mexico.

Remote sensing can be effectively applied to determining the distribution of the crops. LULC (land use/land cover) information is a well-established part of modeling nutrient flux at the watershel level. LULC is often produced through classification of multispectral remote sensing data, but this effort proposes to derive the land cover information for crops through time series analysis of multitemporal datasets of the MODIS (Moderate Resolution Imaging Spectronadiometer) sensor. Additionally, we hope to provide information relevant to intra-annual variations in nutrient flux, such as

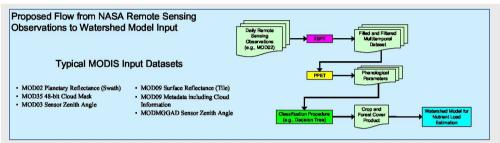
 The presence or absence of canopy to intercept precipitation, and
 The timing of fertilization based on ancillary information regarding the relationship of crop phenology and management practices.

After producing the crop information, we propose to demonstrate its usefulness by showing how the information might be input into one or more nutrient loading models.

### Potential Products

- Provide near real-time Land Use/Land Cover information
- Utilize phenology products to infer application dates for fertilizer
  Identify periods when precipitation runoff is most likely using
- Identify periods when precipitation runoff is most likely using phenology parameters to assess the presence/absence of vegetation
- canopy

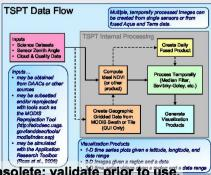
RELEASED - Printed documents may be obsolete; validate prior to use."

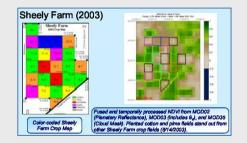


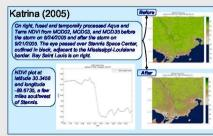
# **Time Series Product Tool (TSPT)**

#### TSPT Overview

The TSPT software was custom-designed for NASA to rapidly create and display single-band and band-combination time series, such as NDVI (Normalized Difference Vegatation Index) images, for wide-area crops purveillance, forest health, disturbance detection, and other time-critical applications. The TSPT, developed in MATLAB<sup>9</sup>, allows users to create and display various MODIS products as single images, as time series piots at a selected location, or as temporally processed image videos. The TSPT has been used to generate NDVI time series to monitor crop phenology in California and Argentina and to monitor forest health in an area of southeast Mississippi following Hurricane Katrina.








# Phenological Parameters Estimation Tool (PPET)

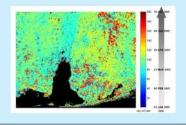
## PPET Processing Overview

#### For each data pixel:

- 1. Extract the TSPT-filtered time series data for each year
- 2. Identify growing seasons via sinusoidal curve fitting
- 3. Locate targeted data points within the growing season
- Calculate the NDVI data value and day of year for each phenological parameter of interest
- Compute cumulative integrals: 23 integral values accumulated over each 16day period within the NDVI time series per year
- 6. Generate BSQ (Band Sequential) generic binary files as output data products







Kas, Leton Y, Jiffy Tausch, ed. Edori I. Spa. 2006, Binuchez Y Meholmborg Langer Relationer beis Normaline Utilityrea Vagnadon factio den auf all priper and MDDB. 2006 Annoine Graphadar (Marine Relative), Databeto 11-13, 2006, Bin Frankeso, CA. Priperkov, CA. Princeton, Ca. Printeton, Ca. Princeton, Ca. Printeton, Ca. Princeton, Ca. P