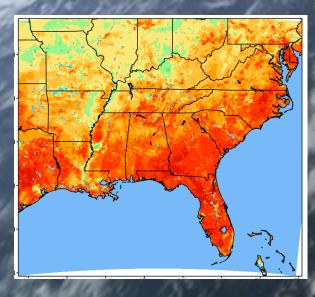
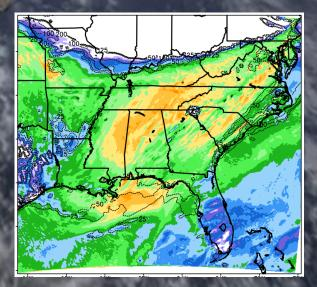
Improved NWP Forecasts from Soil Moisture Assimilation Results from SMOS, Plans for SMAP



Clay Blankenship Jonathan Case Bradley Zavodsky

NASA-MSFC SPORT



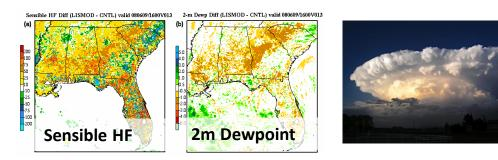
Overview and Motivation

Goal: Assimilate SMOS satellite retrievals of soil moisture into a land surface model

- Improve model depiction of soil moisture and related variables
 - Impacts include drought monitoring, situational awareness for flood forecasting, agriculture, public health



- Better numerical weather forecasts using coupled NWP/LSM
 - Available moisture affects humidity, sensible/latent heating, diurnal heating rate, and convection.




Short-term Prediction Research and Transition (SPoRT)

<u>Mission</u>: Transition unique NASA and NOAA observations and research capabilities to the operational weather community to improve short-term weather forecasts on a regional and local scale.

- Close collaboration with numerous WFOs and National Centers across the country
- SPoRT activities began in 2002, first products to AWIPS in 2003
- Co-funded by NOAA since 2009 through "proving ground" activities
- Proven paradigm for transition of research and experimental data to "operations"

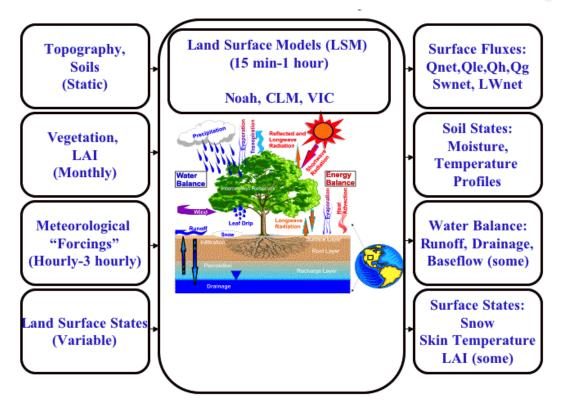
Benefit:

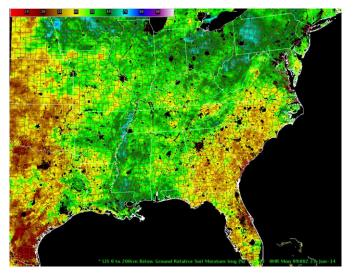
- Demonstrate capability of NASA and NOAA experimental products to weather applications and societal benefit
- Take satellite instruments with climate missions and apply data to solve shorter-term weather problems





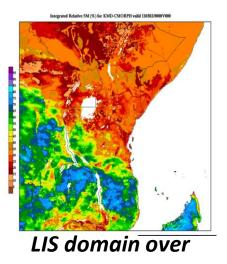
Land Information System (LIS)





SPoRT-LIS total column soil moisture displayed in AWIPS II

- Land Information System (LIS) from GSFC
 - Framework for running LSMs incorporating a wide variety of meteorological forcing data and land surface parameters
 - Includes data assimilation capability
- Experiments done in Noah 3.2 Land Surface Model (LSM) within LIS
- NASA SPoRT (Short-term prediction Research and Transition Center) maintains a near-real-time 3-km LIS run, shared with WFO's



East Africa

Soil Moisture Instruments

- L-band (1.4 GHz) radiometers (and radars) can be used to estimate soil moisture in the top layer (~5 cm) of soil
 - $\circ\,$ sees deeper in the soil
 - performs better in dense vegetation than higher frequency instruments
- Assimilating retrievals from Soil Moisture and Ocean Salinity (SMOS) satellite
- Preparing for assimilation of NASA Soil Moisture Active/Passive (SMAP) retrievals
 - combined (radar/radiometer) product available at a higher resolution (9 km)
 - SMAP Early Adopters team

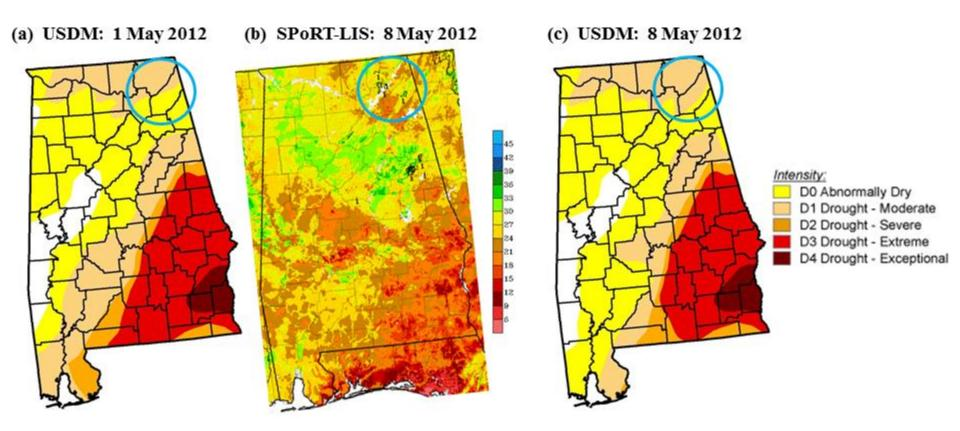




Name	AMSR-E	SMOS		SMAP	
Agency	NASA/JAX A	ESA	NASA		
Launch	2002	2009	Jan. 2015		
Orbit	Polar	Polar	Polar		
Sensor Type	Passive	Passive	Passive	Active	Combine d
Frequency	6.9 GHz (C-band)	1.4 GHz (L-band)	1.41 GHz	1.2 GHz	
Resolution	56 km	35-50 km	36 km	3 km	9 km
Accuracy	6 cm ³ /cm ³	4 cm ³ /cm ³	4 cm³/cm³	6 cm³/c m³	4 cm³/cm³

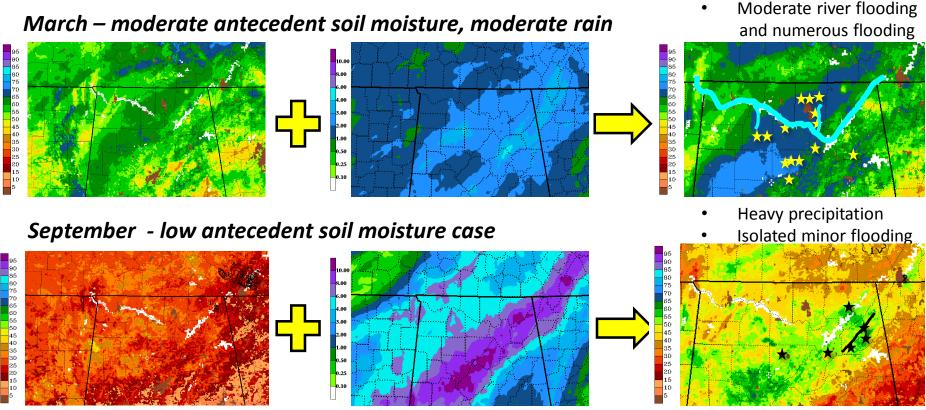
Applications: Drought Monitoring

10



- Soil moisture from SPoRT LIS has been used by NWS forecasters to refine drought indices on the county scale
- Soil moisture and GVF output from LIS could also be applied to situational awareness and forecasts of red flag warnings and potential for fires

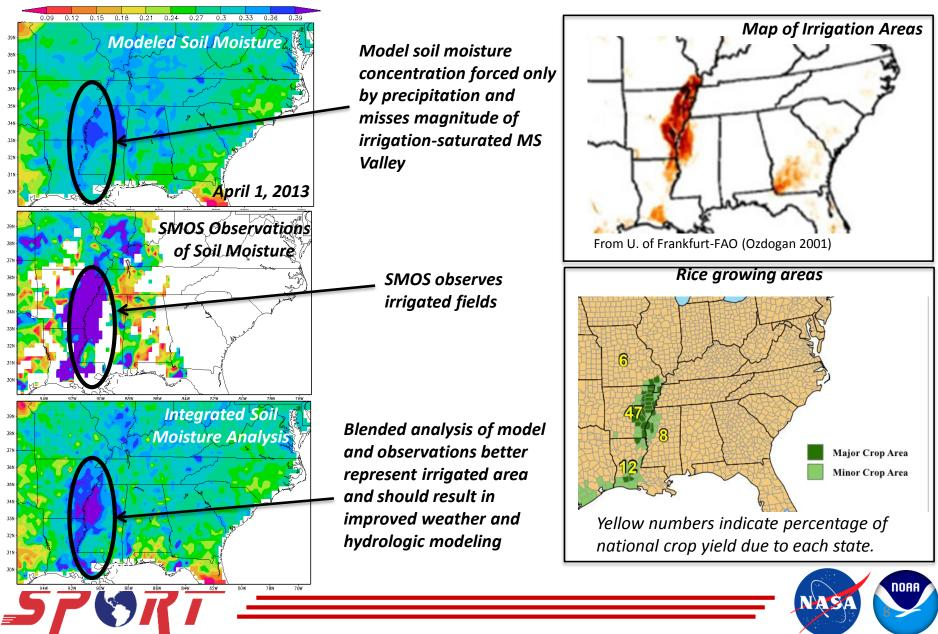
Applications: Flood Potential



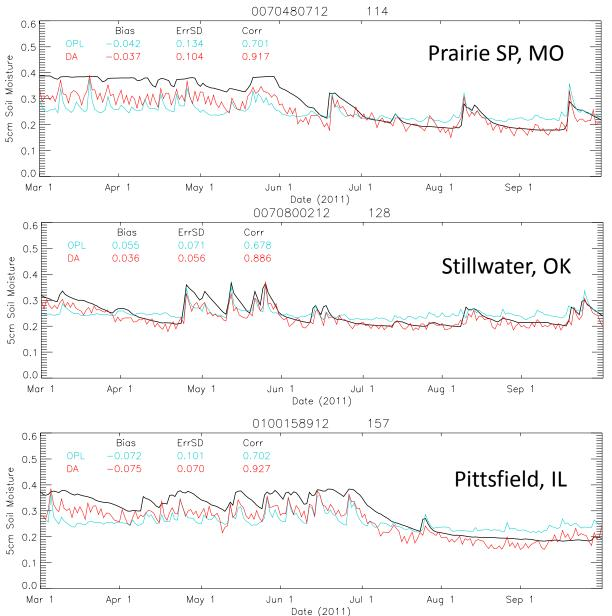
Contrasting antecedent soil moisture likely played a strong role in the different outcomes

Analysis of several events suggests typical moderate-heavy synoptic rainfall events over deep-layer relative soil moisture values exceeding 55-60% will lead to more substantial moderate or heavier flooding events

Example DA (rice irrigation)



SMOS DA Validation

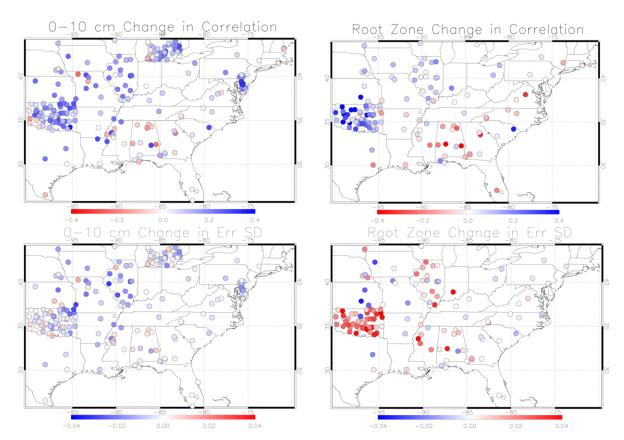


0-10 cm model soil moisture

Results from validation against soil moisture networks in US (North American Soil Moisture Database)

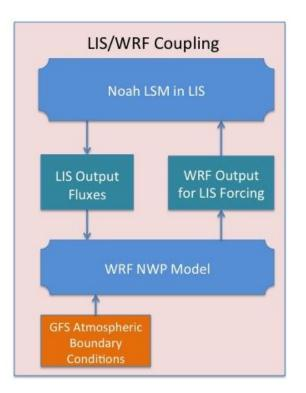
- Better correlations
- Improved dynamic range

SMOS DA Validation



	Near Surface (0-10 cm)			Root Zone (10-100 cm)		
	Bias	Err SD	Corr.	Bias	Err SD	Corr.
Control	3.6%	23.5%	0.47	4.0%	10.6%	0.61
SMOS DA	-0.5%	21.8%	0.57	10.6%	11.8%	0.67

WRF impact tests



1**7**7

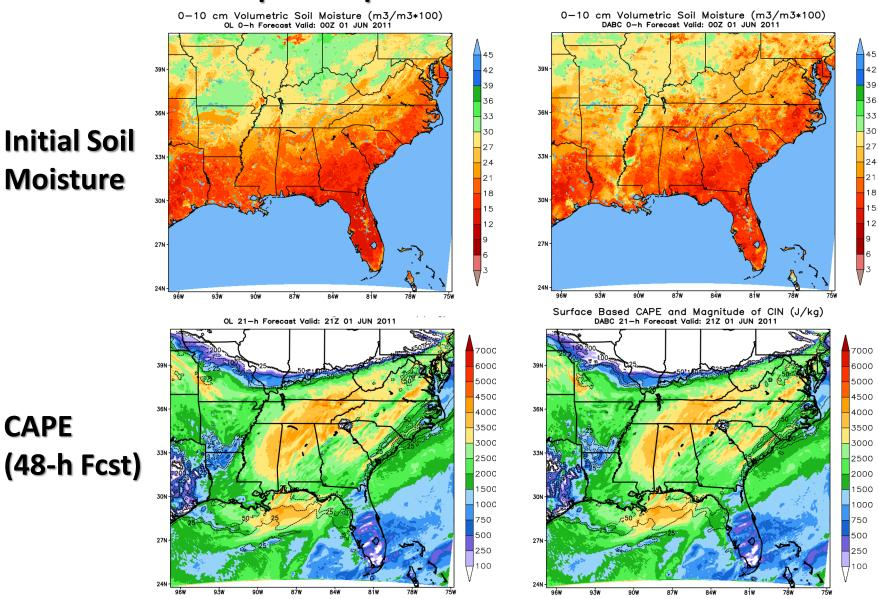
- Test impact of SMAP DA on coupled LIS-WRF runs
 - Verify NWP forecasts against surface obs, soundings, and precipitation analyses
 - Examine impact on significant events
- Applications
 - Weather: improved forecasts
 - Moisture
 - Diurnal heating
 - Convection
 - Regional climate modeling
 - Study impacts of changing land-use, precipitation patterns



SMOS NWP Impact Study

Open Loop

SMOS DA



Future Plans

- Assimilate SMAP L2 Active-Passive Retrieval (9-km) product
 - -Validate Soil Moisture Analyses
- Test impact on NWP using coupled LIS-WRF (NU-WRF)
 - -Validate against soundings and surface measurements
 - -Examine forecasts of convection for significant events
 - -US and international domains
- Implement SMAP DA in SPoRT near-real time LIS run
 - Improved resolution should provide a better representation of surface conditions
 - Will be shared with WFOs



