



# Detecting Super-thin Clouds with Polarized Sunlight (NASA Technology GSC-17392-1)

**Wenbo Sun**

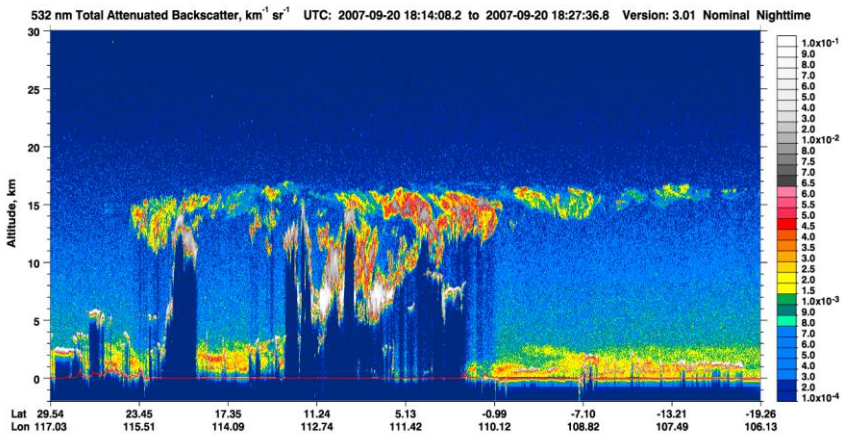
*Science Systems and Applications, Inc.*

*Mail Stop 420, NASA Langley Research Center, Hampton, VA23693, USA*

*[wenbo.sun-1@nasa.gov](mailto:wenbo.sun-1@nasa.gov)*

## Introduction

- Super-thin clouds from current satellite data.
- Why it is necessary to detect super-thin clouds.
- A novel algorithm to detect super-thin clouds.



Total attenuated backscatter at 532nm from CALIPSO lidar

**Historically, super-thin clouds cannot be detected by any passive instruments, including the  $1.38 \mu\text{m}$  channel technique.**

**Space-borne lidar can detect some of them, but still issues involved.**

**Passively detecting super-thin clouds is an impossible mission?**

- **CERES (MODIS) misses most of the super-thin clouds with  $\text{OD} < 0.3$ .**
- **25% of missing clouds are ice clouds with  $\text{OD} < 0.3$ .**
- **75% of missing clouds are water clouds with  $\text{OD} < 0.3$ .**
- not much chance for reliable detection.
- difficult to make a retrieval.

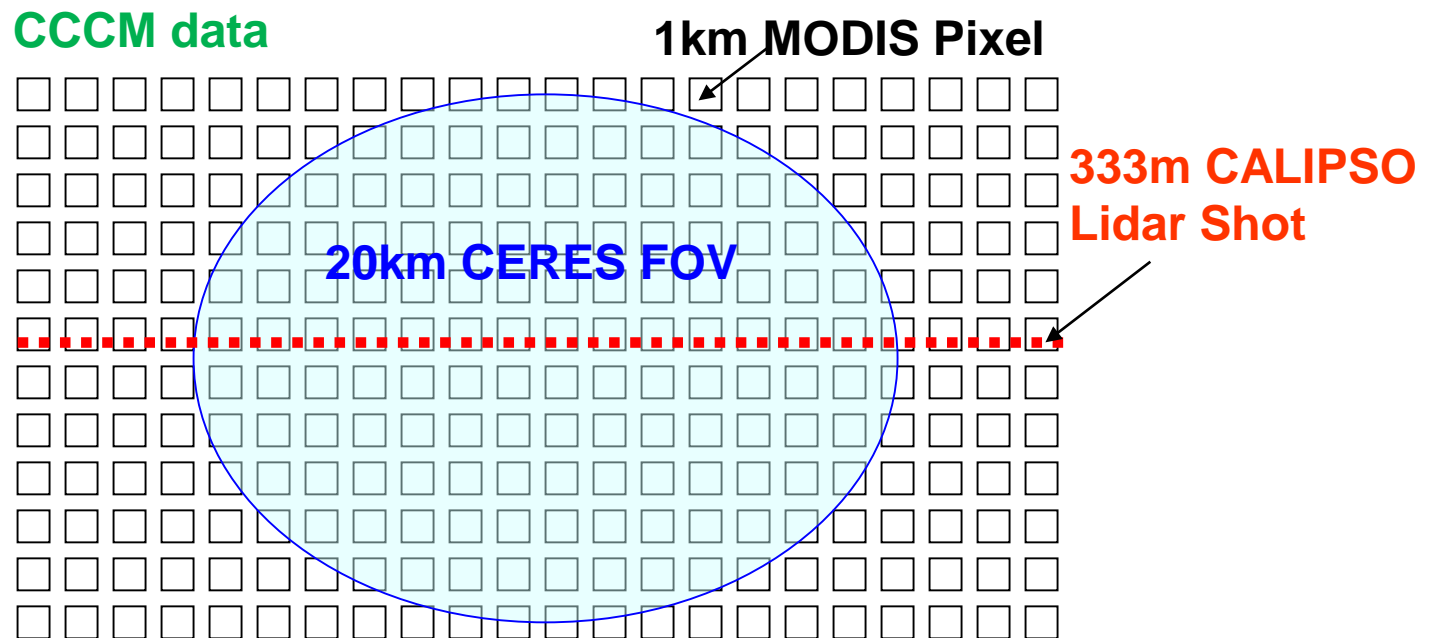
(Minnis et al., "Improvement of Passive Sensor Retrievals of Cloud Properties Using Surface and Satellite Lidar-Radar Datasets", 4th Pan-GCSS Meeting, Toulouse, France 2-6 June 2008.)

**Are things really so discouraged?**

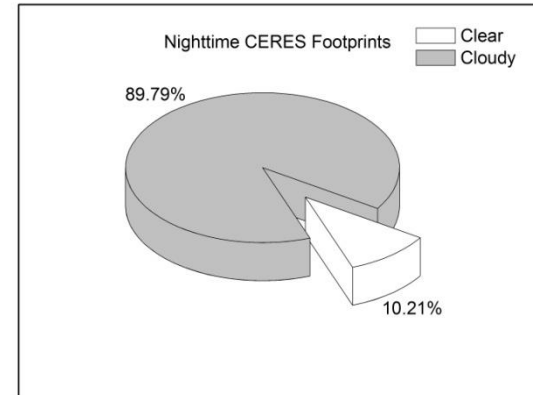
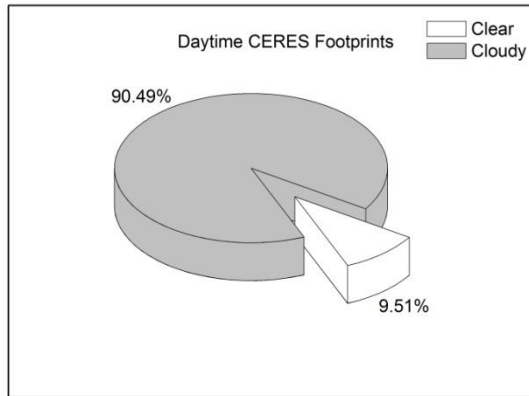
## Original Data Lead to Our Finding Super-thin Clouds

**AIRS data** – L3 daily  $1^\circ \times 1^\circ$  gridded standard retrieval product V5

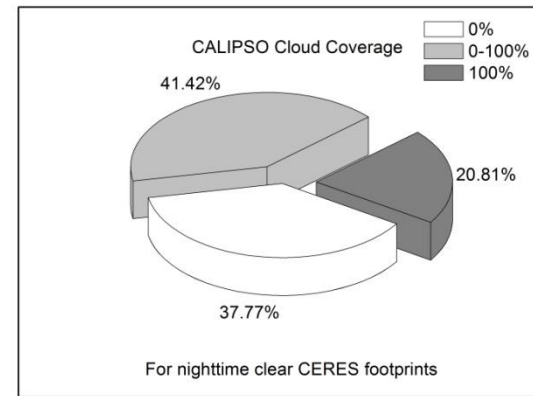
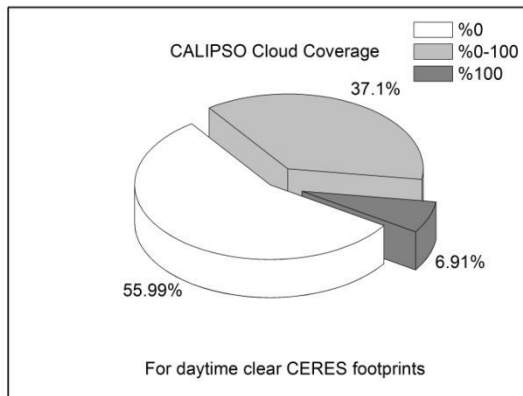
**CCCM data** – CERES, CALIPSO, MODIS, and MOA



- . Cloud coverage percentage is calculated using along-CALIPSO-track CALIPSO and MODIS data.
- . Radiation energy budget effect of super-thin clouds is estimated on CERES FOVs of MODIS clear and CALIPSO cloudy.

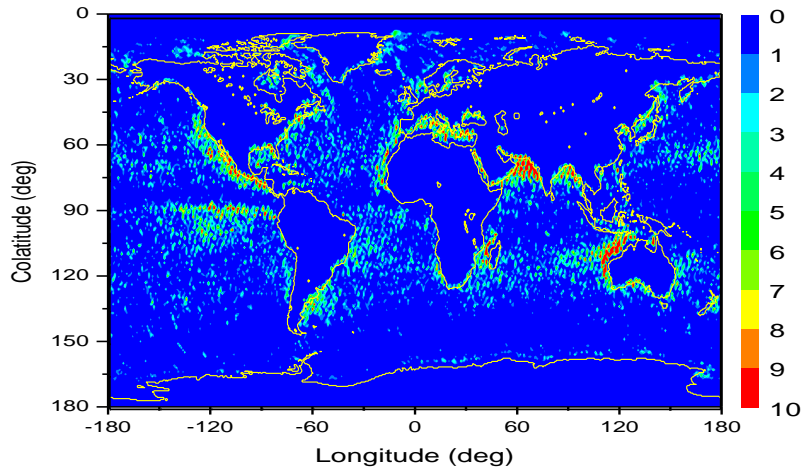


## MODIS-derived 12-month clear percentage of CERES FOVs

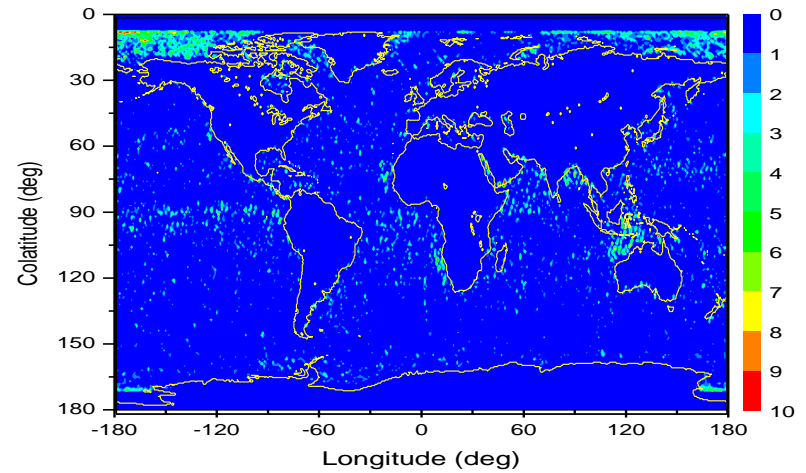


## CALIPSO-derived cloudy percentage in MODIS-clear CERES FOVs

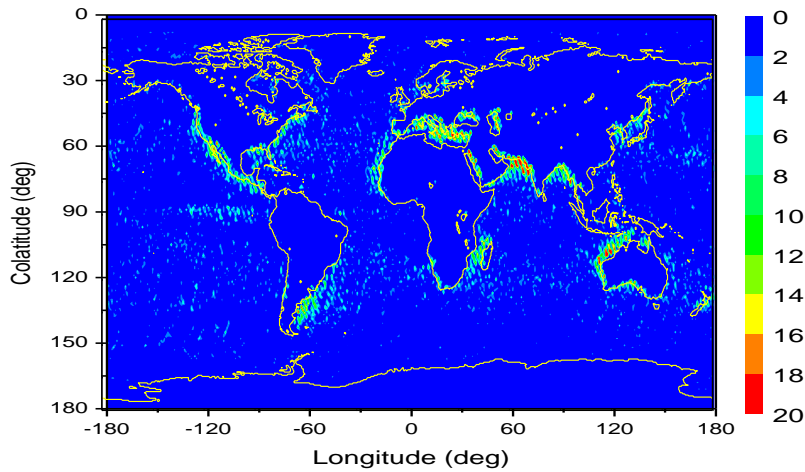
# 12-month CERES FOVs Sampling Distribution



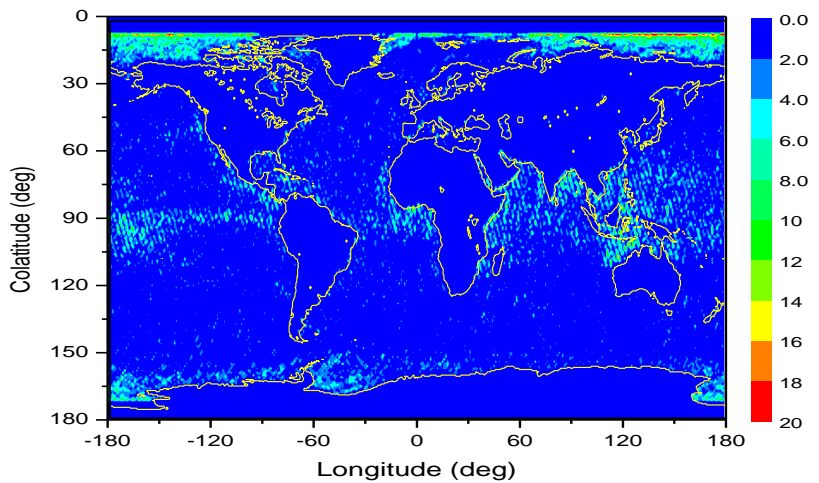
**Daytime** Purely Clear



**Daytime** Super-thin Clouds



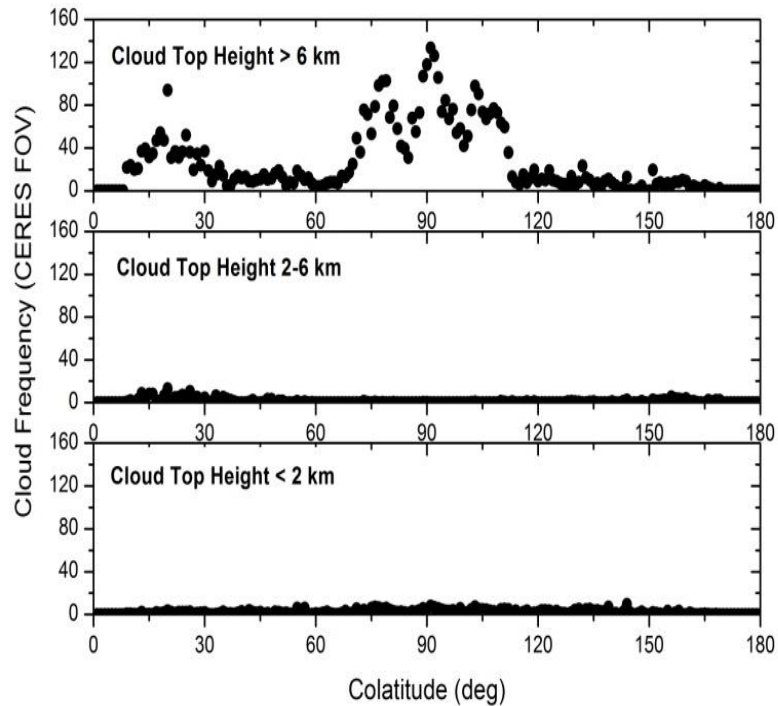
**Nighttime** Purely Clear



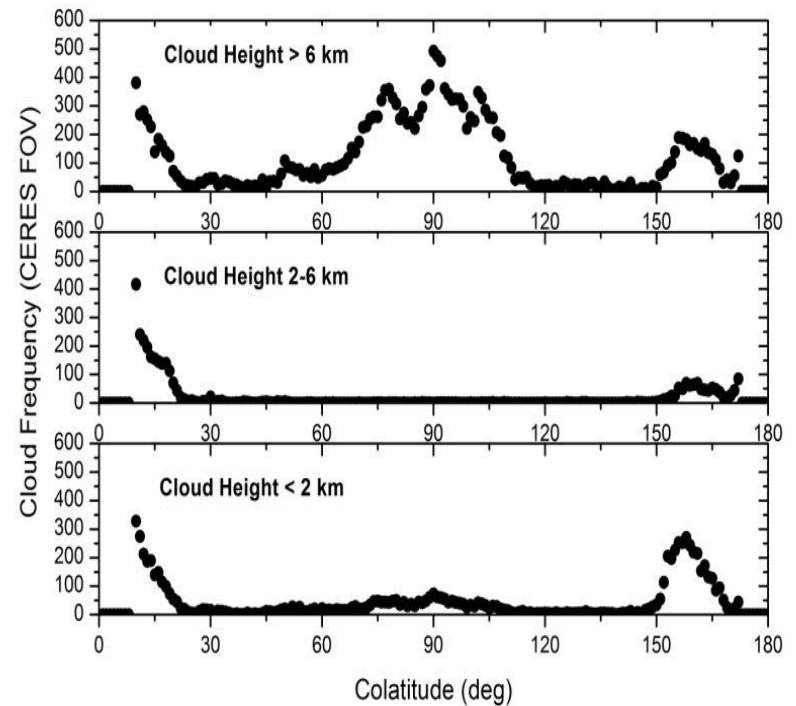
**Nighttime** Super-thin Clouds

## Zonal and Altitude Distribution of Super-thin Clouds

### Daytime

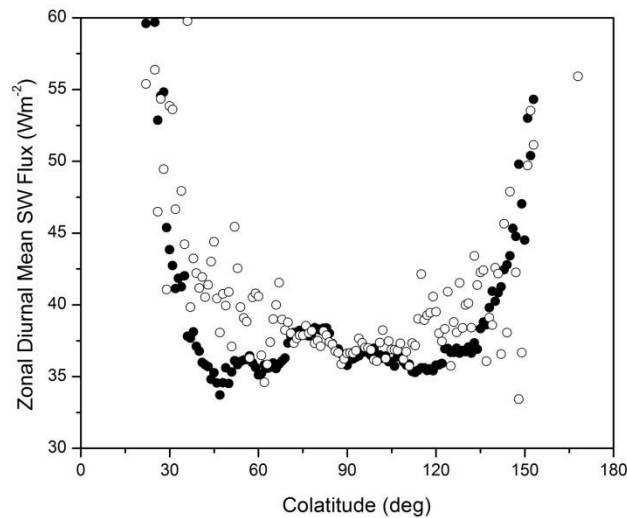
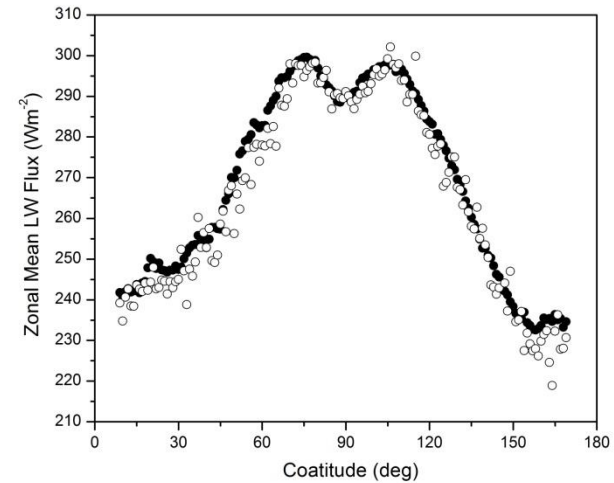
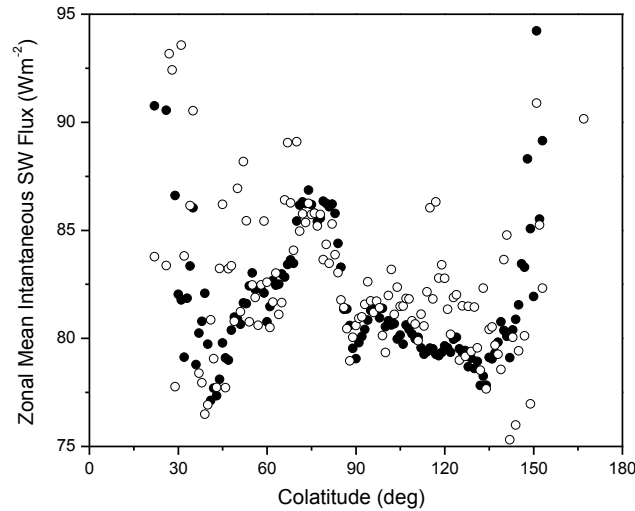


### Nighttime



**Zonal and altitude distribution of super-thin cloud occurrence frequency over oceans (in the unit of CERES FOV number)**

# Daytime Super-thin Clouds' Radiation Effect

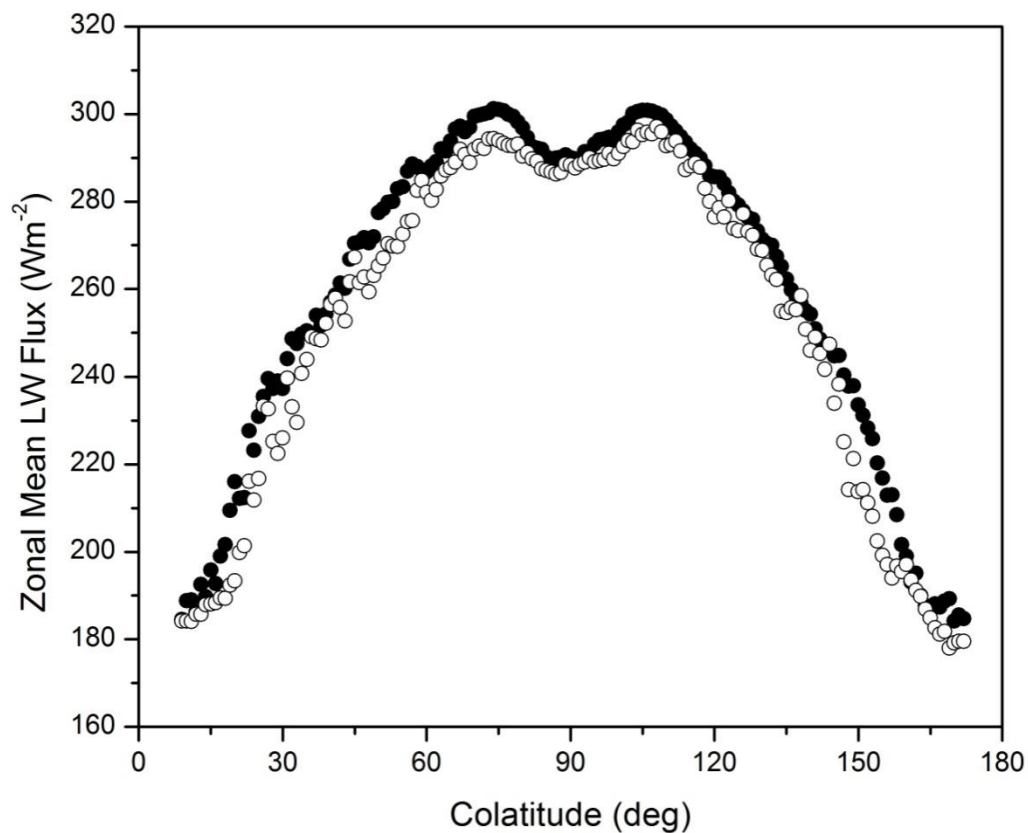


Instantaneous CERES SW flux is converted to diurnal 24-hour mean value by using previously made lookup tables from CERES TRMM processing-orbit data (Loeb & Manalo-Smith 2005).

**Super-thin clouds have  $\sim 2.5 \text{ Wm}^{-2}$  diurnal mean SW cooling effect.**



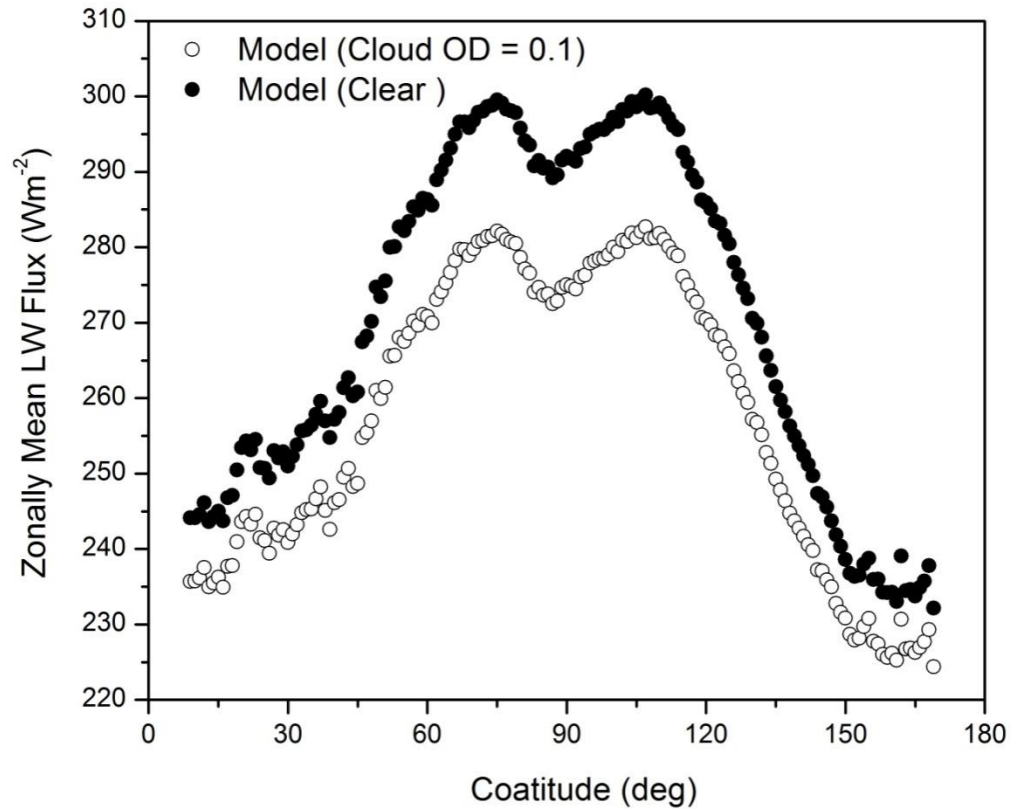
## Nighttime Clear-Sky and Super-thin Clouds' Radiation



Comparison of CERES outgoing LW flux for clear (filled circle) and super-thin clouds (open circle) cases

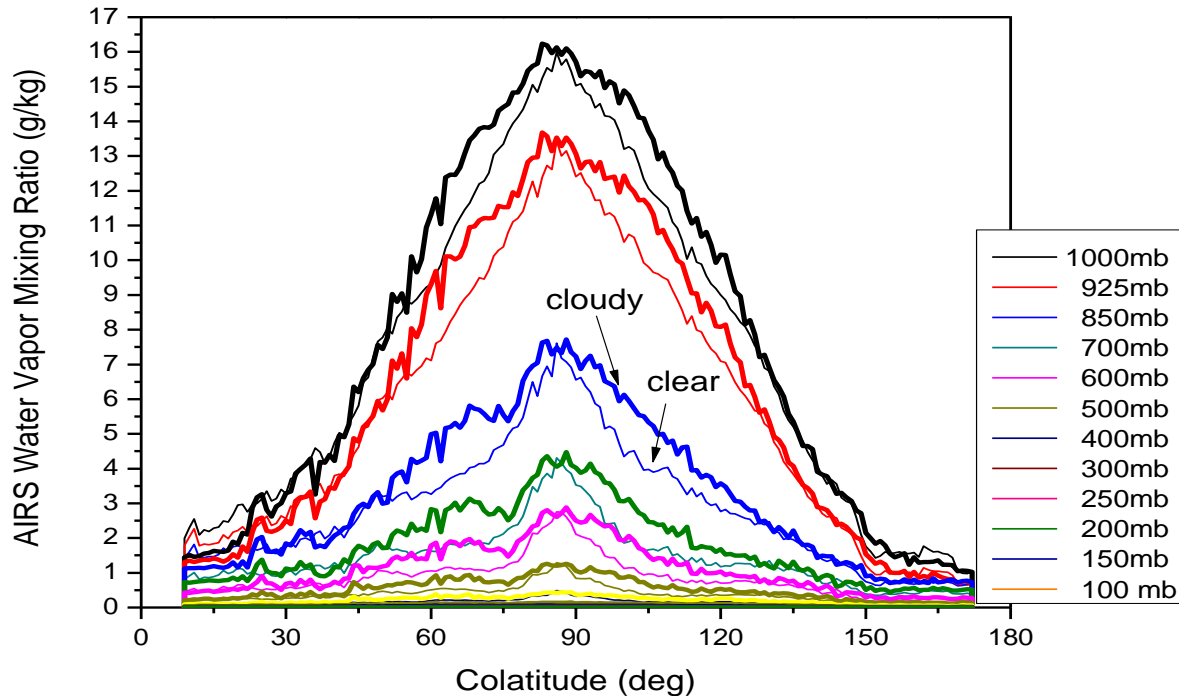


## Modeled Super-thin Clouds' Radiation Effect

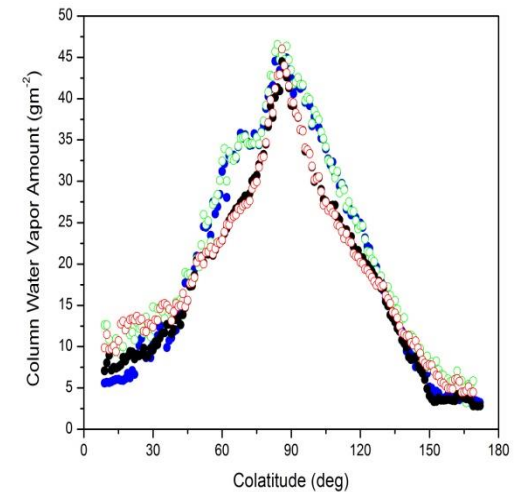


Comparison of modeled outgoing LW flux for clear (filled circle) and super-thin clouds (open circle) cases using atmospheric profiles of clear CERES FOVs.

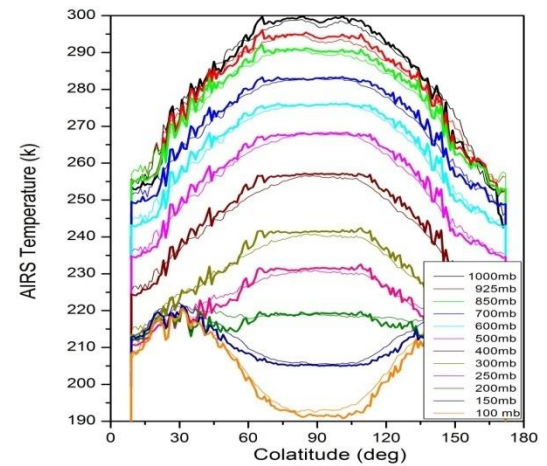
# Humidity and Temperature Difference between Clear and Super-thin Clouds Environment



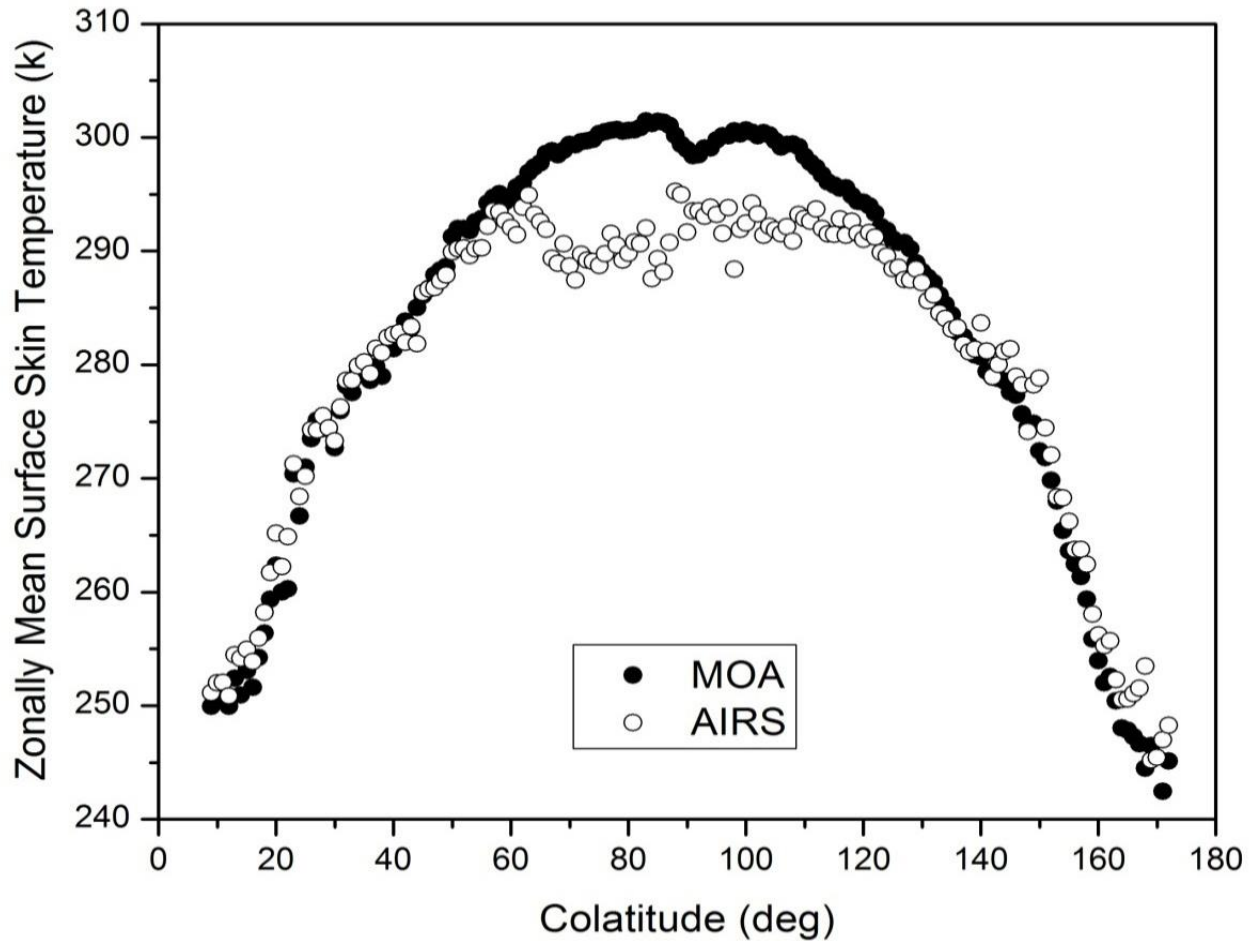
The CERES LW flux difference between clear and super-thin clouds FOVs could be a result of water vapor absorption. This makes the quantification of the super-thin clouds' effect on LW radiation difficult.



Daytime zonal mean instantaneous column water vapor amount from AMSR-E (filled circle) and AIRS (open circle) for clear (black and red) and super-thin clouds (blue and green) ocean

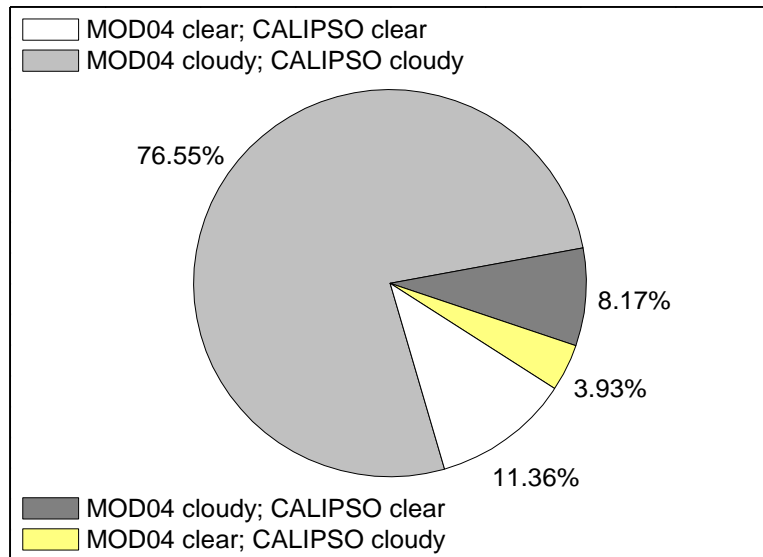


Daytime zonal mean instantaneous temperature profiles from AIRS for clear (thin curve) and super-thin clouds (thick curve) ocean

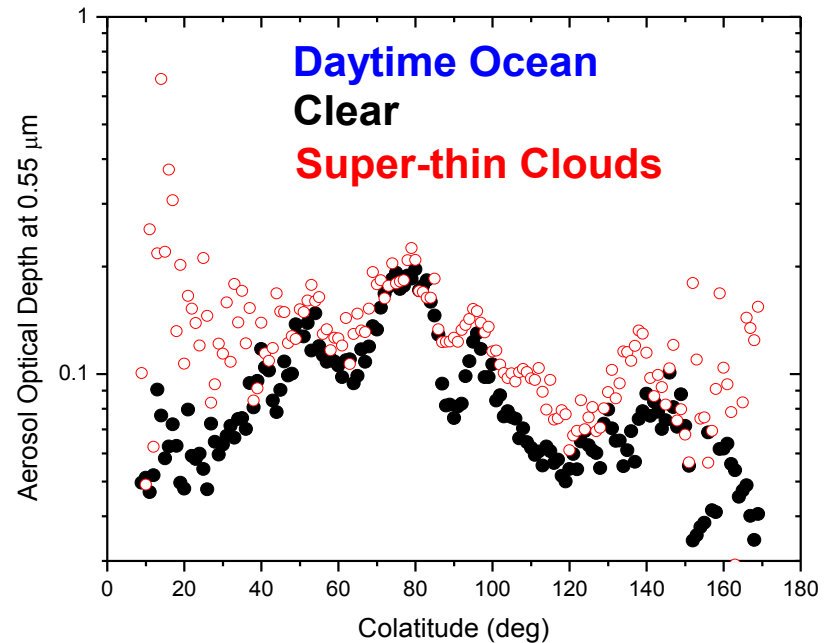


**Failed to detect super-thin clouds, NASA AIRS satellite measured SST is ~10K lower than actual values.**

## Effect of Super-thin Clouds on MODIS Aerosol Product

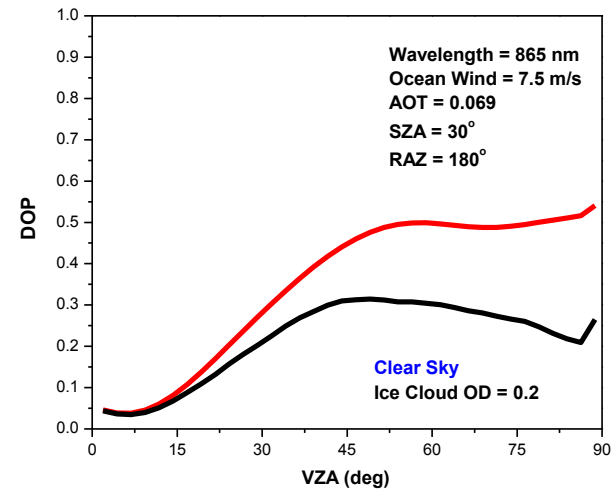
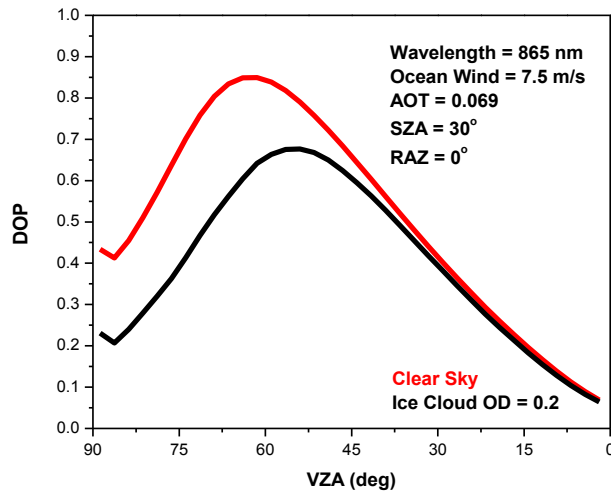
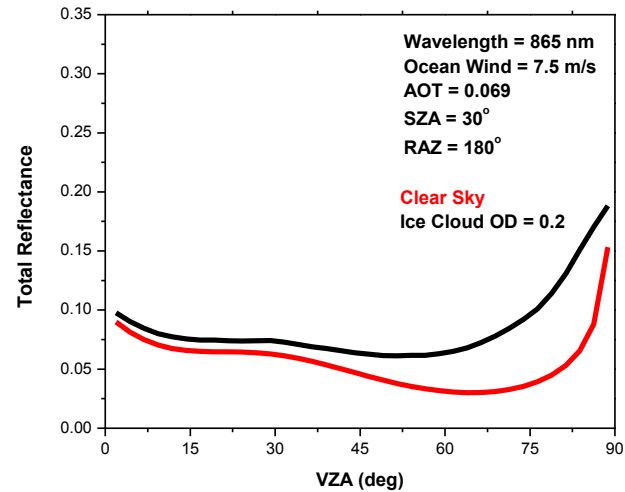
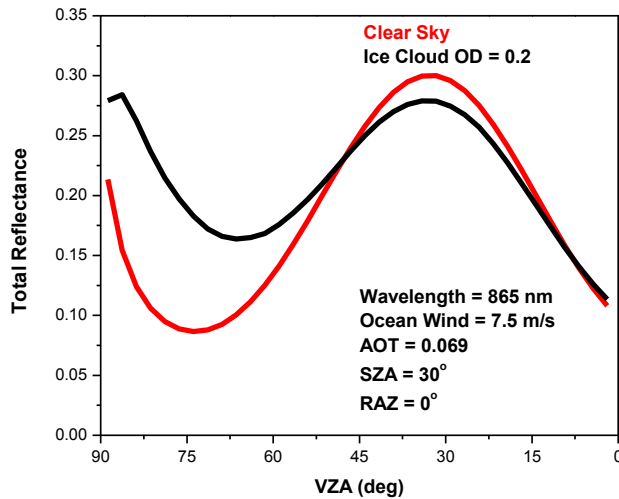


**Statistics of 1km x 1km areas with matched and unmatched cloud masks from CALIPSO and MOD04**



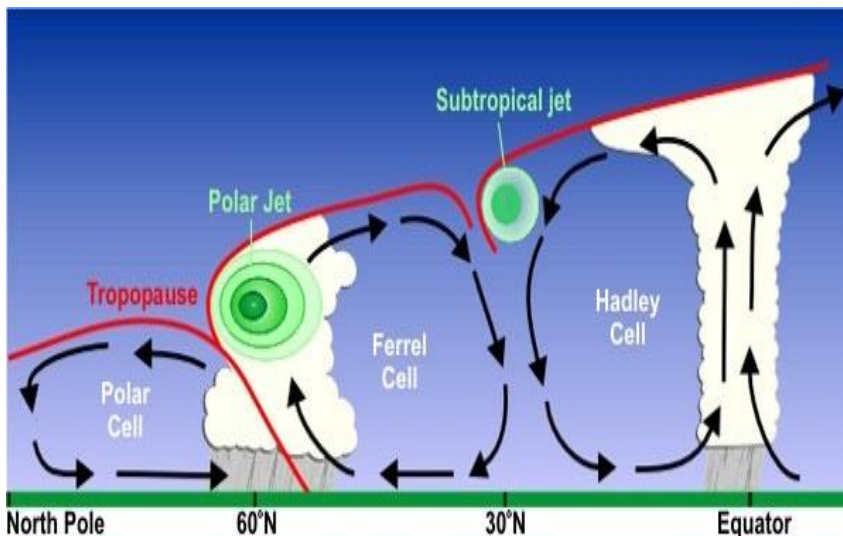
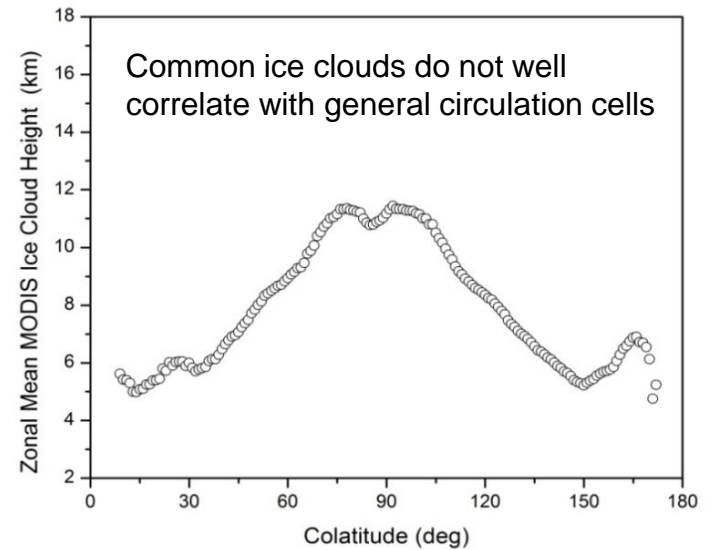
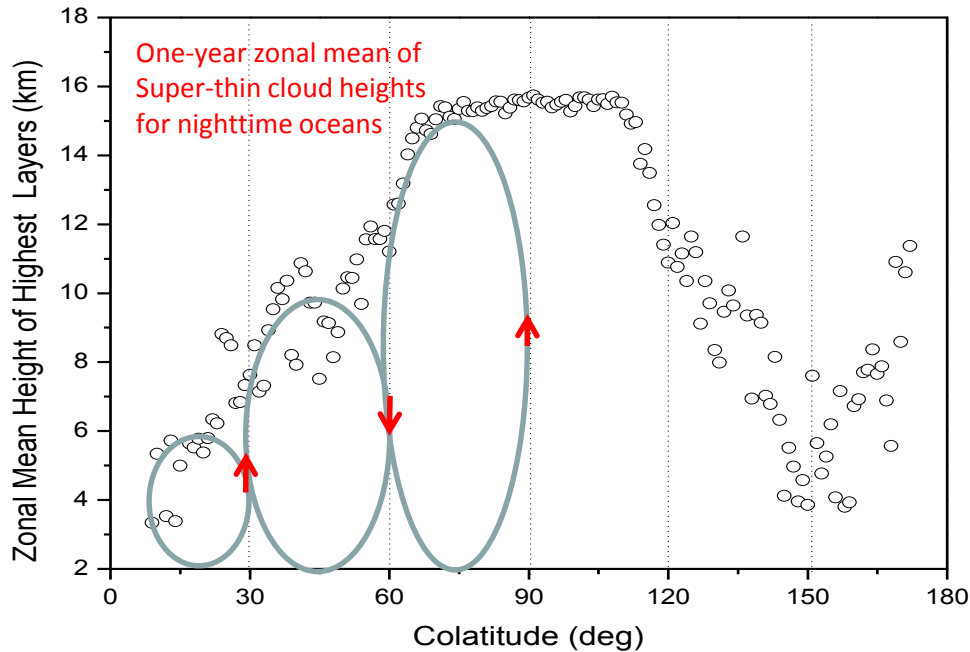
**Zonal mean MOD04 aerosol optical depth at 0.55 μm for daytime ocean**

# Effect of Super-thin Clouds on Polarized Radiance



Total reflectance and degree of polarization (DOP) at 865 nm for clear ocean and for ocean with super-thin ice cloud of optical depth (OD) = 0.2 from the ADRTM (Sun and Lukashin 2013; Sun et al. 2015).

## Super-thin Clouds Correlate with General Circulations

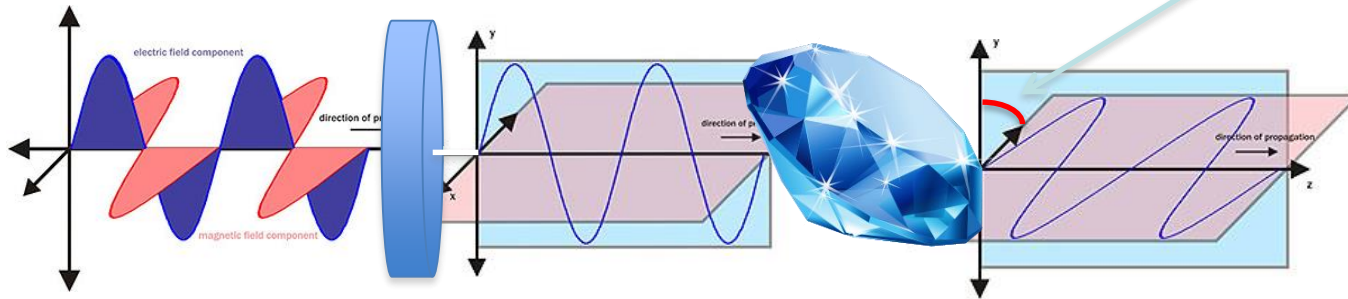


**The extent of Hadley cell is a critical metric of climate change.**

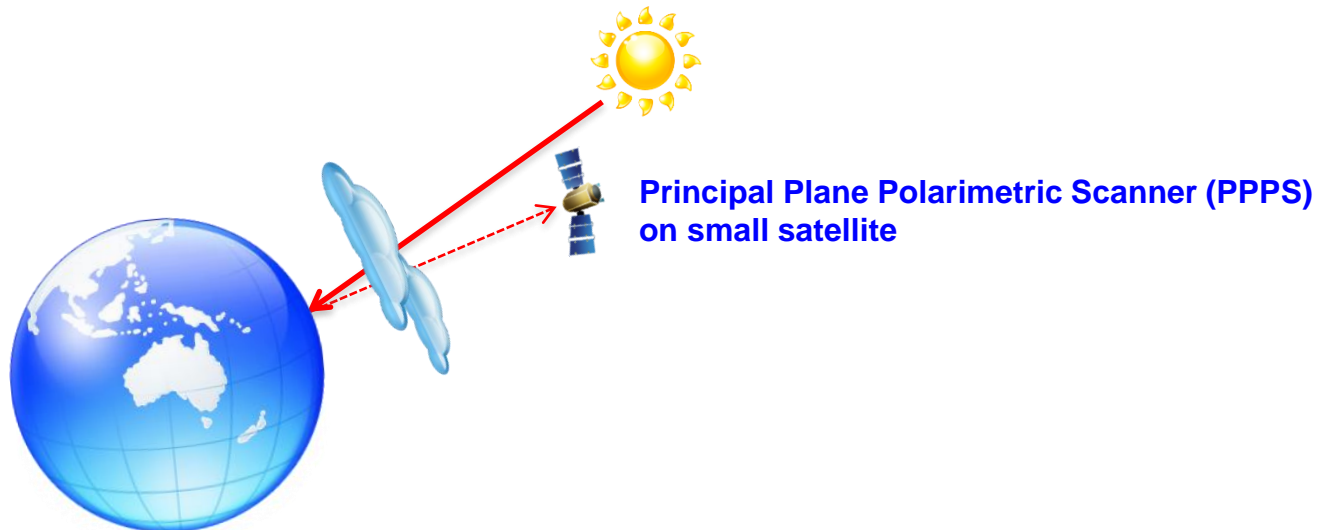
**Super-thin clouds provide a novel way for satellite remote sensing of Hadley cell.**

# A new concept to detect super-thin clouds

**Transmitted light's angle of linear polarization (AOLP) tells the target is quartz or diamond**



To detect super-thin clouds, we use a similar principle, except that our polarizer is Earth surface and atmosphere, our target is atmosphere.





# Observation and modeling of reflected solar polarization

Any arbitrarily polarized incoherent radiation can be represented by the linear sum of an unpolarized part and a 100% polarized part as

$$I_{pol} = \sqrt{Q^2 + U^2 + V^2} = DOP \cdot I$$

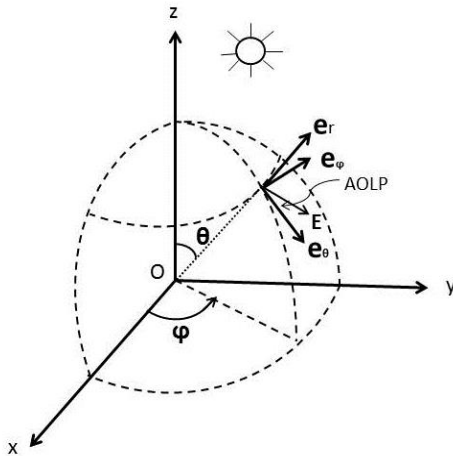
$$I_{unpol} = I - \sqrt{Q^2 + U^2 + V^2} = (1 - DOP) \cdot I$$

$$DOP = \frac{\sqrt{Q^2 + U^2 + V^2}}{I} = I_{pol} / I$$

$$\tan(2AOLP) = \frac{U}{Q}$$

An airborne or space-borne polarimeter can measure Stokes parameters  $I$ ,  $Q$ ,  $U$ , and  $V$ .

The adding-doubling radiative transfer model (ADRTM) can model  $I$ ,  $Q$ ,  $U$ , and  $V$ .



# The adding-doubling radiative transfer model (ADRTM)

## 1. ADRTM:

This can calculate full Stokes parameters ( $I$ ,  $Q$ ,  $U$ ,  $V$ ).

## 2. Atmospheric profiles:

Any atmosphere profile.

## 3. Spectral gas absorption:

Line-by-Line and  $k$ -distribution plus ozone cross-section table.

## 4. Molecular scattering:

Rayleigh with depolarization factor.

## 5. Particulate absorption and scattering:

Mie for water clouds (Gamma size distribution);

DDA, PML/UPML FDTD for fine-mode aerosols;

CPML PSTD code is developed for coarse-mode aerosols;

FDTD, PSTD, and GOM for ice clouds are being considered...

## 6. Surface reflection model:

Empirical model for desert/bare land surface.

Lambert surface for other land scene type now.

More practical model for land is being considered with PARASOL data...

Cox & Munk with/without Gram-Charlier expansion plus foam for ocean;

Wave shadowing effect is integrated in the ocean surface model;

Lambert model for water-leaving radiance from ocean water volume.

More practical model for water-leaving radiance is being considered...

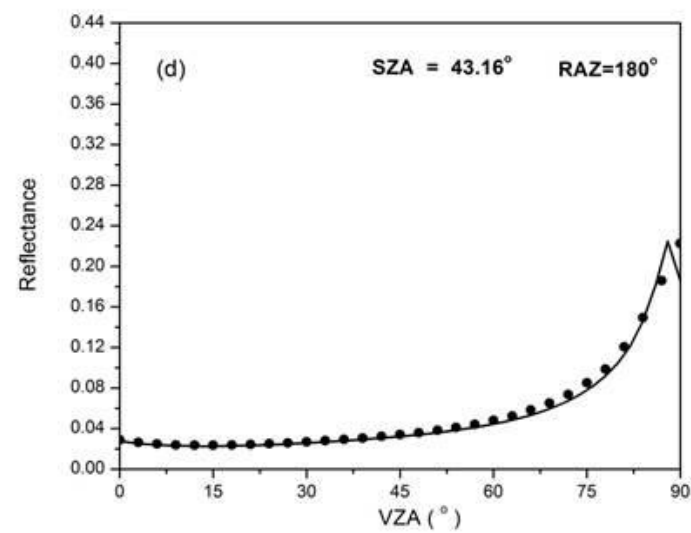
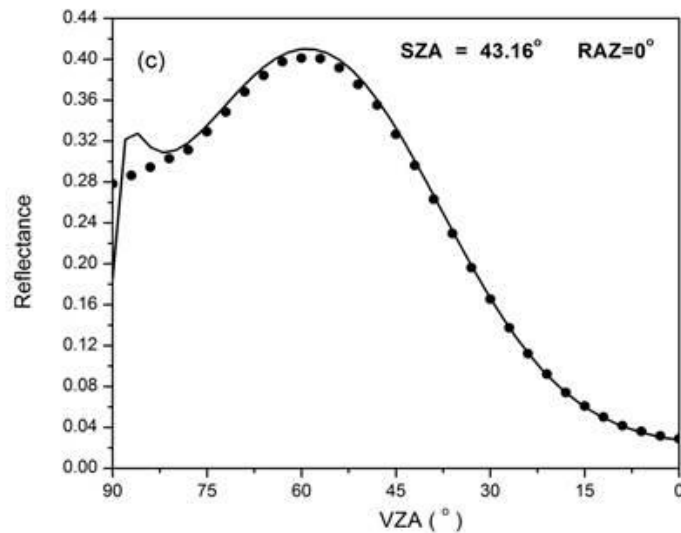
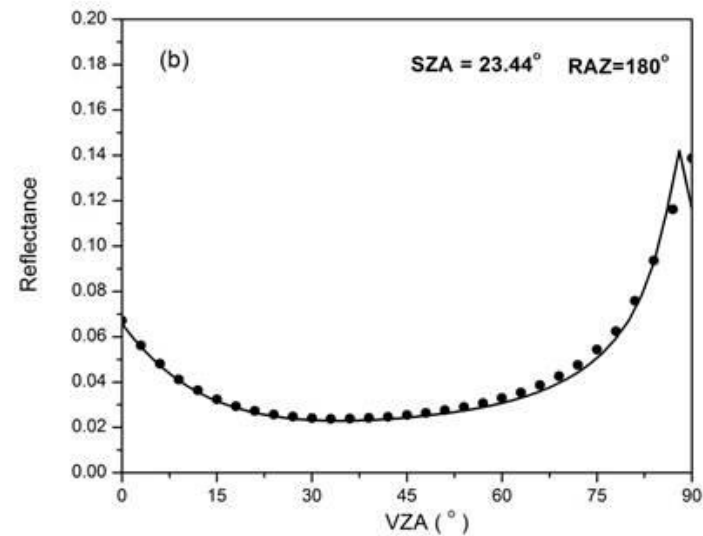
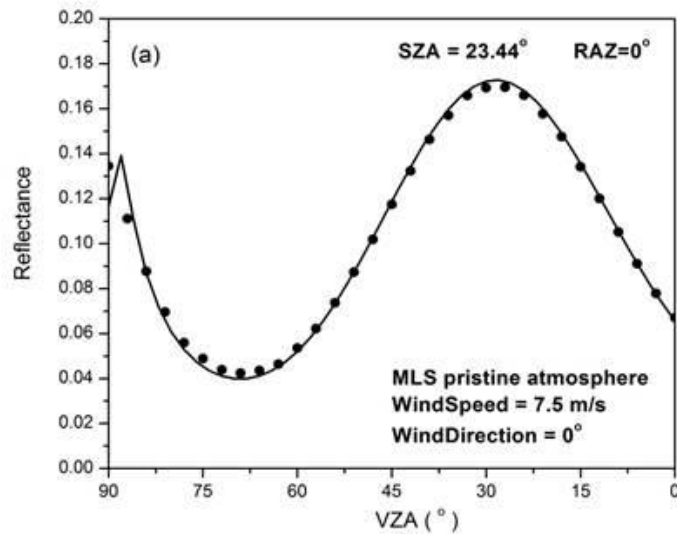
## 7. Output:

polarization parameters are mapped to uniform angular grids.

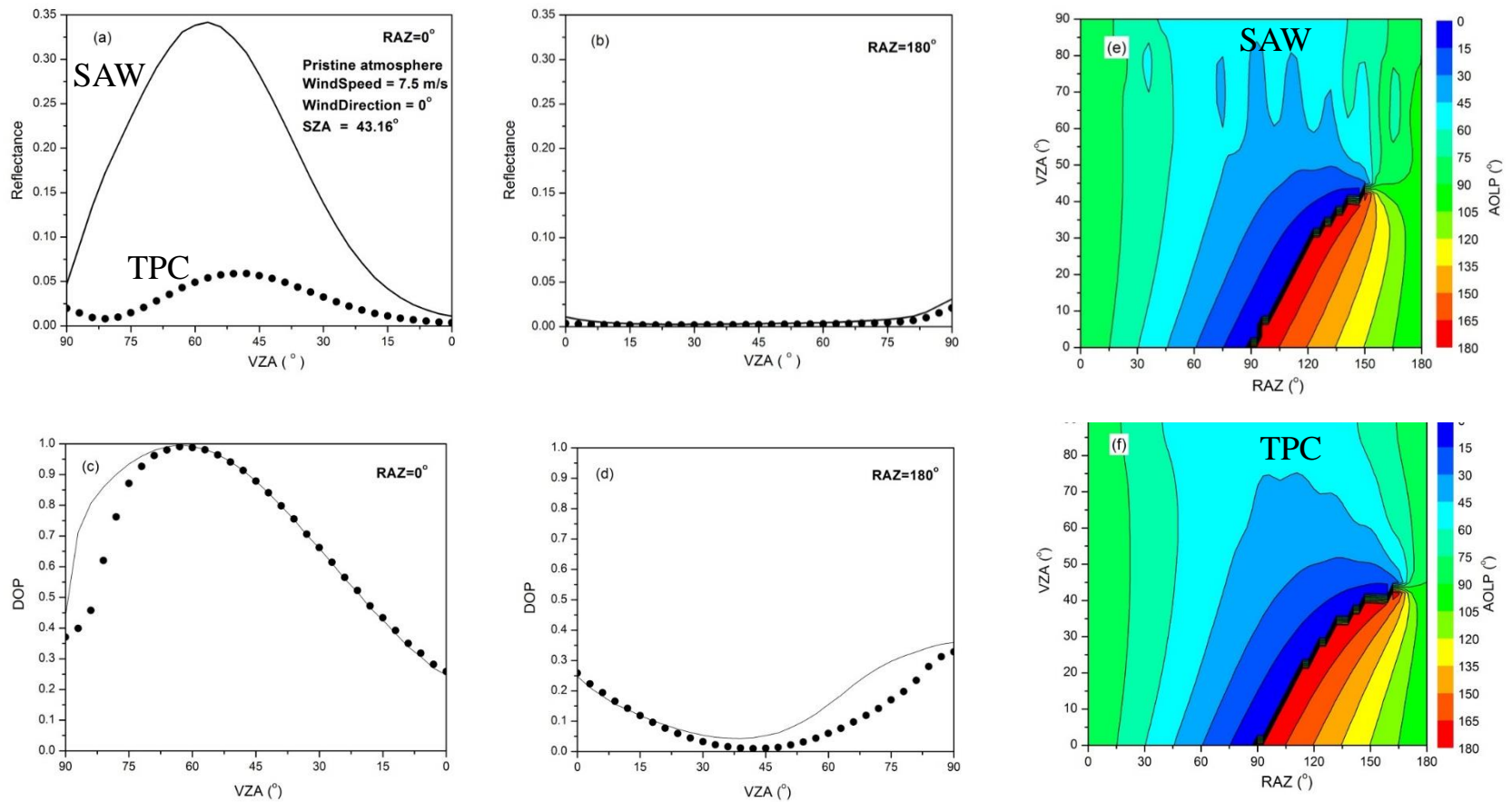
## 8. Goal:

PDMs of whole CLARREO solar spectra for all major scene types ...

# Comparison of reflectance at 670 nm from DISORT (solid curves) and ADRTM (black dots)

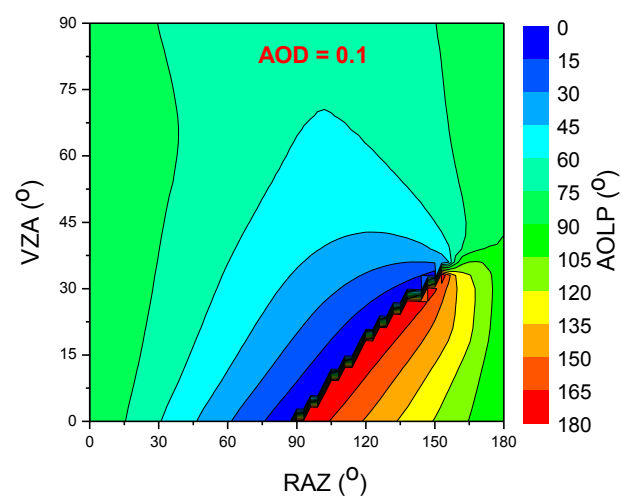
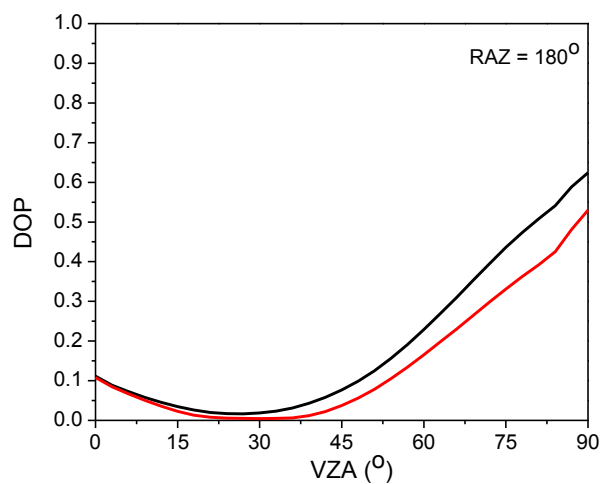
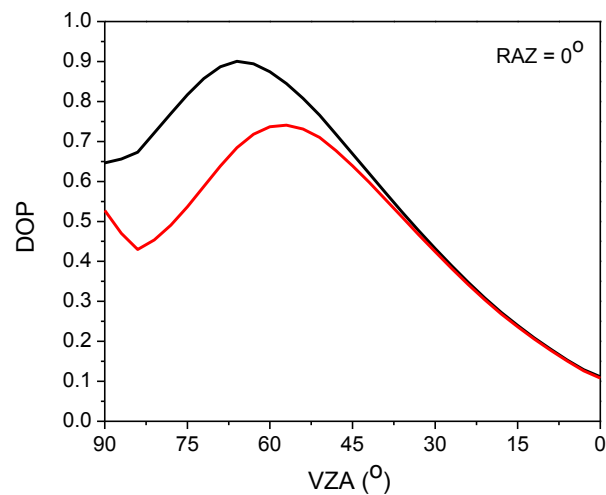
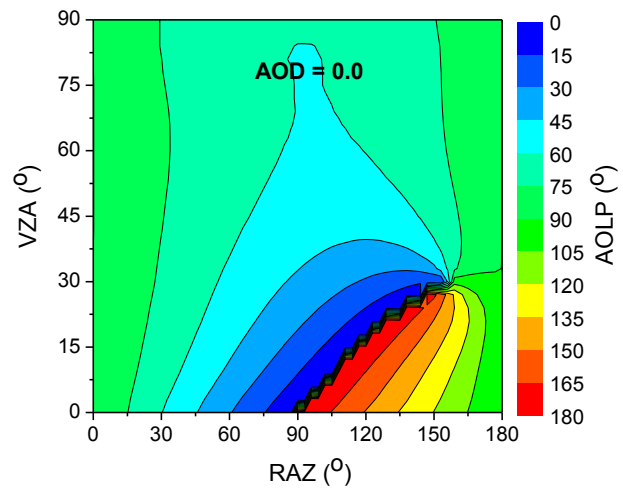
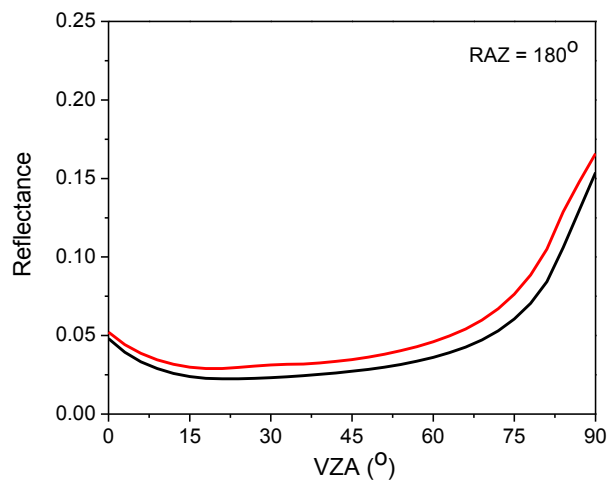
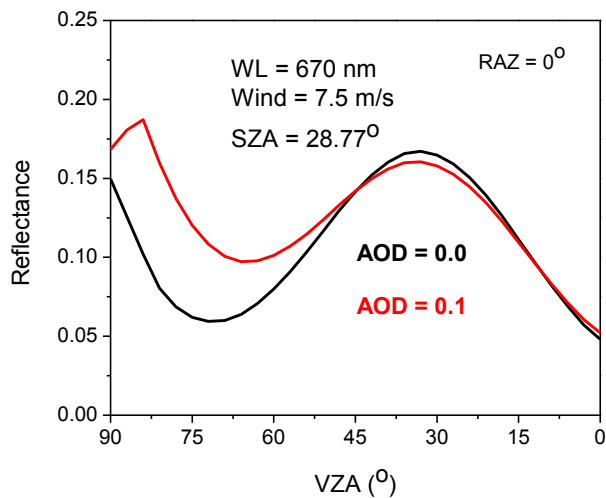


# Atmospheric absorption has little effect on reflected solar light's polarization direction

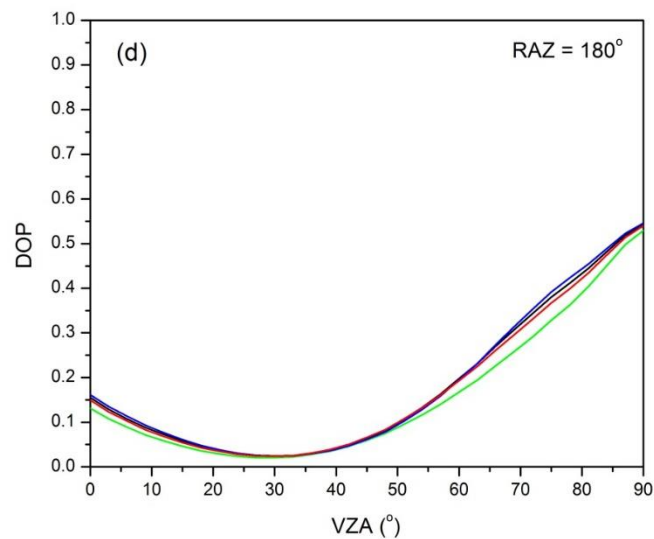
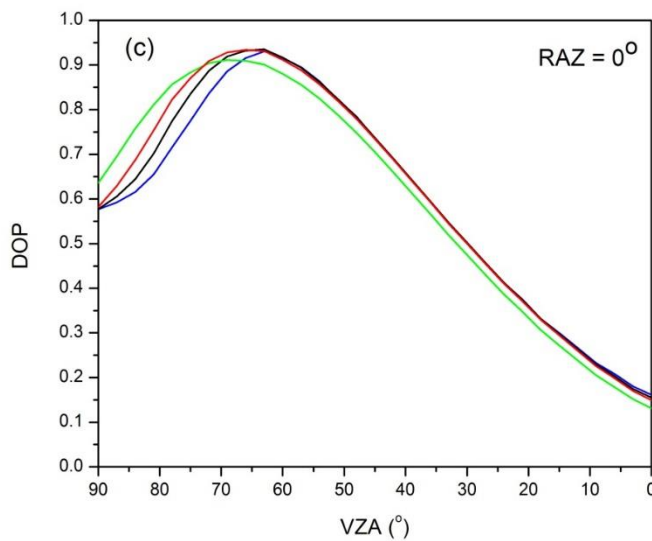
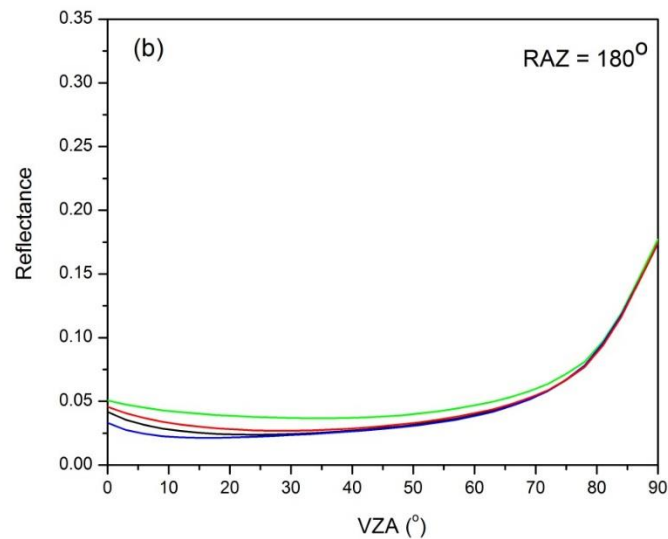
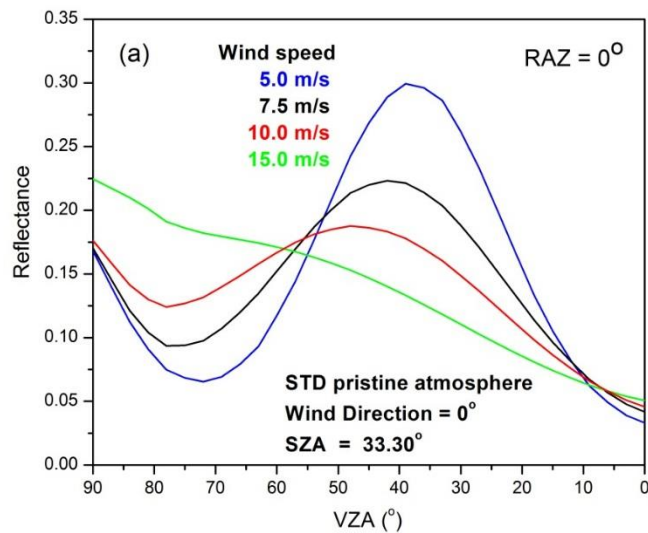


At wavelength = 1200 nm. Subarctic winter (SAW) and Tropical (TPC) atmosphere.

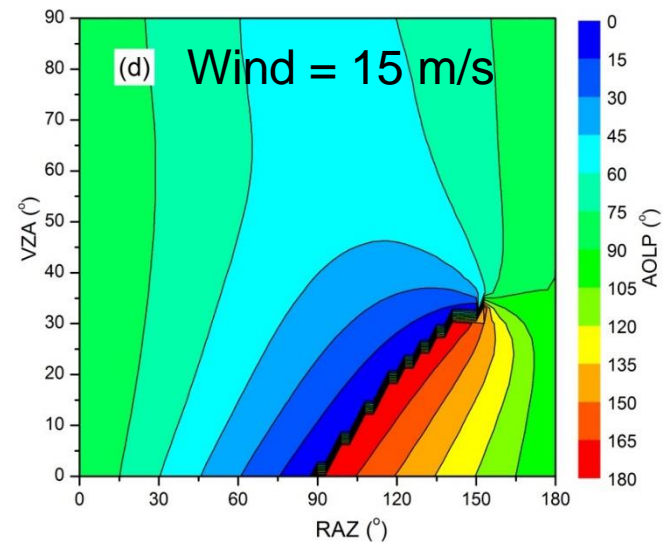
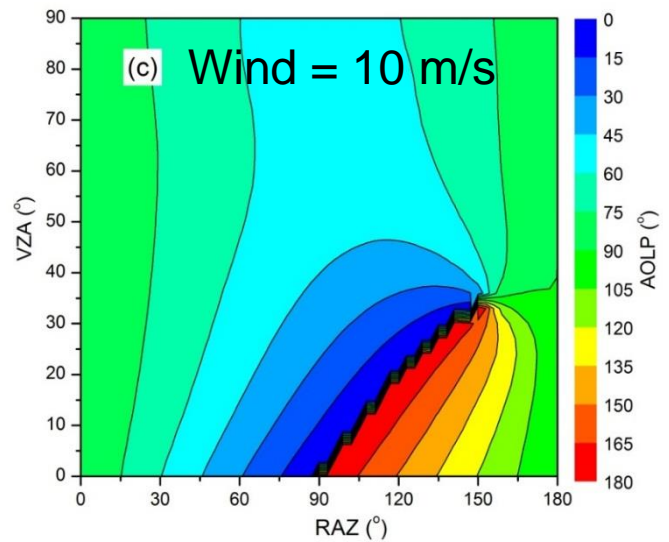
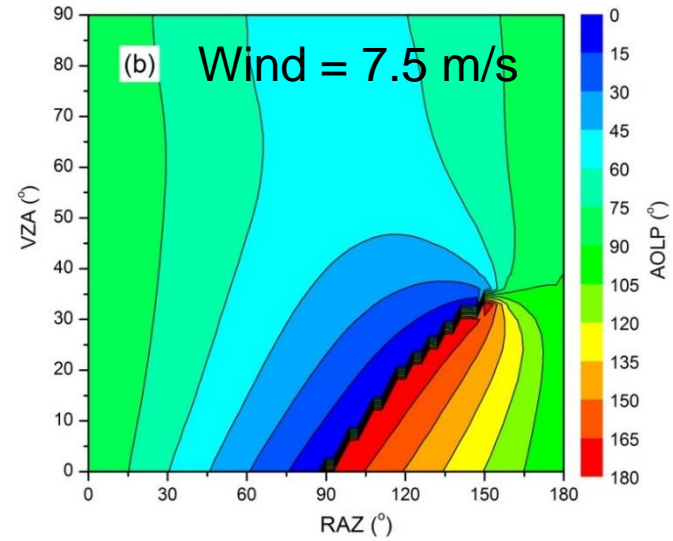
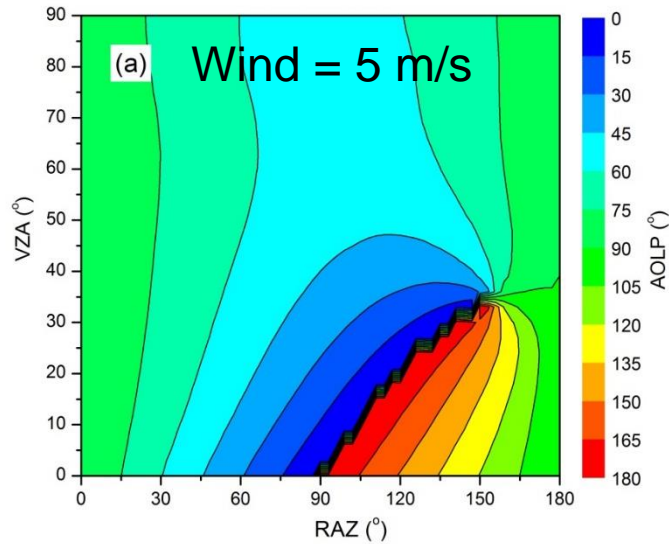
# Aerosol effect on reflected solar light



# Modeled clear ocean reflectance and degree of polarization (DOP) at 670 nm



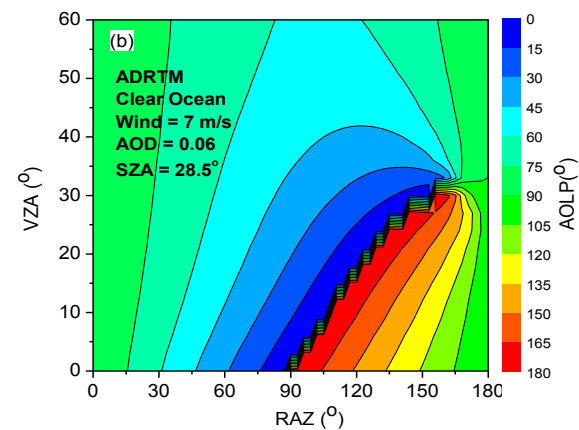
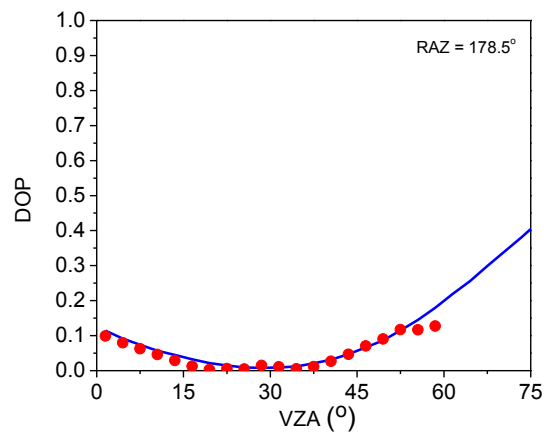
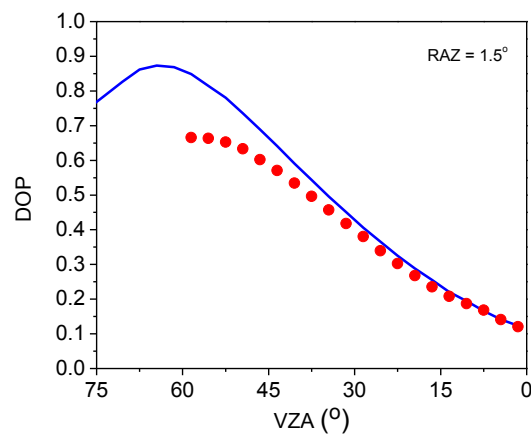
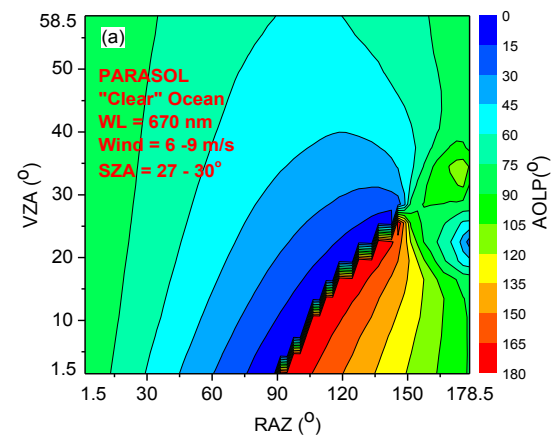
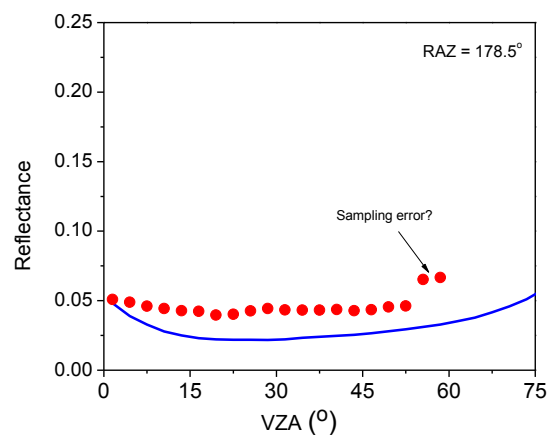
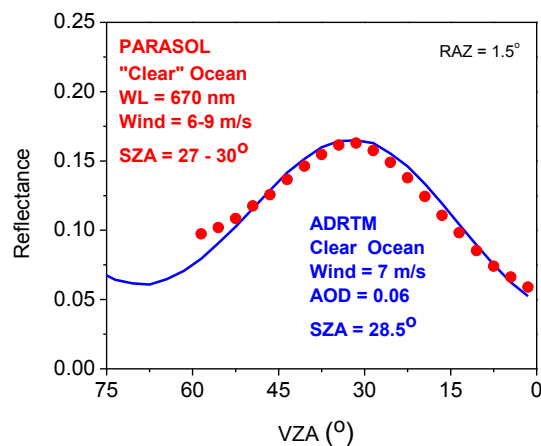
# Ocean surface roughness has little effect on reflected solar light's polarization direction



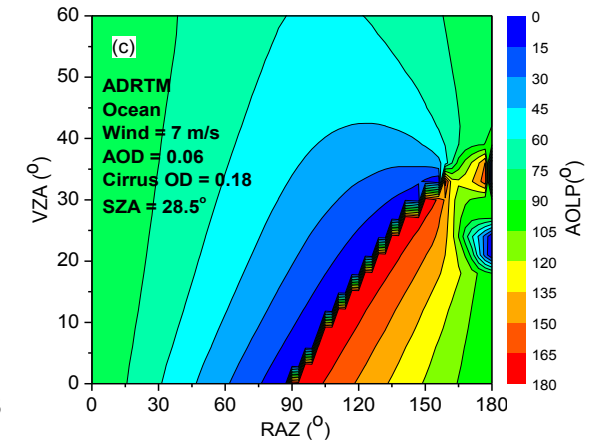
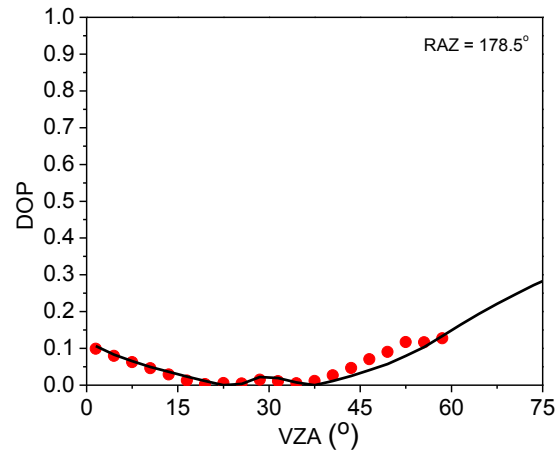
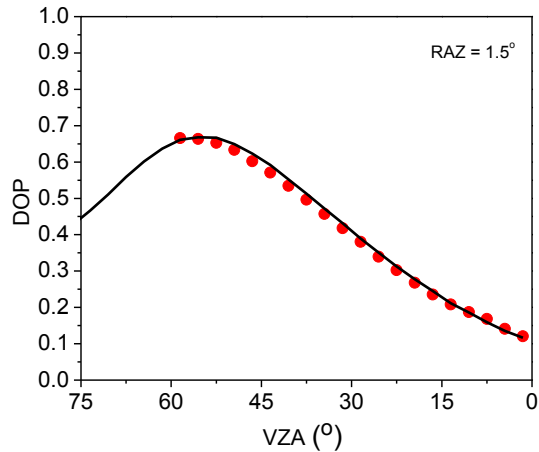
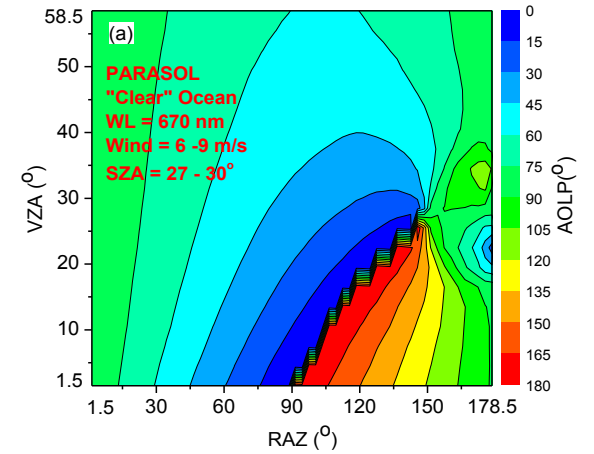
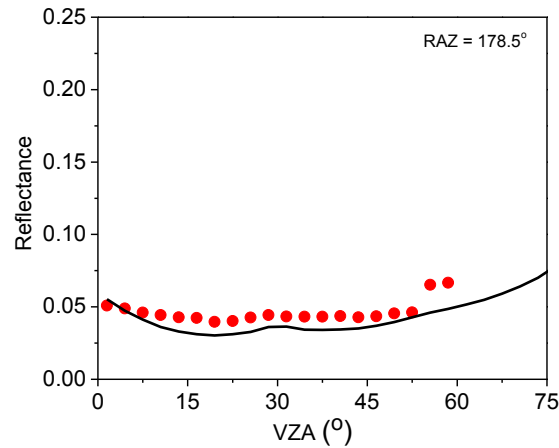
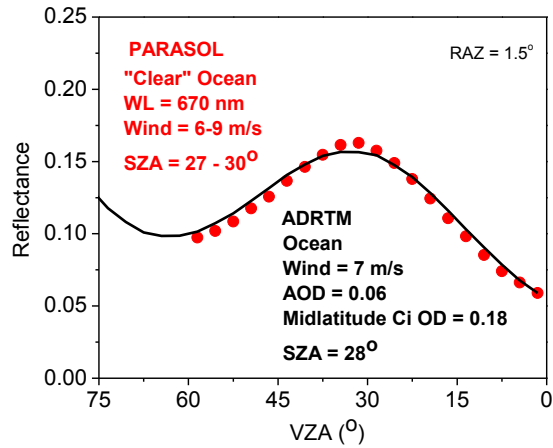


# Comparison of ADRTM results with PARASOL data

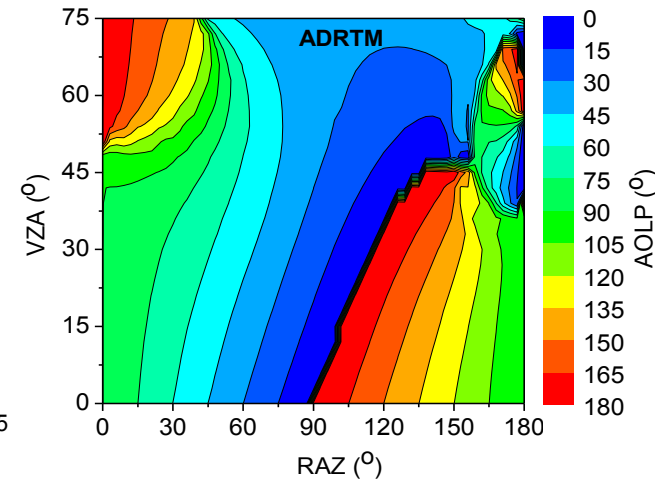
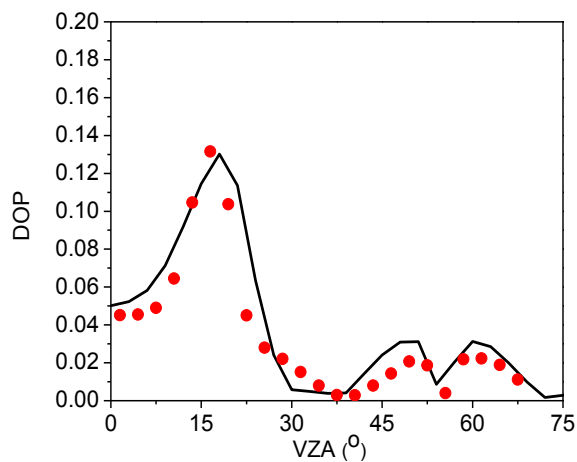
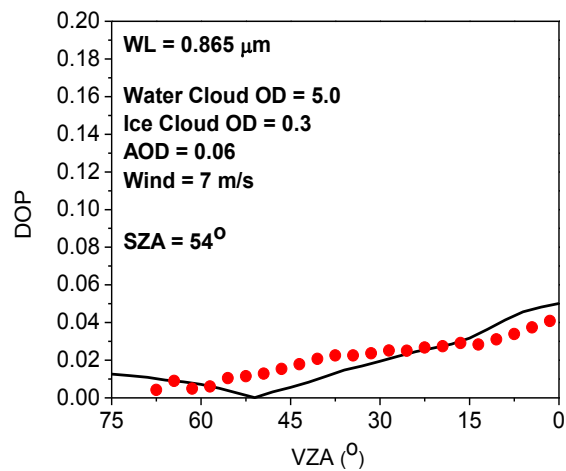
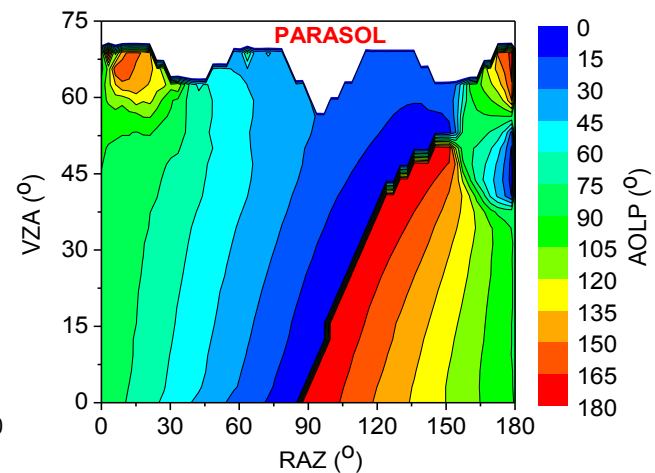
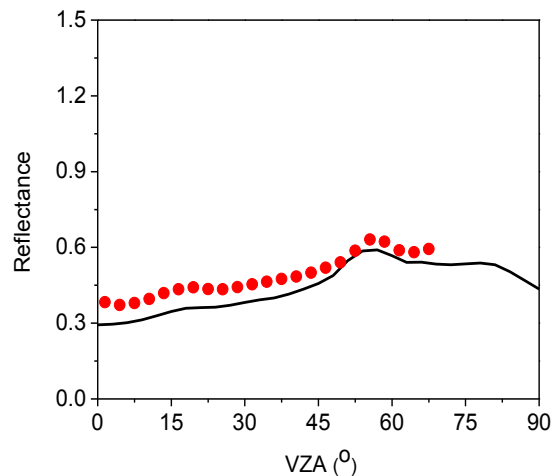
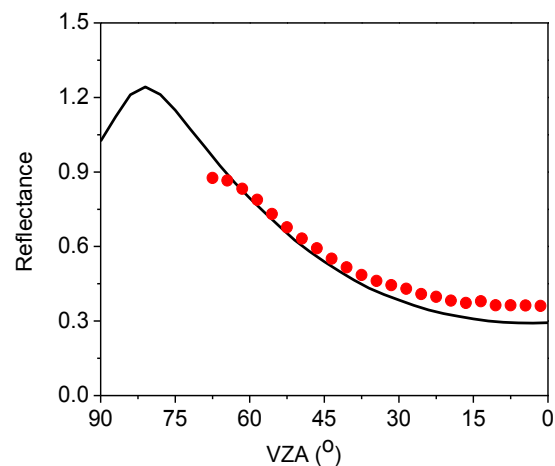
## No cloud in the ADRTM



## A layer of super-thin cirrus added in the ADRTM

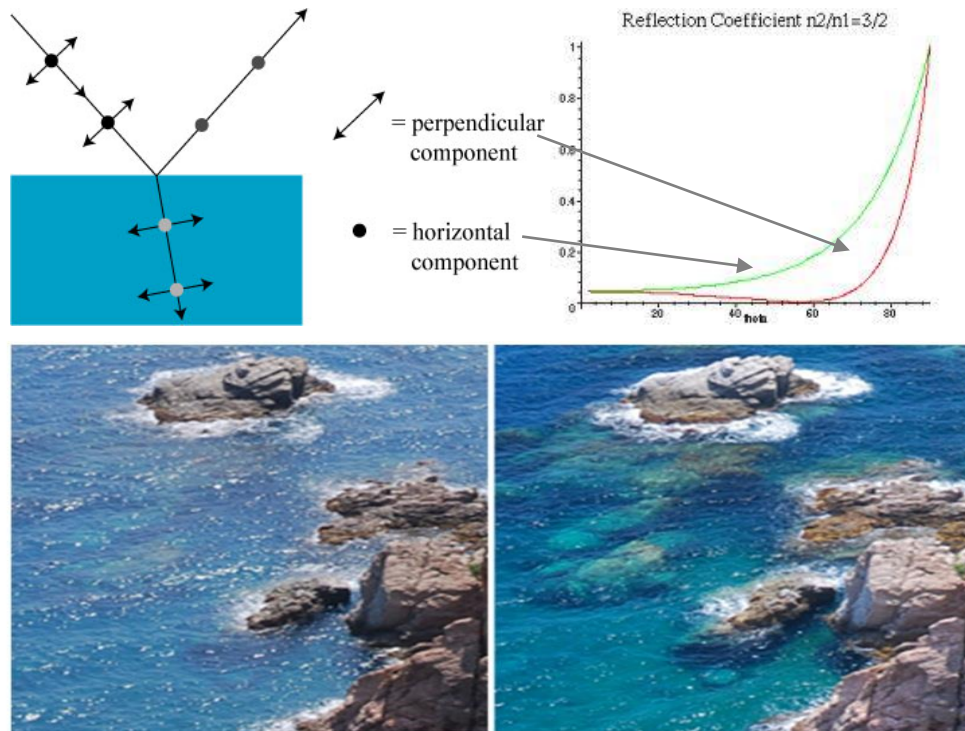


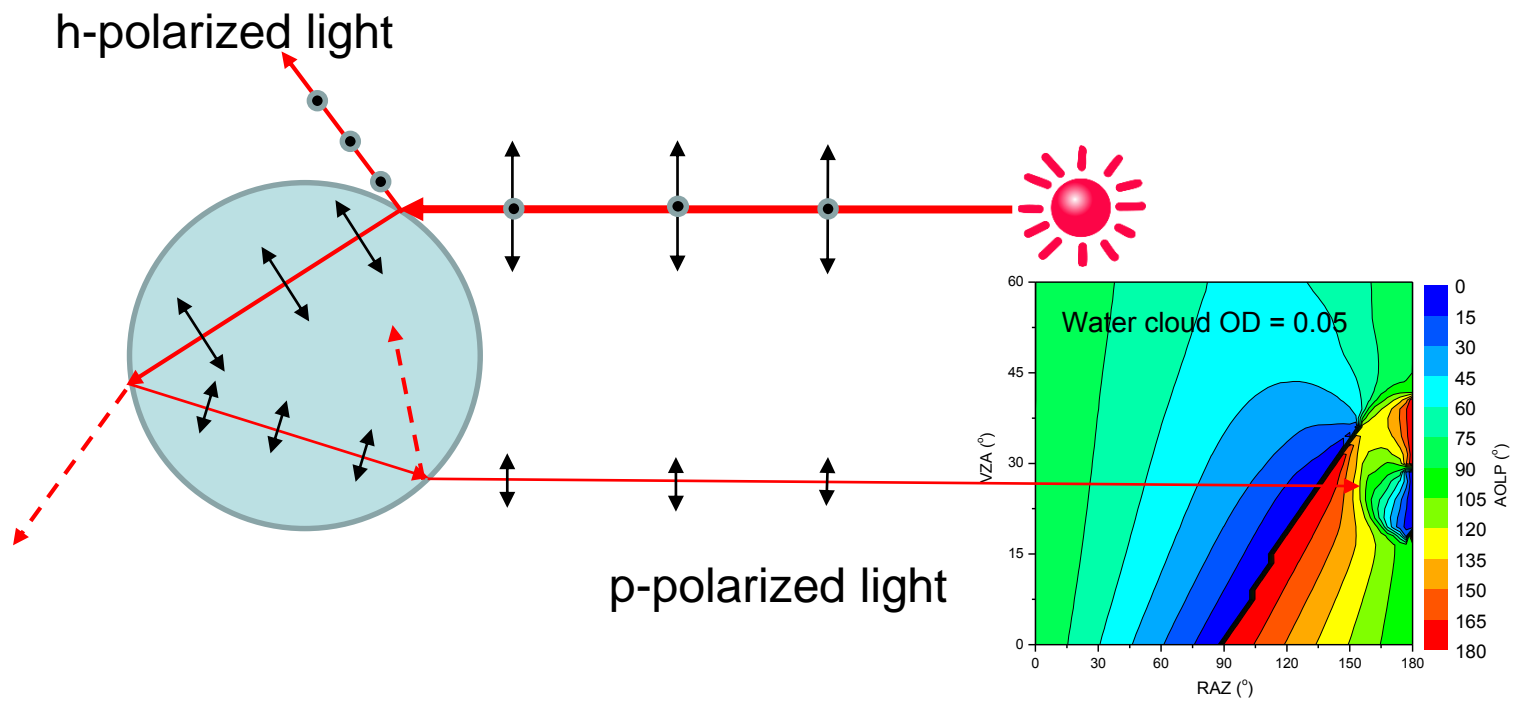
# Comparison of ADRTM results with PARASOL data for water clouds



## A plausible explanation of clouds' special AOLP pattern

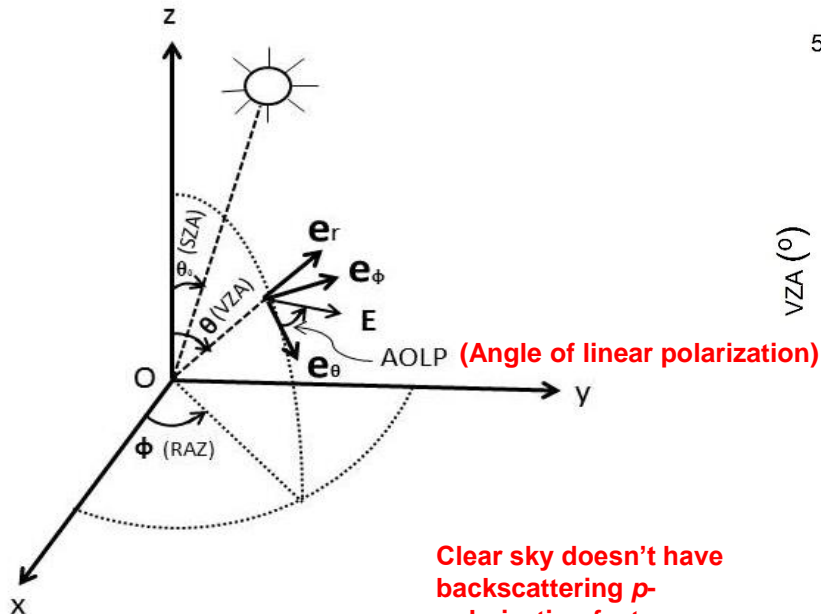
How is light reflected by a dielectric surface?



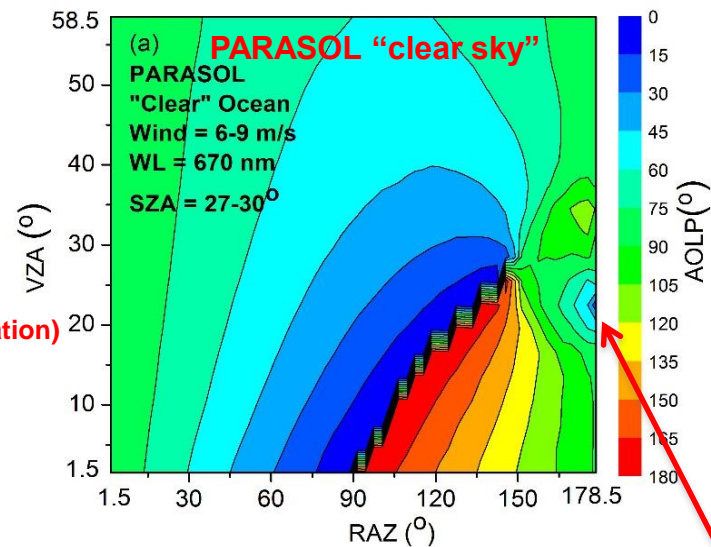


# A novel technique for detecting super-thin clouds

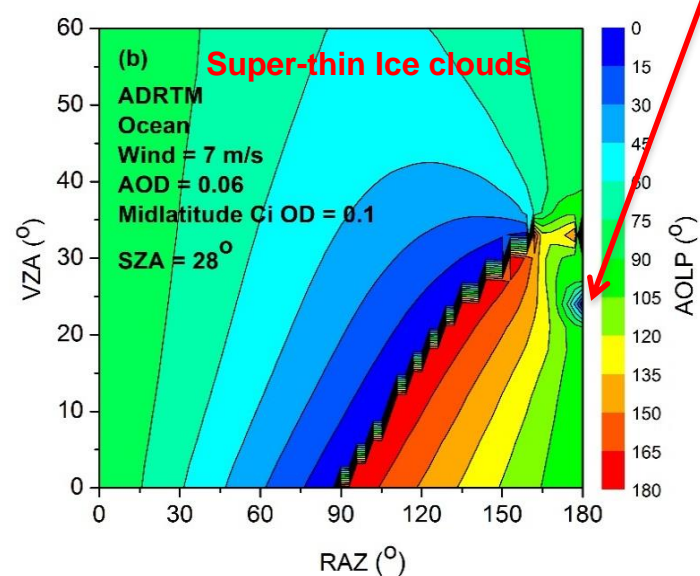
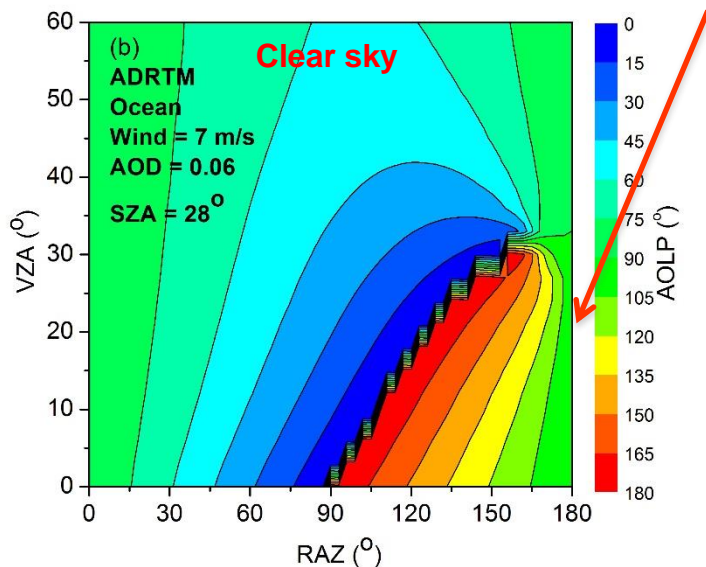
## P-polarization feature of clouds (ice)



Clear sky doesn't have backscattering p-polarization feature

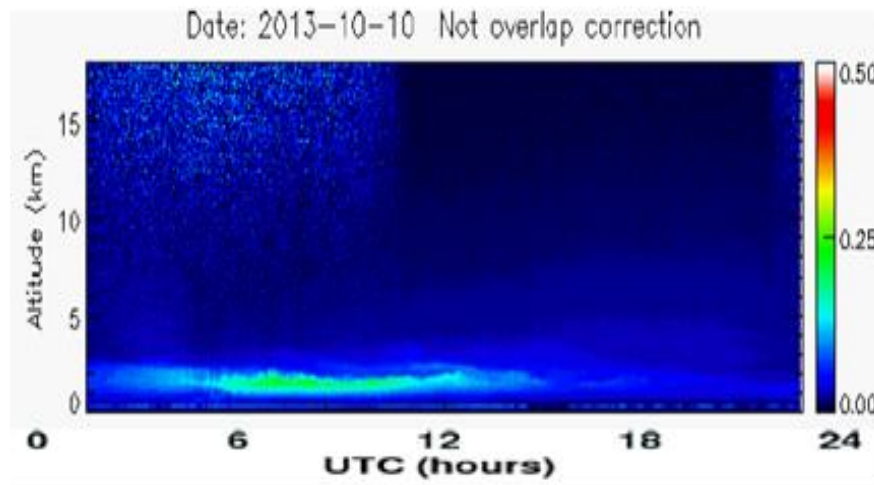


Backscattering p-polarization feature

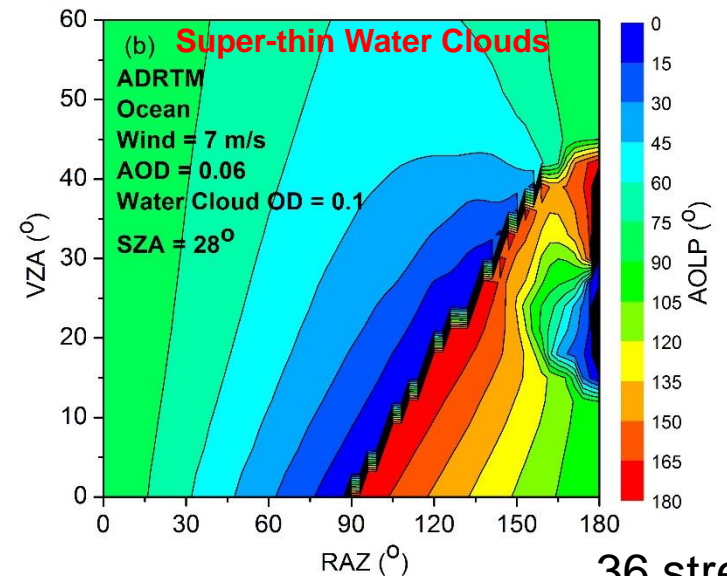
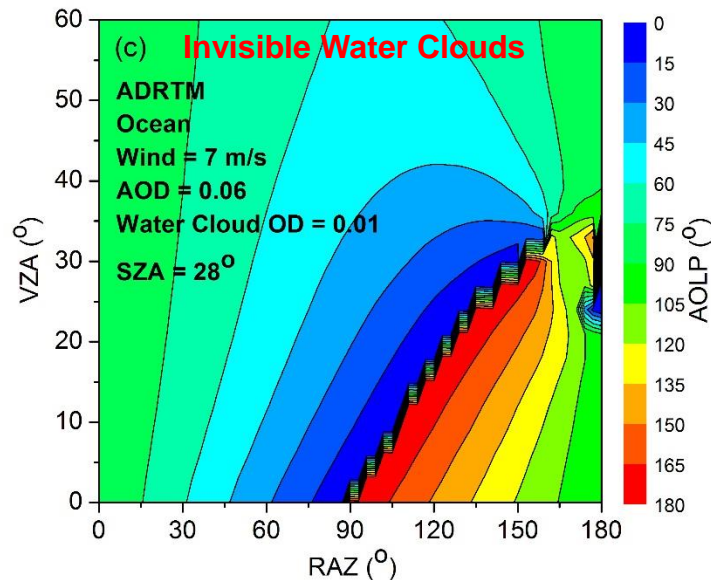
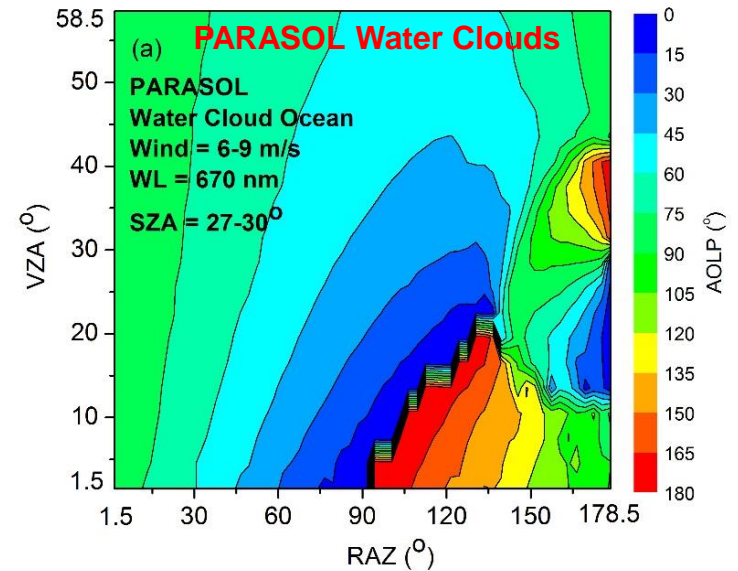




## P-polarization feature of clouds (liquid water)



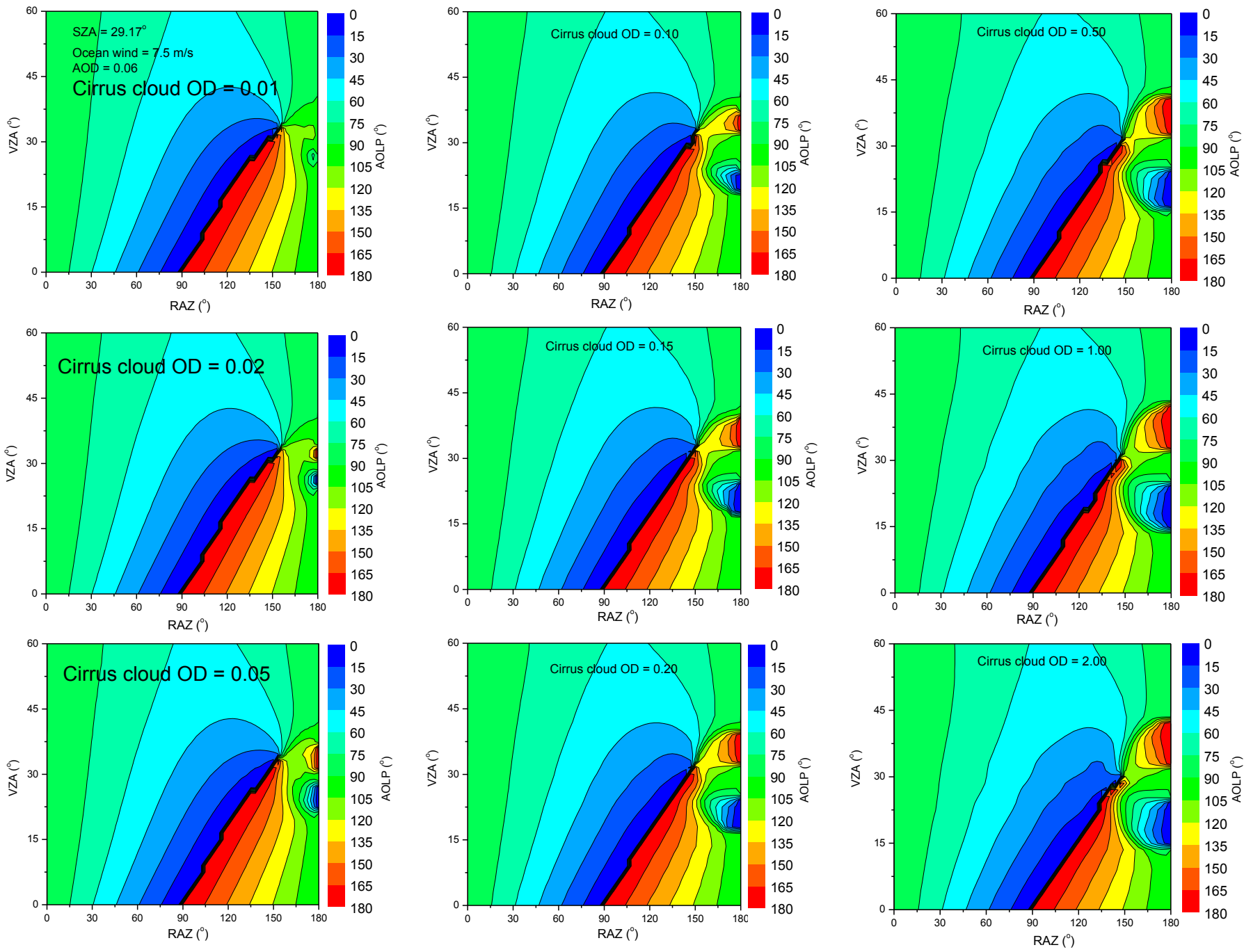
Ground-lidar detects invisible water clouds at 1 to 2 km in Lanzhou, China (Qiang Fu). These cannot be detected by 1.38 micron channel.



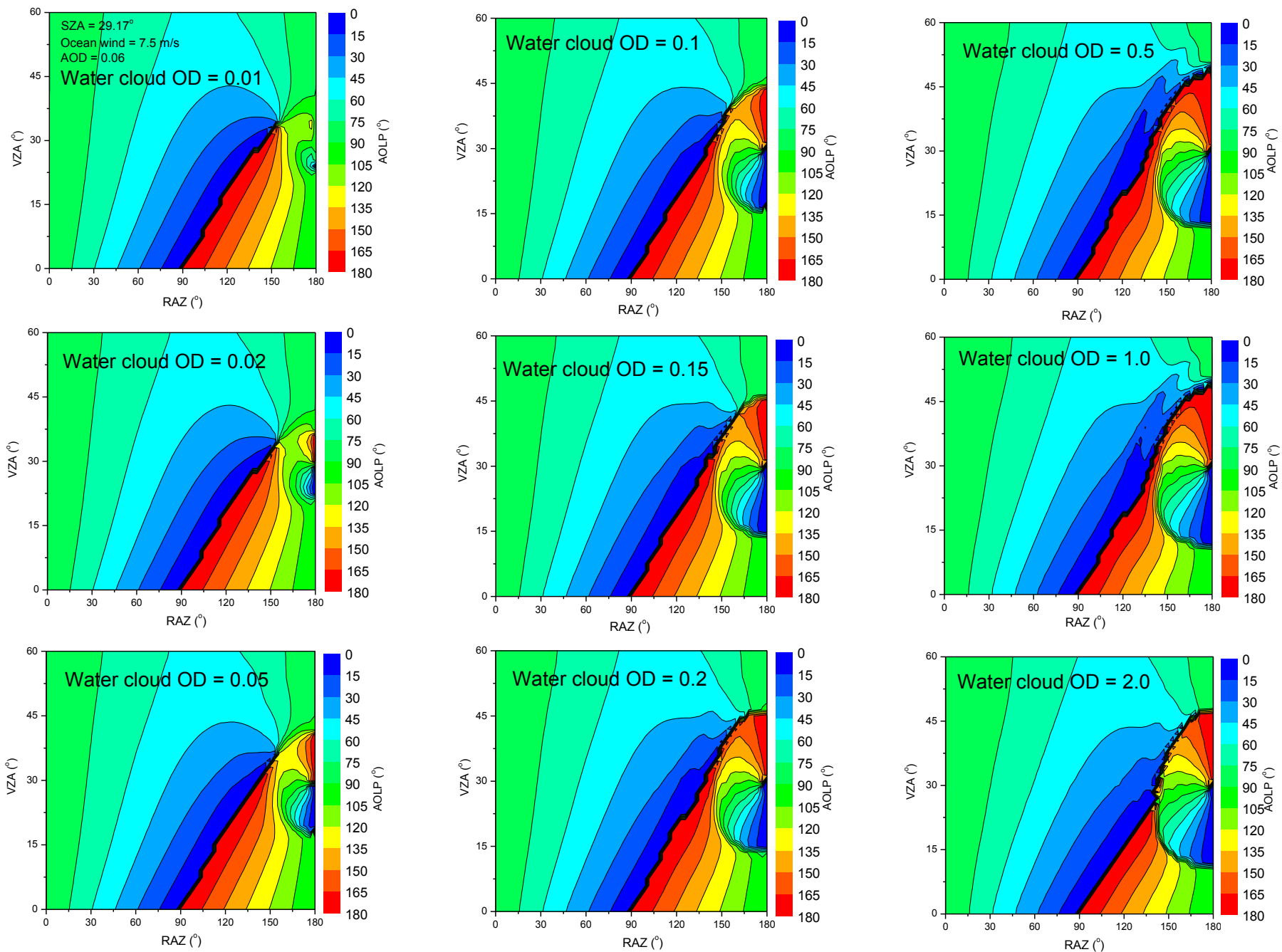
36 streams



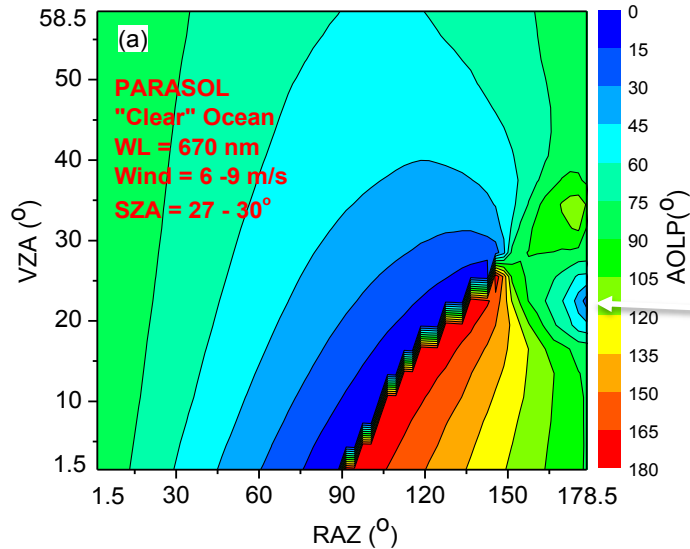
# ***P*-polarization feature of ice clouds as a function of optical depth**



# P-polarization feature of water clouds as a function of optical depth



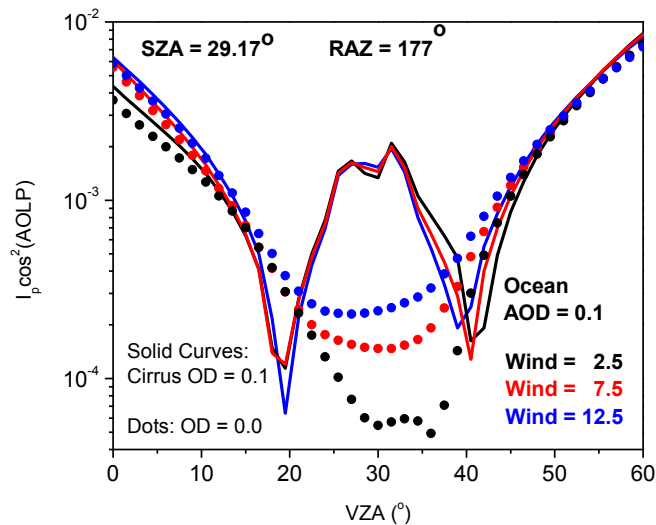
## How to retrieve the optical depth of the super-thin clouds?



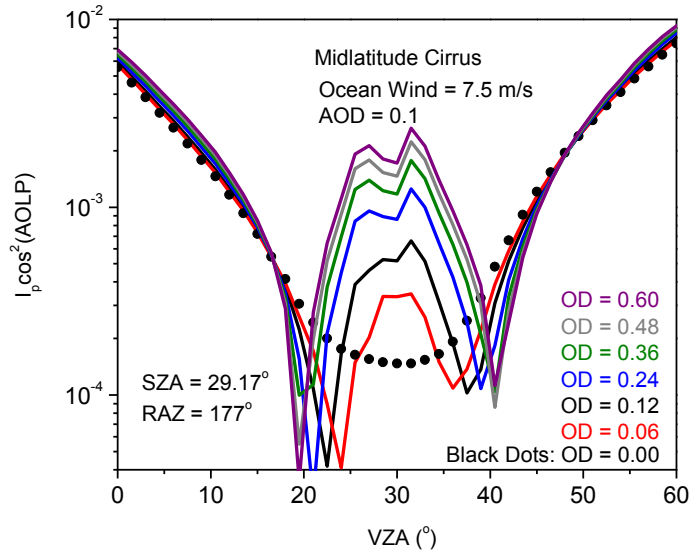
$$OD = f^{-1}[I_p \cos^2(AOLP)]$$

$I_p$  is polarized reflectance

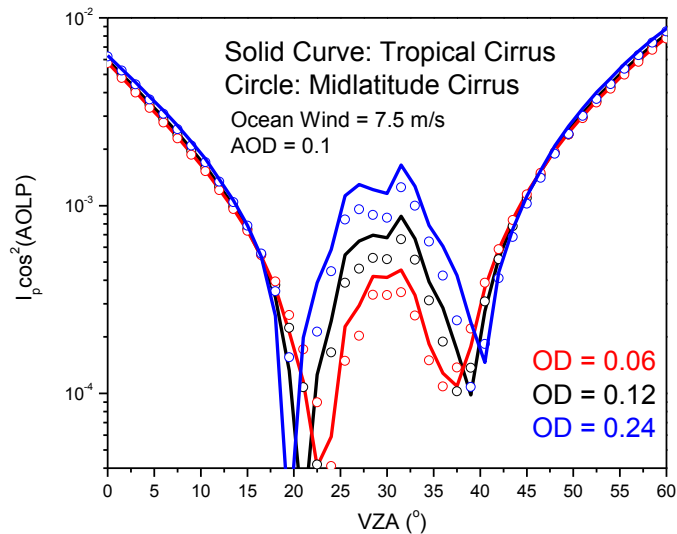
The retrieval is done at “blue spot”



At the “blue spot”  $I_p \cos^2(AOLP)$  has little dependence on ocean surface when clouds’ OD > ~0.1.



At the “blue spot”  $I_p \cos^2(AOLP)$  is nearly linearly correlated with OD, but it saturates when OD approaches to  $\sim 0.6$ .



Uncertainty in particle shapes can cause a difference in OD of  $\sim 0.05$ .

# Conclusion

- Up to 50% of MODIS-derived clear-sky scenes are actually covered by super-thin clouds.
- The angle of linear polarization (AOLP) of reflected sunlight is a robust indicator of any clouds, even if they are super-thin and at low altitude.
- This method could tremendously impact the remote sensing of ocean surface temperature, aerosol, gases, and the modeling for climate change.
- This concept could lead to a small satellite mission for ocean/atmosphere remote sensing.

## References:

1. Wenbo Sun, Constantine Lukashin, Rosemary R. Baize, and Daniel Goldin, "Modeling polarized solar radiation for CLARREO inter-calibration applications: Validation with PARASOL data," *J. Quant. Spectrosc. Radiat. Transfer*, doi:10.1016/j.jqsrt.2014.05.013 (2015).
2. Wenbo Sun, Gorden Videen, and Michael I. Mishchenko, "Detecting super-thin clouds with polarized sunlight," *Geophys. Res. Lett.* 41, doi: 10.1002/2013GL058840 (2014).
3. Wenbo Sun, Bing Lin, Rosemary R. Baize, Gorden Videen, and Yongxiang Hu, "Sensing Hadley cell with space-borne lidar," *J. Quant. Spectrosc. Radiat. Transfer* 148, 38-41 (2014).
4. Wenbo Sun and Constantine Lukashin, "Modeling polarized solar radiation from ocean-atmosphere system for CLARREO inter-calibration applications," *Atmos. Chem. Phys.* 13, 10303-10324, doi: 10.5194/acp-13-10303-2013 (2013).
5. Wenbo Sun, Gorden Videen, Seiji Kato, Bing Lin, Constantine Lukashin, and Yongxiang Hu, "A study of subvisual clouds and their radiation effect with a synergy of CERES, MODIS, CALIPSO and AIRS data," *J. Geophys. Res.*, 116, doi: 10.1029/2011JD016422 (2011).
6. Wenbo Sun, Bing Lin, Yongxiang Hu, Constantine Lukashin, Seiji Kato, and Zhaoyan Liu, "On the consistency of CERES longwave flux and AIRS temperature and humidity profiles," *J. Geophys. Res.*, 116, D17101, doi:10.1029/2011JD016153 (2011).

## **A Small Satellite with a Polarimeter to Detect Super-Thin Clouds Missed by Imagers**

- Up to 50% of MODIS-derived clear-sky scenes are actually covered by super-thin clouds.
- By measuring the angle of linear polarization (AOLP) of reflected sunlight, clouds can be reliably detected, even if they are super-thin and at low altitude.
- This mission can have tremendous impacts on remote sensing of clouds, aerosols, surface temperatures, and data for modeling of climate change.



## Acknowledgment

This work was supported by NASA CLARREO mission and NASA Glory fund 09-GLORY09-0027.

Thank you for your attention!