Determining cloud thermodynamic phase from Micropulse Lidar Network data

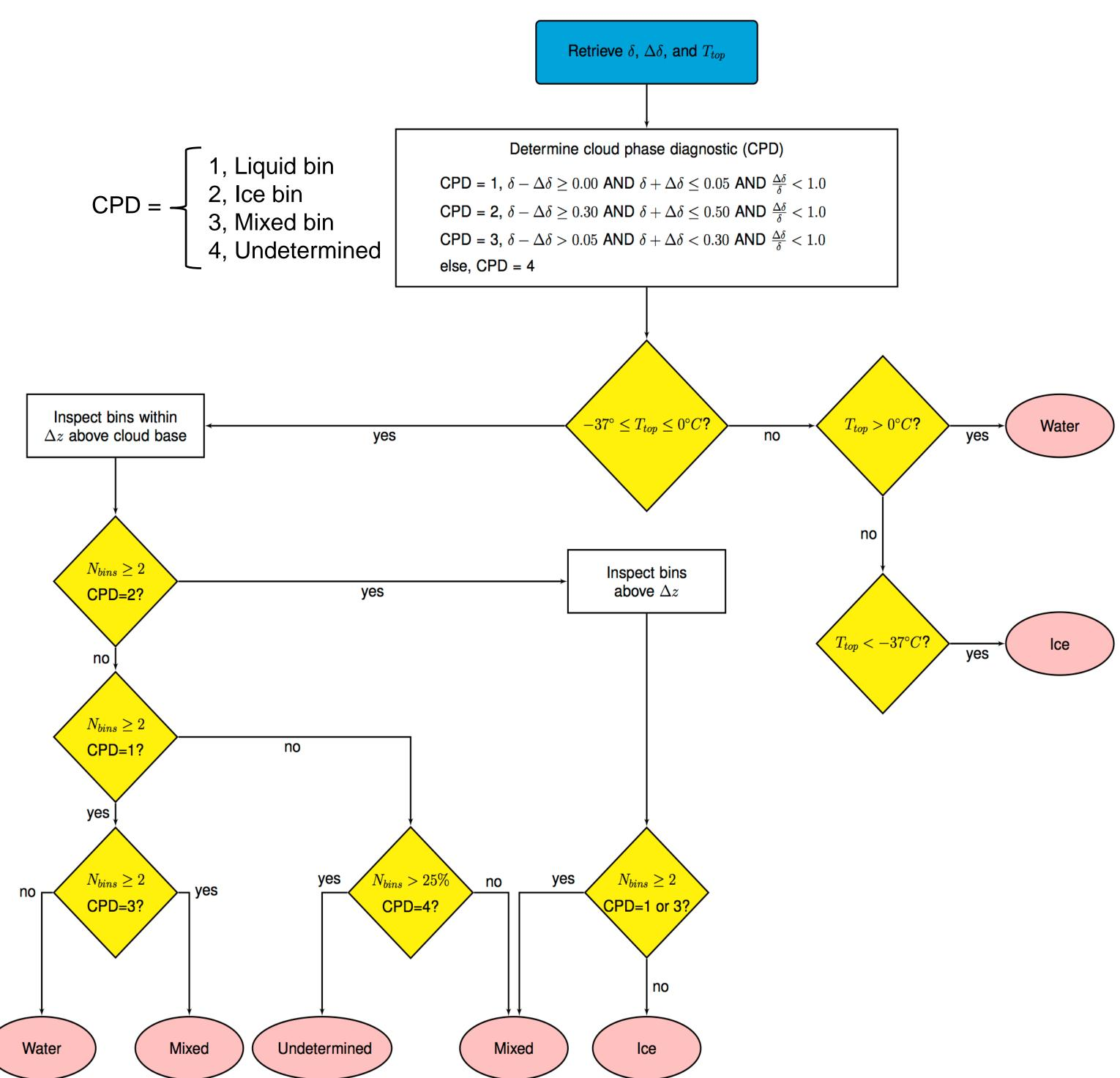


Jasper R. Lewis¹, James Campbell², Simone Lolli³, Ivy Tan⁴, Ellsworth J. Welton⁵

¹University of Maryland Baltimore County (UMBC), JCET, GSFC Code 612, Greenbelt, MD 20771, USA, jasper.r.lewis@nasa.gov ²Navy Research Laboratory - Monterey, ³CNR-IMAA Institute of Methodologies for Environmental Analysis, ⁴Universities Space Research Association, ⁵NASA Goddard Space Flight Center

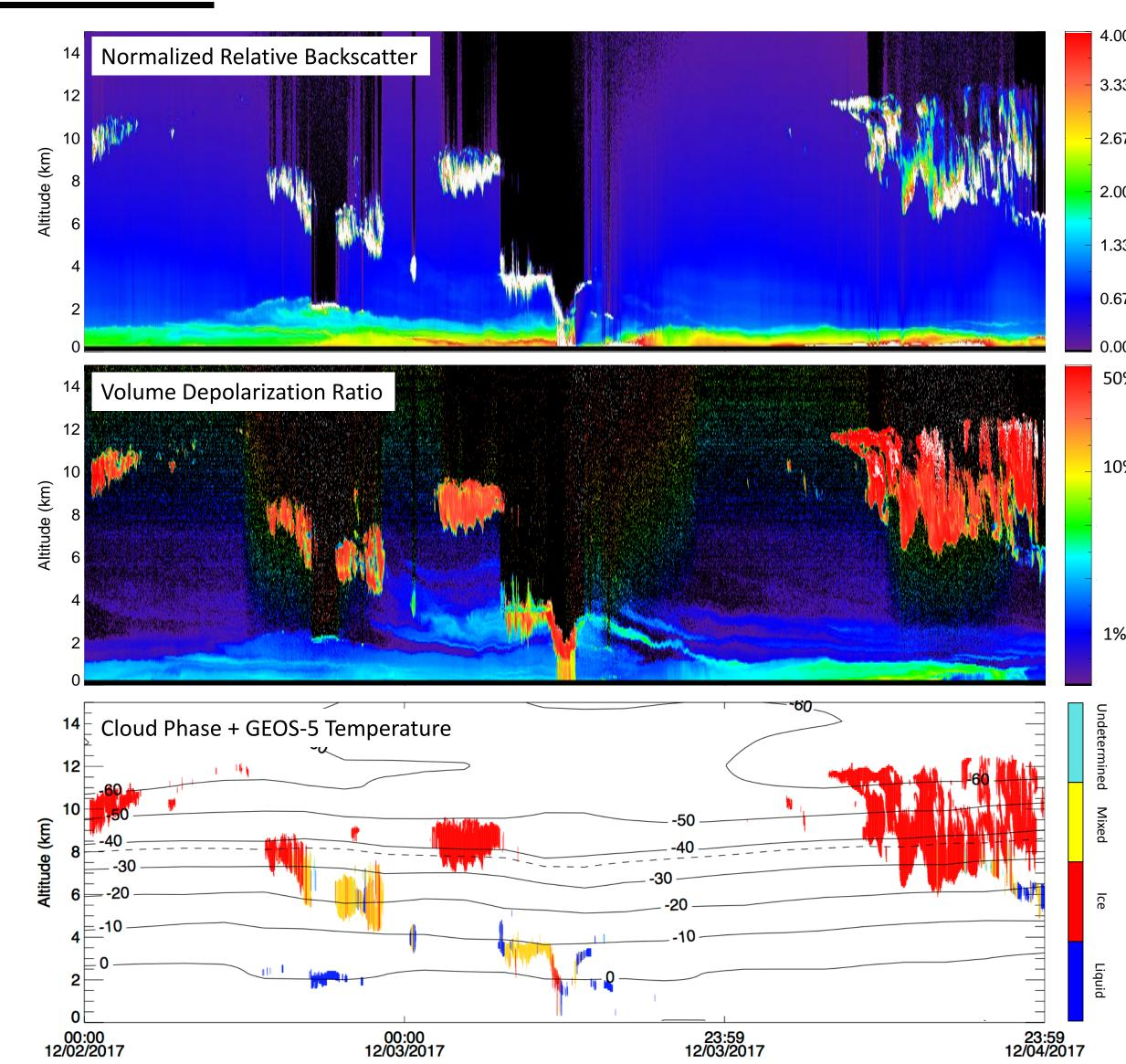
I. Introduction and Method

Lidars with polarization capabilities have recently been incorporated into the Micro Pulse Lidar Network (MPLNET; http://mplnet.gsfc.nasa.gov) which allows, for the first time, the ability to infer a cloud thermodynamic phase. Cloud retrievals from the NASA MPLNET (Lewis et al., 2016) and thermodynamic profiles from the Goddard Earth Observing System, version 5 (GEOS-5; http://gmao.gsfc.nasa.gov/products) are used to distinguish liquid water, mixed-phase, and ice water clouds based on the volume depolarization ratio (δ) and its uncertainty ($\Delta\delta$) and the cloud top temperature (T_{top}).



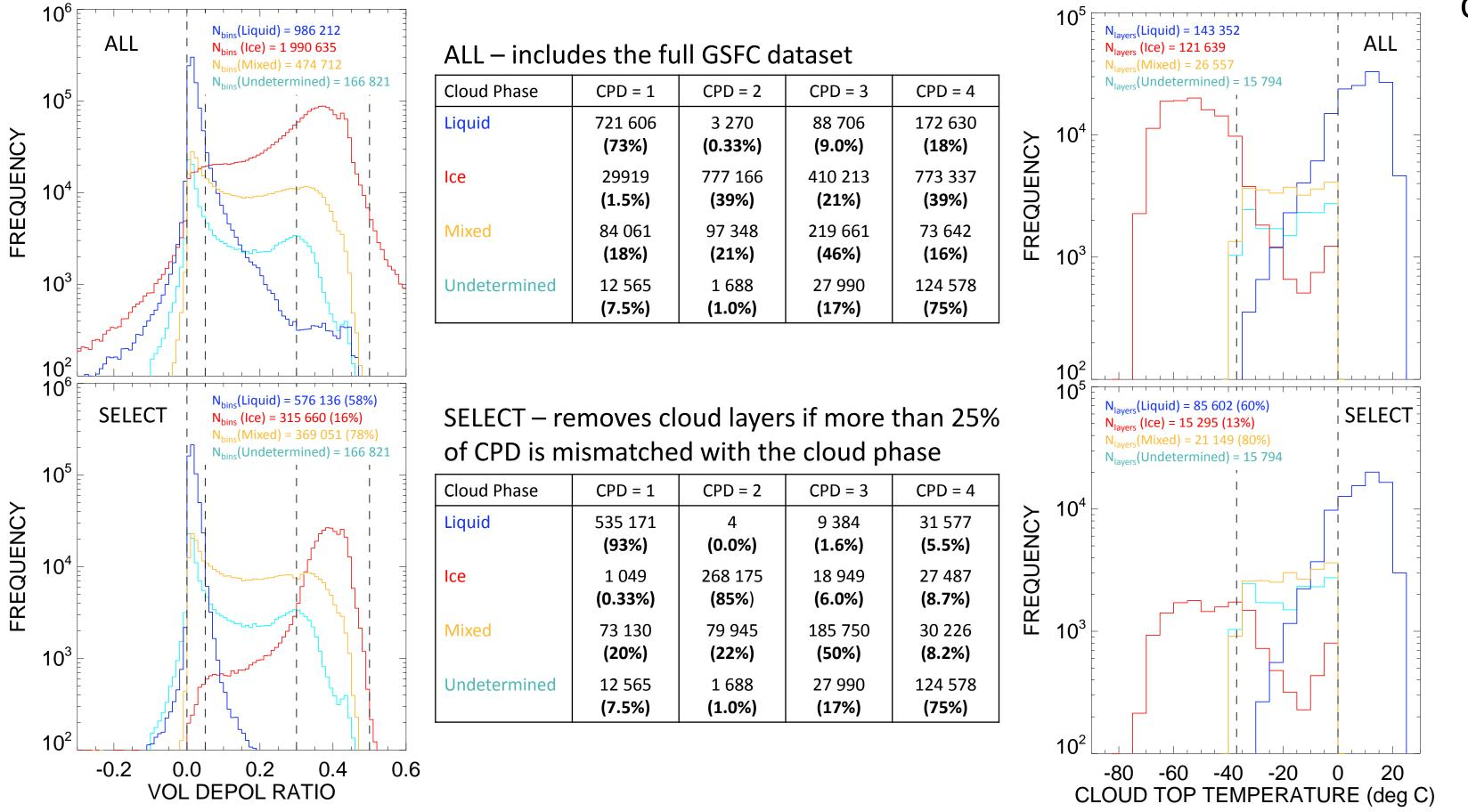
- The Micro Pulse lidar alternates between two modes, transmitting either linear or circularly polarized light and uses a single detector to identify depolarizing particles (Flynn et al., 2007).
- Cloud thermodynamic phase is determined solely using temperature for layers with cloud top temperatures above 0 °C (liquid) and below -37 °C (ice).
- Polarization measurements are used to determine the phase for layers with cloud top temperatures in the range of -37 °C to 0 °C by first assigning a cloud phase diagnostic (CPD) for each altitude bin within the cloud layer.
- To account for effects of multiple scattering, the search for ice-containing bins is limited to within a depth, △z, which is determined by the transmittance within the cloud layer.

II. Results



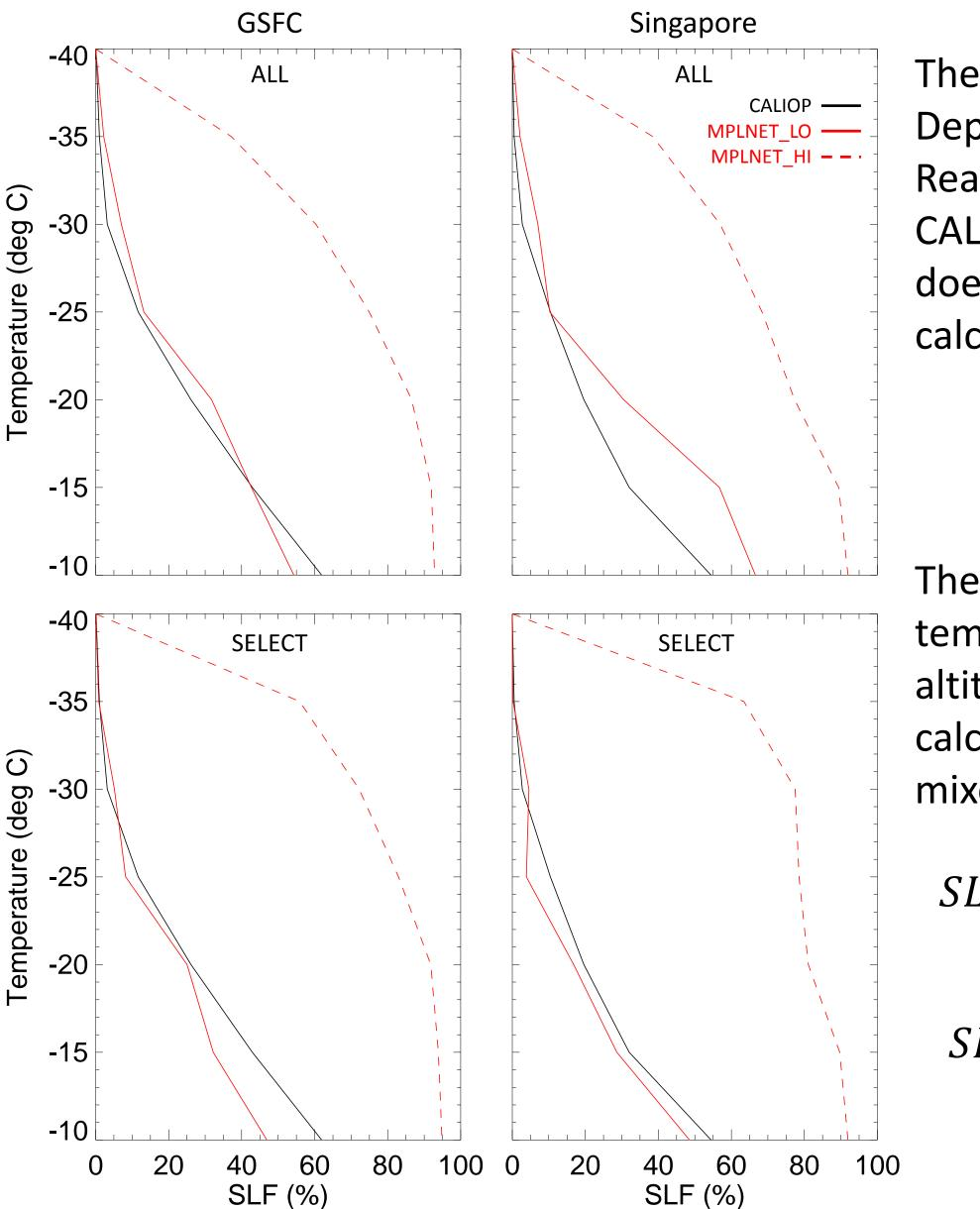
The example above shows a three-day period at the NASA GSFC site. The temperature contours are from GEOS-5. The dashed contour line indicates the -37 °C ice threshold suggested by Sassen and Campbell (2001) for detection of cirrus clouds.

The distributions of the volume depolarization ratio and CPD for each altitude bin and cloud top temperatures for each cloud layer detected at GSFC (01 Jun 2016 – 30 Nov 2017) are shown in the figures and tables below. Vertical dashed lines indicate thresholds used to determine cloud thermodynamic phase.



III. Evaluation

Following the work of Tan et al. (2014), the supercooled liquid fraction (SLF) in the mixed phase regime (-10 °C to -40 °C; 5 °C increments) is calculated at the GSFC (01 Jun 2016 – 30 Nov 2017) and Singapore (29 Jul 2017 – 30 Nov 2017) sites and compared with CALIOP (Dec 2007 – Jun 2014) within a 2.5° lat/lon grid box.



The CALIOP SLF uses the (NCEP)-Department of Energy (DOE) Reanalysis 2 air temperature at the CALIOP cloud top altitude. CALIOP does not specify mixed phase, so SLF is calculated:

$$SLF = \frac{Liquid}{Liquid + Ice}$$

The MPLNET SLF uses the GEOS-5 air temperature at the MPLNET cloud top altitude. A low and high SLF is calculated for MPLNET to account for mixed phase clouds:

$$SLF(LO) = \frac{Liquid}{Liquid + Ice + Mixed}$$

$$SLF(HI) = \frac{Liquid + Mixed}{Liquid + Ice + Mixed}$$

IV. Future Work

Coincident measurements with other instruments (e.g. radar and microwave radiometer) are needed to evaluate and improve the MPLNET cloud phase determination. The Alaska-Fairbanks site has recently added polarization capabilities which will allow future studies of mixed phase clouds.

References:

Flynn, C.J., A. Mendoza, Y. Zheng, and S. Mathur, 2007: Novel polarization-sensitive micropulse lidar measurement technique. *Opt. Express*, 15, 2785–2790.

Lewis, J.R., J.R. Campbell, E.J. Welton, S.A. Stewart, and P.C. Haftings, 2016: Overview of MPLNET, Version 3, Cloud Detection, J. Atmos. Ocean. Technol. 33(10), 2113–2134, doi:10.1175/JTECH-D-15-0190.1

Sassen, K. and J.R. Campbell, 2001: A midlatitude cirrus cloud climatology from the Facility for Atmospheric Remote Sensing. Part I: Macrophysical and synoptic properties. J. Atmos. Sci., 58, 481–496, doi:10.1175/1520-0469(2001)058,0481: AMCCCF.2.0.CO;2.

Tan, I., T. Storelvmo, and Y.-S. Choi, 2014: Spaceborne lidar observations of the ice-nucleating potential of dust, polluted dust and smoke aerosols in mixed-phase clouds, *J. Geophys. Res. Atmos.*, 119, 6653–6665, doi:10.1002/2013JD021333.

Welton, E.J., J.R. Campbell, J.D. Spinhirne, and V.S. Scott, 2001: Global monitoring of clouds and aerosols using a network of micropulse lidar systems. Lidar Remote Sensing for Industry and Environmental Monitoring, U. N. Singh, T. Itabe, and N. Sugimoto, Eds., *International Society for Optical Engineering* (SPIE Proceedings, Vol. 4153), 151–158, doi:10.1117/12.417040.

Acknowledgements: We are also thankful to the MPLNET team for maintenance of the GSFC and Singapore sites. The NASA Micropulse Lidar Network is funded by the NASA Earth Observing System and Radiation Sciences Program.