


5th IAA Planetary Defense Conference, 15-19 May 2017/Tokyo, Japan

Using Information From Rendezvous Missions for Best-Case Appraisals of Impact Damage To Planet Earth Caused by Natural Objects



J. O. Arnold,* P. W. Chodas**, S. Ulamec***, D. L. Mathias,* and C. D. Burkhard* *NASA Ames Research Center, Moffett Field, CA 94035, USA ** NASA Jet Propulsion Laboratory, 4800 Oak Grove Dr. Pasadena CA 91011, USA ***DLR RB-MUSC, German Aerospace Center, Linder Höhe, 51147 Cologne, Germany

OBJECTIVE & APPROACH

OBJECTIVE:

Specify uncertainty reductions in Probabilistic Asteroid Impact Risk (PAIR) assessments enabled by data from rendezvous missions: Why, How, and What value is added to information to be provided to decision makers?

APPROACH:

Discuss PAIR Assessments of the Hypothetical Asteroid 2017 PDC based on initial observation, and why lack of data leads to uncertainty in the results.

Describe how data from a rendezvous mission can be used to pin-point the asteroid's impact location, improve quantification of devastation levels and how the resulting information would be better suited for officials empowered to take action to mitigate threat from the Hypothetical asteroid 2017 PDC.



Impact Corridor

2017 PDC INITIAL OBSERVATION

- Probable impact Corridor Spans the Earth from the Atlantic United Kingdom, Europe, Asia, Korea, Japan and far across the Pacific Ocean.
- Probability of impact is 1 in 100 as of May 15, 2017.
- Absolute Magnitude: 21.9 +/-0.4, corresponding to a size of 160 to 290 m.
- NASA JPL CNEOS provided ATAP entry speed and angles at 100 km altitude along the entire impact corridor. Speed varies from 17.58 to 16.92 km/s. Max entry angle at mid corridor – 47.7⁰

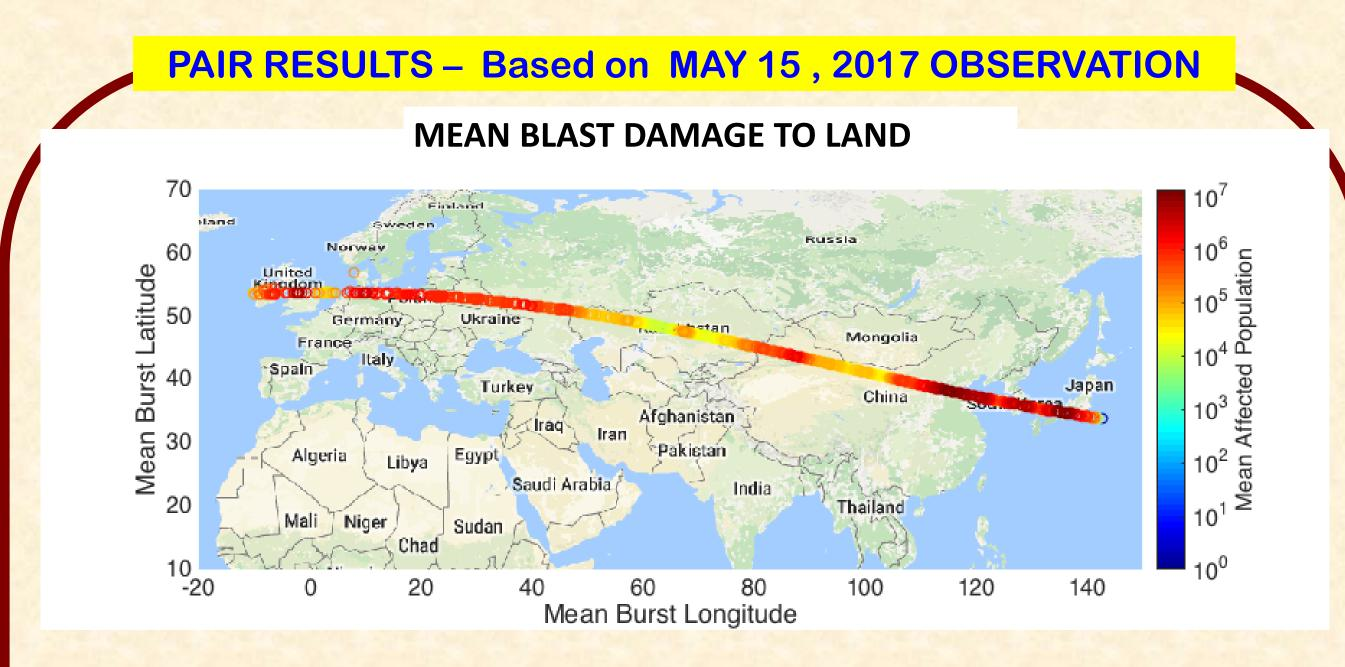
PAIR ASSESSMENT – INITIAL OBSERVATION

 Risk assessment based on same PAIR approach as used for recent Science Definition Study [1] including Asteroid Generated Tsunami model for ocean impacts and Monte Carlo sampling of characteristics from ensemble (Stony, and Carbonaceous).

Plot shows "Affected Population" versus distance along impact corridor

Overpressure	Affected	Expected
Range	Population, %	Damage
68 - 136 mbar	10	Window
1 - 2 psi		breakage
136 - 272 mbar	30	Partial collapse of
2 - 4 psi		roofs/walls
272 – 680 mbar	60	Partial building
4 – 10 psi		destruction
680+ mbar	100	Total building
10+ psi		destruction and fatalities





MEAN BLAST DAMAGE TO PACIFIC OCEAN

PLOT TO COME FROM DONOVAN/LORIEN

COMMENTS ON INITIAL PAIR ASSESSMENT

- Corridor is <u>very</u> long and will stay that way for years even with ground observations. Values for Affected Population vary widely, 10³ to 10⁷ on land, depending on location and about 10^x for tsunami, depending on mass and other characteristics of 2017 PDC.
- Results for low values of Affected Population suggest that areas exist where "Taking the Hit" might be a possibility for consideration by decision makers e.g. Gobi desert or in the Pacific, far from shore.
- The data with high values of Affected Population suggests that if the strike occurs there, clearly, mitigation action is required.
- The plot has high uncertainty, owing to lack of precision about the 2017 PDC's orbit relating to the strike location, and its physical properties, especially mass, relating to the level of Affected Population.

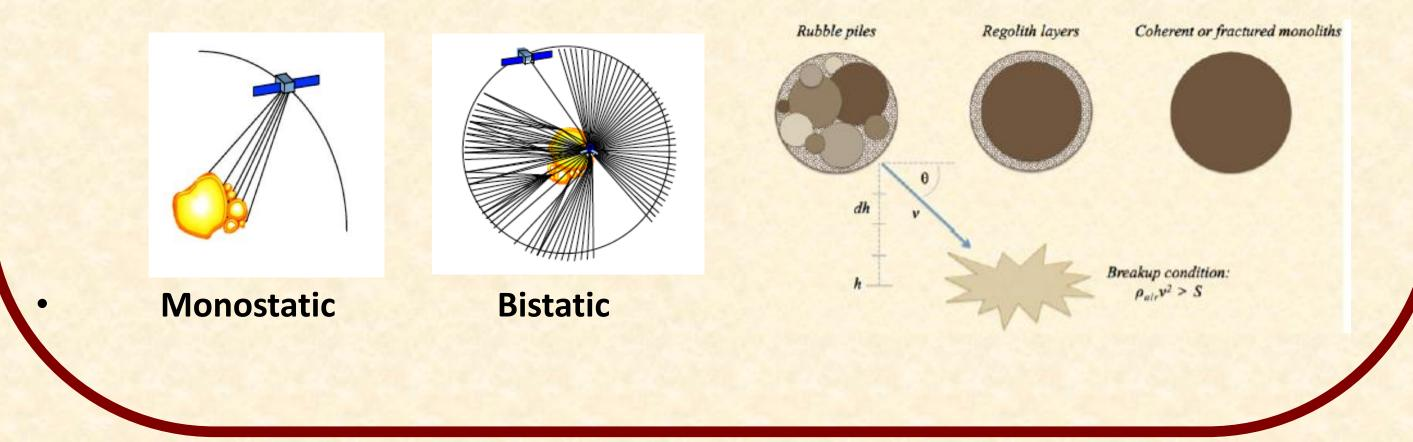
HOW <u>BEST</u> TO MINIMIZE UNCERTAINTY?

• The answer is to obtain comprehensive data about 2017 PDC with

HOW A RENDEZVOUS MISSION MINIMIZES UNCERTAINTY AND ADDS VALUE TO INFORMATION

- Optical Navigation, combined with ground observations, dramatically improves definition of the asteroid's orbit and predictions of the strike location, probably to less than 100 km for asteroid 2017 PDC.
- In-situ measurements provide detailed information about the asteroids shape, size, mass, spin rate, spin orientation, regolith, sub/interior structure and distribution of the constituent fragments (both location and inhomogeneity).
- The orbit of rendezvous spacecraft provides the effective mass of the asteroid while radar mapping provides detail of mass distribution. The spacecraft also acts as a "shepherd" over long periods, enabling precise definition of the 2012 PDC's orbit.
- Regolith and sub surface definition to tens of meters comes from monostatic radar while definition of the deep interior structure comes from bistatic tomography [2]
- Knowledge from the rendezvous mission provides set-up information for a new ATAP model [3] that can treat entry and breakup of rubble pile and monolithic asteroids
- priority on that which best minimizes overall uncertainty in the Risk Assessment.
- The data need to be available in timely manner, so that Risk Assessments can be updated, and information can be provided to decision makers empowered to implement mitigation, or "Take the Hit"
- The <u>BEST</u> way to obtain data about the asteroid is by in-situ observations enabled by a rendezvous mission, complimented with that from an intense, coordinated ground observation campaign.

that could be representative of 2017 PDC, a part of future sensitivity study.



Bottom Line

- ATAP's Probabilistic Asteroid Impact Risk (PAIR) assessment capability can provide information (WHERE and HOW DEVASTATING STRIKES CAN BE] to decision makers for their deliberations
 regarding mitigation actions.
- As exemplified by the study of the hypothetical threat from 2017 PDC, it is clear that a rendezvous mission, in combination with ground observations enables the best-case risk assessments.
- Data from a rendezvous mission enables the strike location to be pin-pointed 100 km of less along the very long impact corridor initially available via the improved orbit.
- In-situ characterization enables refinement of the levels of affected population, helping decision makers decide if the looming threat requires deflection, or not...

REFERENCES

[1] Mathias, D. L., Wheeler, L., Dotson, J. Aftosmis, M. and Tarano. A., "Ensemble Risk Assessment in Support of the 2016 NEO Science Definition Team", 5th AA Planetary Defense Conference 2017, Tokyo, Japan

[2] Heriqe, A. et.al, "A Direct Observation of an Asteroid Structure from Deep Interior to Regolith: Why and How? 4th IAA Planetary Defense Conference 13-17 April, Frascati, Rome Italy

[3] Wheeler, L. F. and Mathias, D. L., 2017 "Modeling the atmospheric breakup of varied asteroid structures: inference for the Chelyabinsk meteor and risk assessment application: IAA Planetary Defense Conference, 2017 Tokyo, Japan