## Laser pulse bidirectional reflectance from CALIPSO mission

Xiaomei Lu,<sup>1,2</sup> Yongxiang Hu,<sup>2</sup> Yuekui Yang,<sup>3</sup> Zhaoyan Liu<sup>2</sup>, Mark Vaughan,<sup>2</sup> Patricia Lucker,<sup>1</sup> Charles Trepte<sup>2</sup> Contact with: xiaomei.lu@nasa.gov; yongxiang.hu-1@nasa.gov;

AGU FALL MEETING @New Orleans Presented @ 12 December 2017, 8:00 – 12:20 Session # and Title: A21A-2140: Advances in Atmospheric Remote Sensing Techniques and Theories III Posters.

1 Science Systems and Applications, Inc., Hampton, VA, 23666, USA

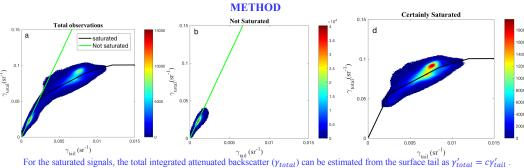
<sup>2</sup> NASA Langley research Center, Hampton, VA, 23681, USA

3 NASA Goddard Space Flight Center, Greenbelt, MD, USA

## **SUMMARY**

In this study, we present a simple way of determining laser pulse bidirectional reflectance over snow/ice surface using the CALIOP 532 nm polarization channels' measurements. The saturated laser pulse returns from snow and ice surfaces are recovered based on surface tail information. The method overview and initial assessment of the method performance will be presented.

The retrieved snow surface bidirectional reflectance is compared with reflectance from both CALIOP cloud cover regions and MODIS BRDF/Albedo model parameters. The comparisons show that the snow surface bidirectional reflectance over Antarctica for saturation region are generally reliable with a mean value of about 0.90±0.10, while the mean surface reflectance from cloud cover region is about 0.84±0.13 and the calculated MODIS reflectance at 555 nm from BRDF/Albedo model with near nadir illumination and viewing angles is about 0.96±0.04. The comparisons here demonstrate that the snow surface reflectance underneath the cloud with cloud optical depth of about 1 is significant lower than that for clear sky condition.



The land surface bi-directional reflectance ( $\rho$ ) can be obtained directly from the surface total integrated attenuated backscatter as,  $\rho = \gamma'_{total} \pi / T^2$ , where T<sup>2</sup> is the two-way atmospheric transmittance that can be estimated from CALIOP data

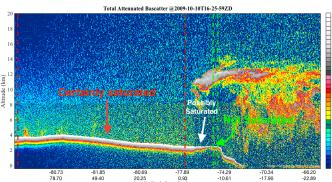
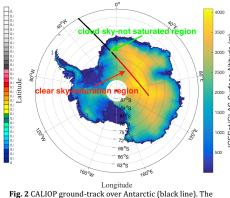


Fig. 1 Total Attenuated backscatter at 532 nm (km<sup>-1</sup> sr<sup>-1</sup>) on October 10th 2009



INITIAL RESULTS

background color is the snow surface elevation (unit meter) from GLAS/ICESat Antarctic 500 m DEM product.

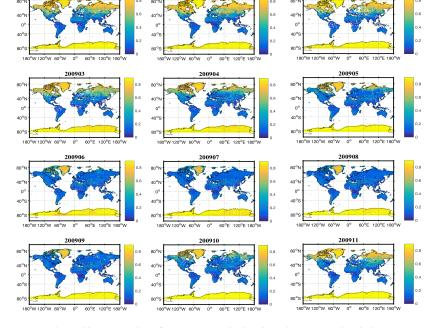


Fig. 5 The monthly CALIOP surface reflectance at 532 nm for clear sky condition in 2009. The color bar stands for the value of surface reflectance

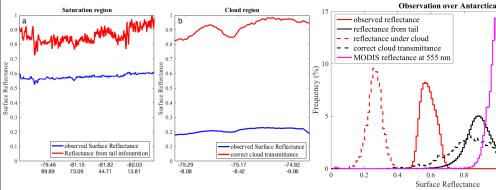
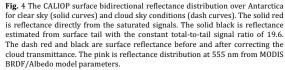


Fig. 3 Left panel (a): CALIOP observed surface bidirectional reflectance (blue) and corrected surface bidirectional reflectance (red) corresponding to the saturated region; Right panel (b): CALIOP observed surface bidirectional reflectance under transparent cloud before (blue) and after (red) correcting the cloud transmittance. It is corresponding to the not-saturated region



0.8

## Reference

- 1. Hunt, W. H., D. M. Winker, M. A. Vaughan, K. A. Powell, P. L. Lucker, and C. Weimer (2009), CALIPSO Lidar Description and Performance Assessment Journal of Atmospheric and Oceanic Technology, 26(7), 1214-1228. doi:10.1175/2009JTECHA1223 1
- 2. X. Lu. Y. Hu. C. Trepte. S. Zeng, and J. H. Churnside, "Ocean subsurface studies with the CALIPSO spaceborne lidar," Journal of Geophysical Research, Oceans, vol. 119, pp. 4305-4317, 2014.
- 3. J. Churnside, B. McCarty, and X. Lu, "Subsurface Ocean Signals from an Orbiting Polarization Lidar," Remote Sensing, vol. 5, pp. 3457-3475, 2013
- 4. Xiaomei Lu, et. al. "Retrieval of ocean subsurface particulate backscattering coefficient from space-borne CALIOP lidar measurements", Optics Express,
- 5. X. Lu, Y. Hu, C. Trepte, and Z. Liu, "A super-resolution laser altimetry concept," Geoscience and Remote Sensing Letters, IEEE, vol. 11, pp. 298-302, 2014
- 6. Venkata, S. L. and J. A. Reagan (2016). "Aerosol Retrievals from CALIPSO Lidar Ocean Surface Returns." Remote Sensing 8(12):1006.
- 7. Lu, X., et al. (2017). "Observations of Arctic snow and sea ice cover from CALIOP lidar measurements." Remote Sensing of Environment 194: 248-263.