

SERVIR empowers people in developing countries to use that view for gaining knowledge and insights about their environments and adaptation to a changing climate.

We work with regional decision-makers to foster use of Earth observation satellite data, GIS, and predictive models for addressing water and land use, natural disasters, agricultural problems, biodiversity, and more.

These tools can improve the lives, livelihoods, safety, and future of people in communities around the world.





































### Algal Bloom returns to Lake Atitlan in August 2015

The Authority for the Sustainable
Management of the Lake Atitlan Basin and
its Surroundings (AMSCLAE) requested
SERVIR's support to monitor the algal
bloom that reappeared in August 2015.

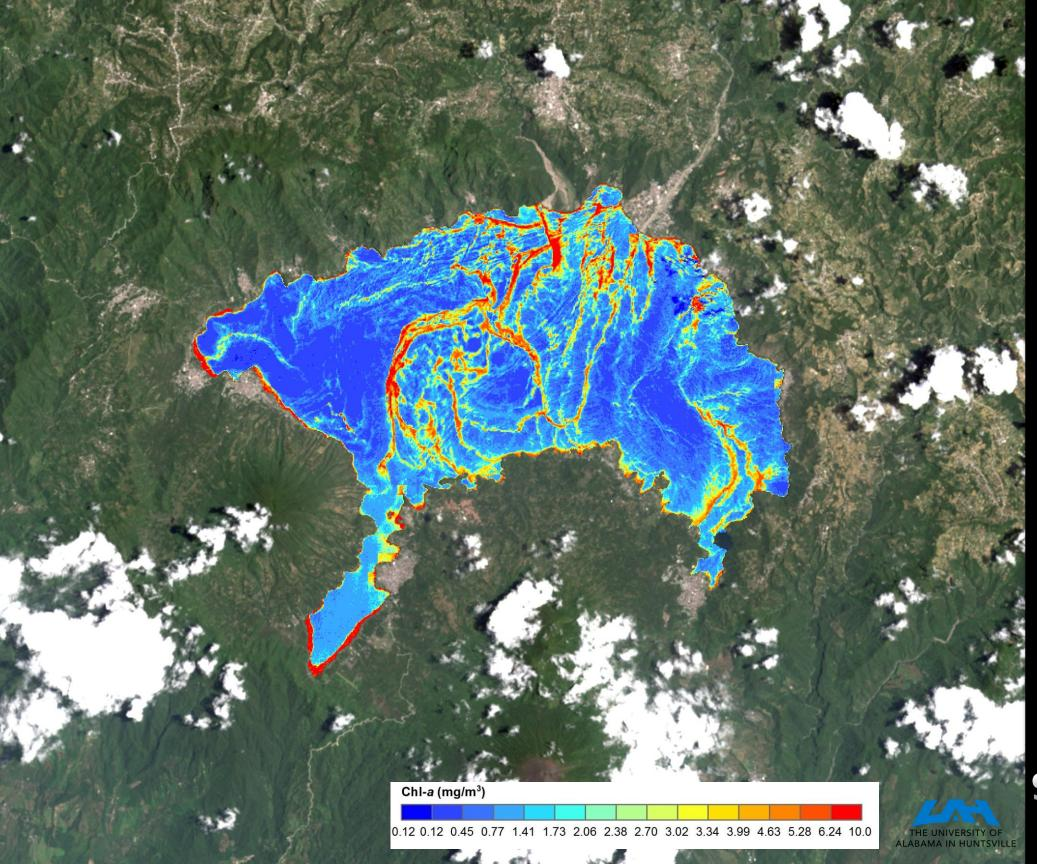
Using an algorithm developed by SERVIR in 2013 in collaboration with Universidad del Valle, AMSCLAE, and the University of Alabama in Huntsville, researchers were able to estimate Chlorophyll a (Chl a) concentrations from the current satellite images portraying the bloom.







www.servirglobal.net



### Algal Bloom returns to Lake Atitlan in August 2015

The Authority for the Sustainable Management of the Lake Atitlan Basin and its Surroundings (AMSCLAE) requested SERVIR's support to monitor the algal bloom that reappeared in August 2015.

Using an algorithm developed by SERVIR in 2013 in collaboration with Universidad del Valle, AMSCLAE, and the University of Alabama in Huntsville, researchers were able to estimate Chlorophyll a (Chl a) concentrations from the current satellite images portraying the bloom.





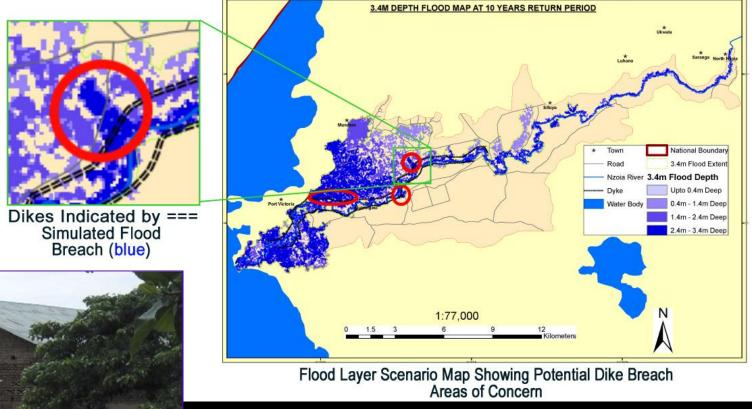


www.servirglobal.net

# SERVIR-Eastern & Southern Africa Guiding flood protection in Kenya

Builds on many years of capacity development in hydrology modeling with RCMRD.

Flood Map Tool couples a hydrology model with elevation data to produce flood-scenario maps.



"We used the [SERVIR] maps for watershed modeling to help guide repair and construction of flood prevention dikes in Western Kenya."

**SERVIR** 

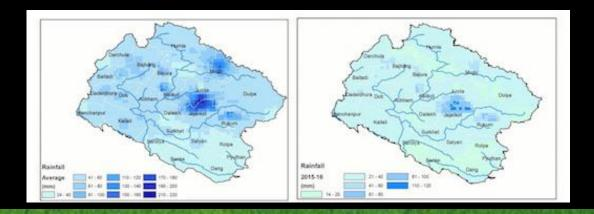
Peter Muiruri, Technical Manager and Lead Engineer for the World Bank's Water Security and Resilience Project

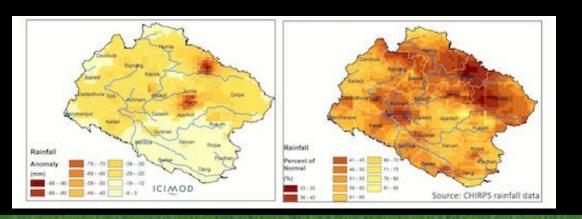


# SERVIR-Hindu Kush-Himalaya Assisting in directing distribution of food aid in Nepal



ICIMOD regularly provides satellite-derived data and products from NASA and USGS for the World Food Programme's and Nepal's Ministry of Agricultural Development periodic Food Security Bulletins. These help authorities prepare in advance for food shortages, and identify and assist the hungry when shortages occur.





### SERVIR-Mekong Earth Engine drives environmental management in Vietnam





"Now that I have been introduced to Google Earth Engine I can see that it is much easier and faster to use than the platform I currently have." - Nguyen Thien Hoa, PhD student and researcher at Can Tho University, Vietnam.

Photo: Sheena Agarwal

Vu Huu Long of Vietnam Academy of Science & Technology, standing, has become a champion of big data and publicly available satellite imagery to forecast trends that can improve land use decision-making.

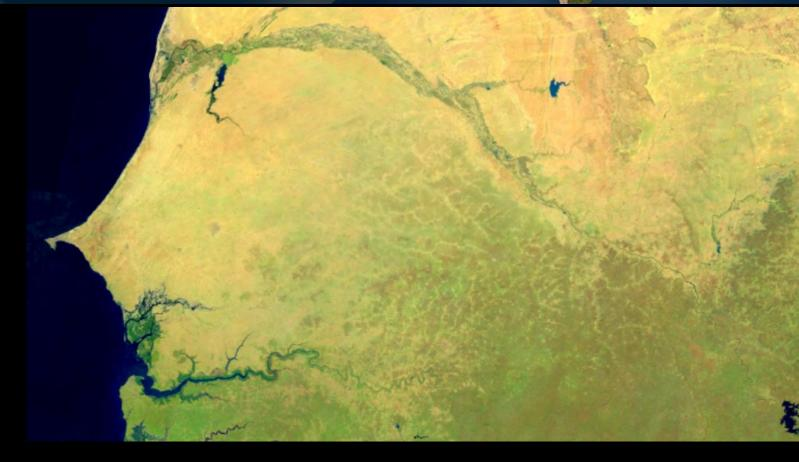


#### SERVIR-West Africa Need for regular monitoring of ephemeral water bodies



SERVIR-West Africa consortium leads TetraTech and AGRHYMET, along with consortium member Centre de Suivi Ecologique (CSE) in Senegal, are carefully documenting "needs," developing stakeholder maps, and designing an information service.

Goal: timely and accurate information on small ponds is made available through existing official channels (agro-pastoral bulletins, extension agencies, Agronomers & Veterinarians Without Borders, etc.), ultimately for improved rangelands mangement





May 2003



Jan 2004



Mar 2004



Feb 2013

#### SERVIR: Moving forward



- Reach more users with demand-driven products and services
- Connect more innovative and appropriate science to SERVIR
- Expand SERVIR networks through new strategic partnerships
- Improve sustainability of SERVIR at multiple levels

