National Aeronautics and Space Administration

Soil Moisture Active Passive Mission

SMAP

April 18, 2018 JPL, Pasadena NASA

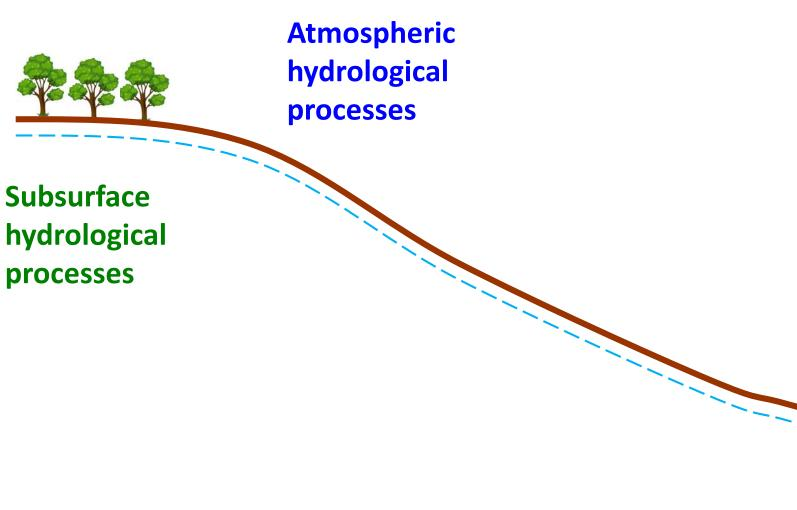
Estimating Basin-Scale Water Budgets with SMAP Level 2 Soil Moisture Data

> Randal Koster\*, Wade Crow, Rolf Reichle, and Sarith Mahanama

> \*GMAO, NASA/GSFC, Greenbelt, MD 20771; randal.d.koster@nasa.gov



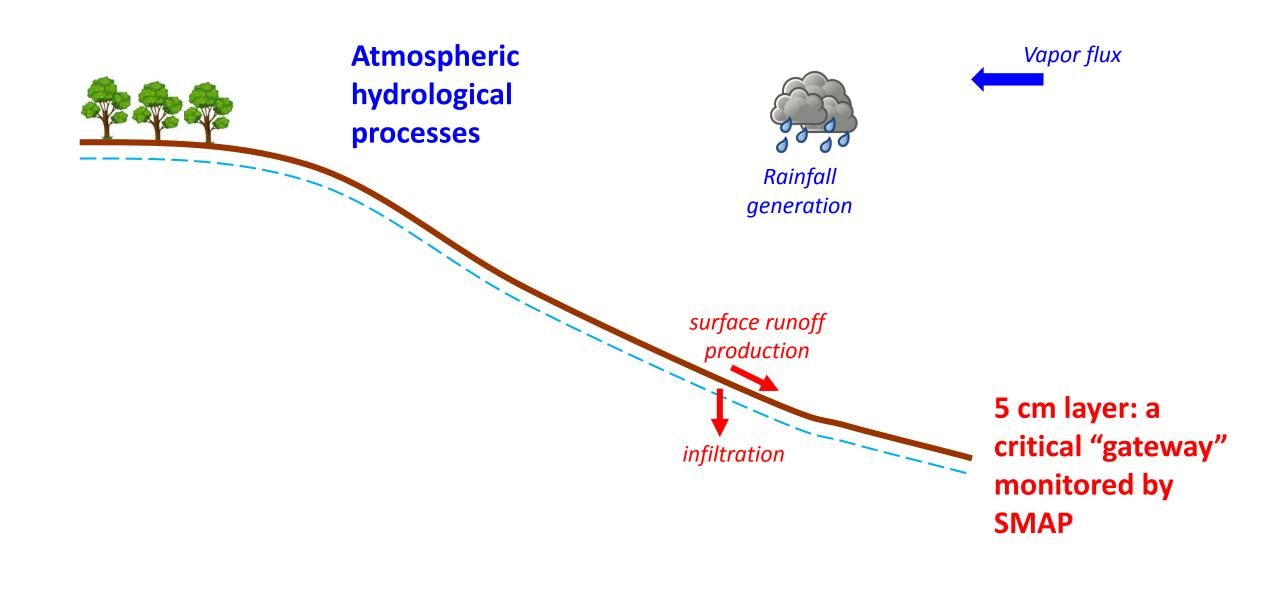




5 cm layer: a critical "gateway" monitored by SMAP

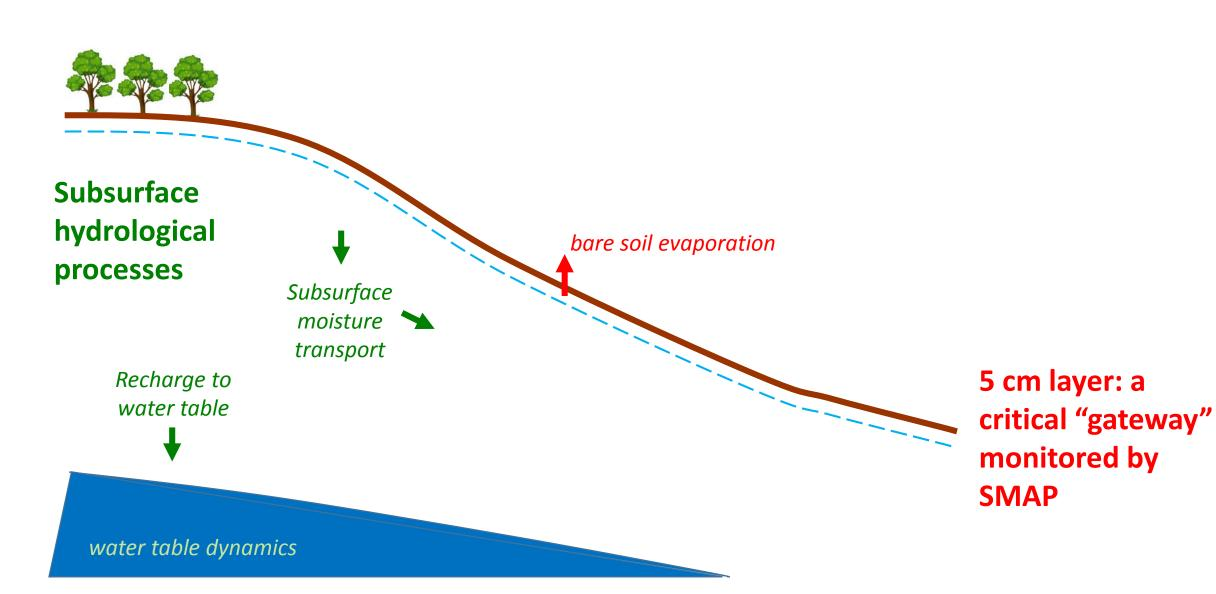






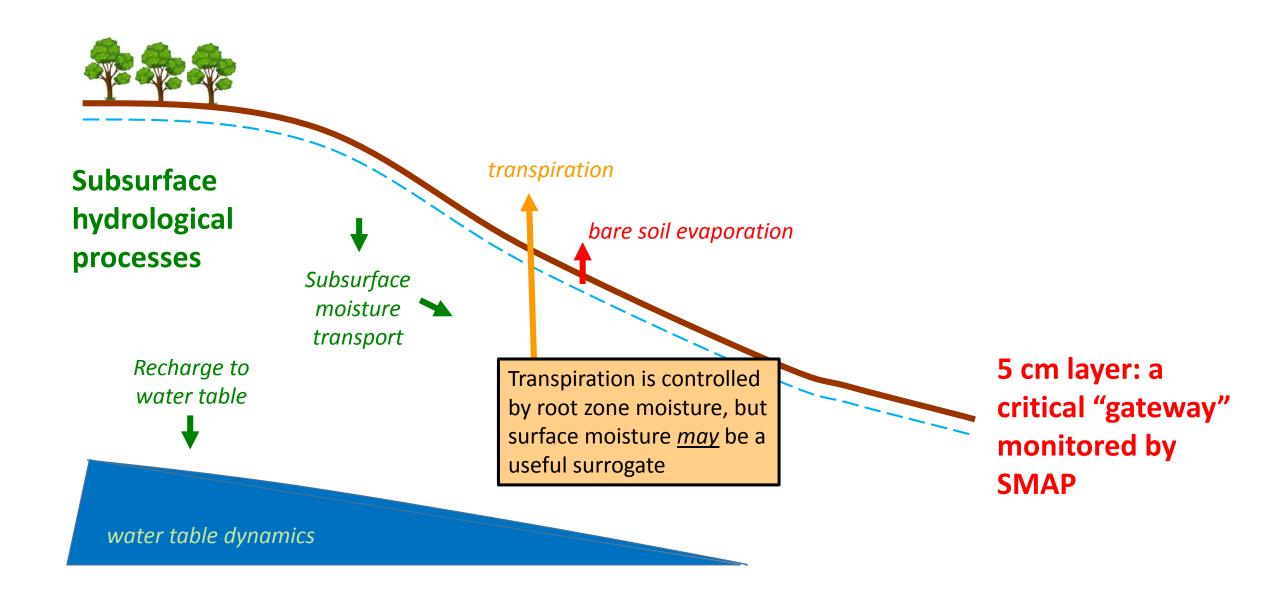










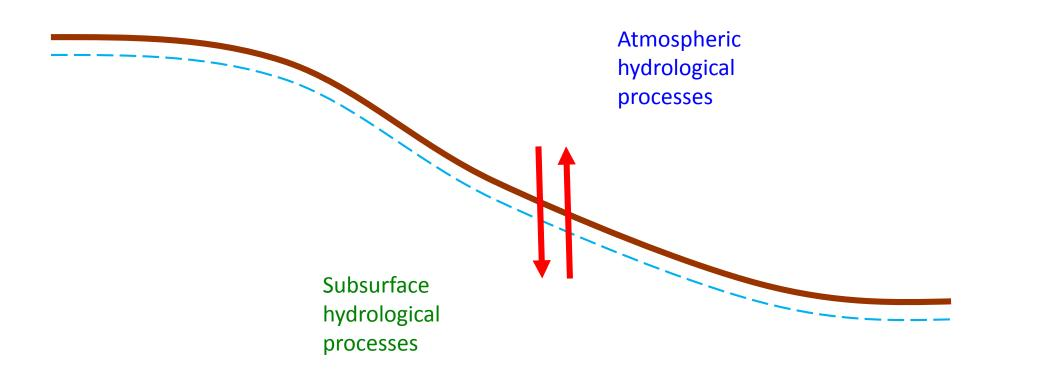






*Key point*: Because SMAP data monitor the "critical gateway", they contain information on many important hydrological processes.

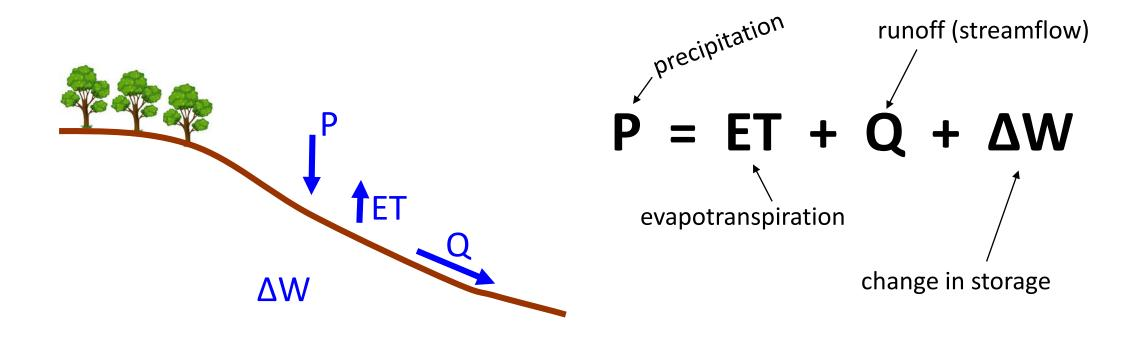
⇒ In essence, SMAP does more than just measure soil moisture...







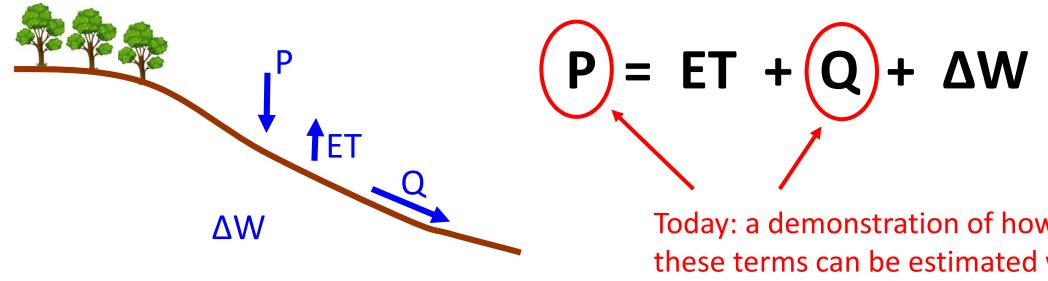
#### **Sample Hydrological Application:** Estimating terms in a basin's water balance.







#### **Sample Hydrological Application:** Estimating terms in a basin's water balance.



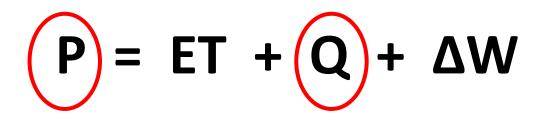
Today: a demonstration of how these terms can be estimated with SMAP soil moisture data

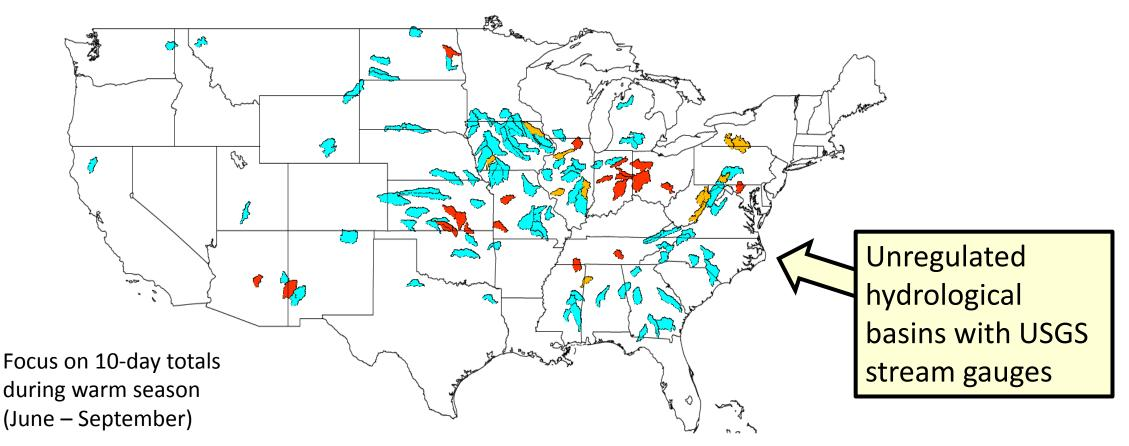
(not perfectly, but with <u>some</u> skill)





## Basin level analysis (to allow for joint calculation of P and Q)



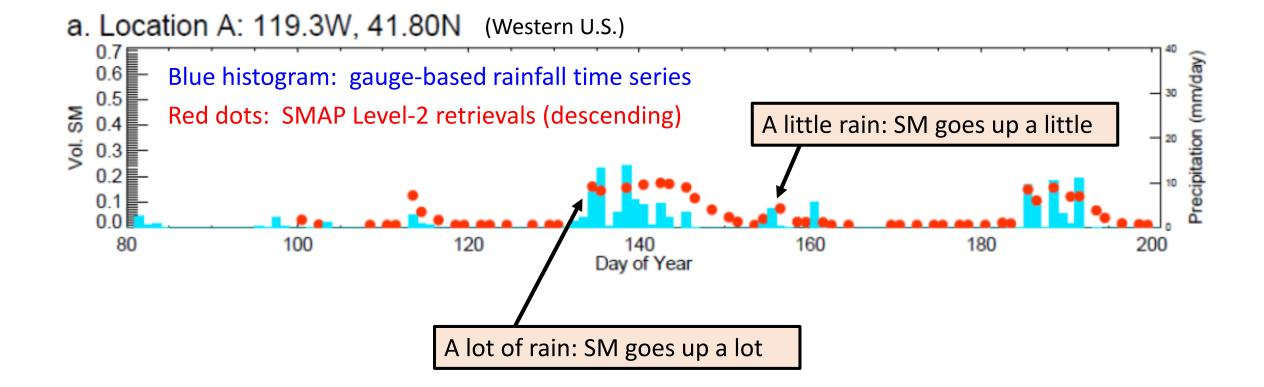






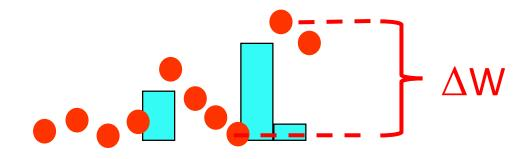
## **Step 1: Precipitation Estimation**

Notice: Rain gauge data and SMAP radiometer data generally look nicely consistent.









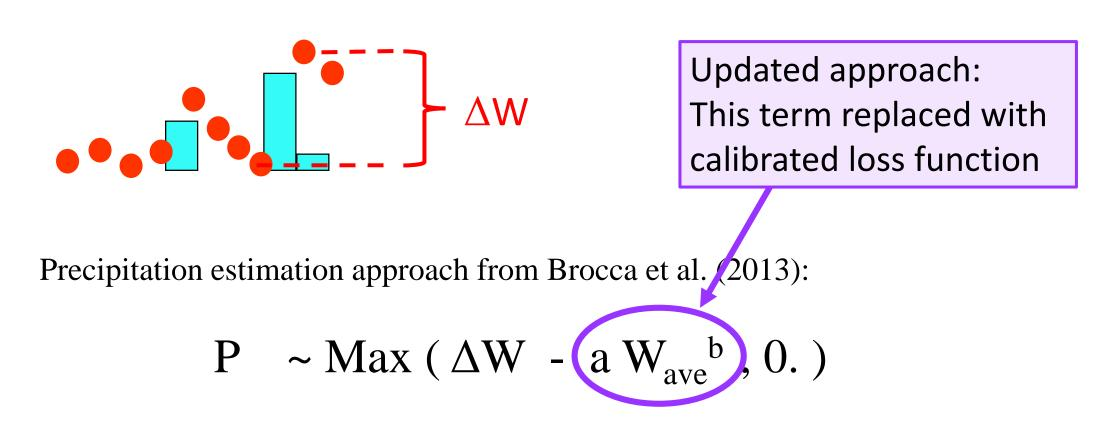
Precipitation estimation approach from Brocca et al. (2013):

P ~ Max (
$$\Delta W$$
 - a  $W_{ave}^{b}$ , 0.)

 $W_{ave}$  = average of the two consecutive retrievals





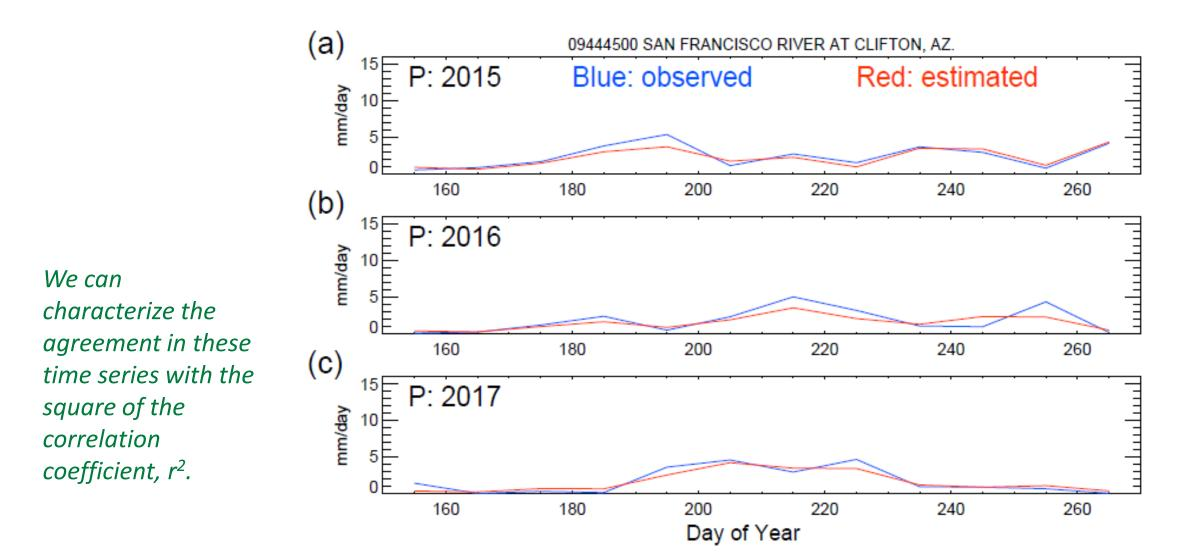


 $W_{ave}$  = average of the two consecutive retrievals





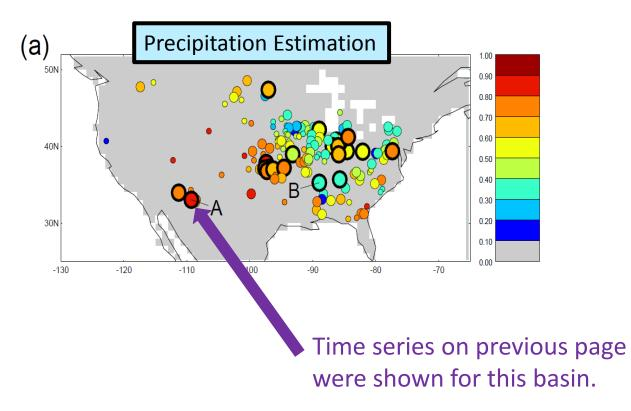
#### Some results! (One of the better estimations):







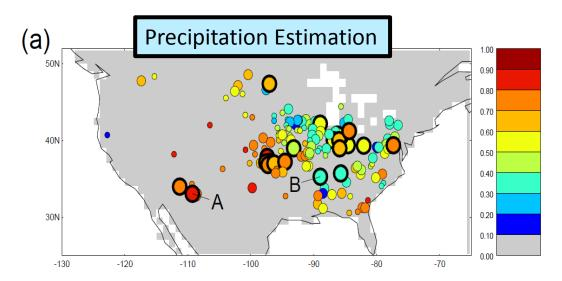
#### Basin level skill scores (time series of 10-day precipitation totals: r<sup>2</sup> vs observations)



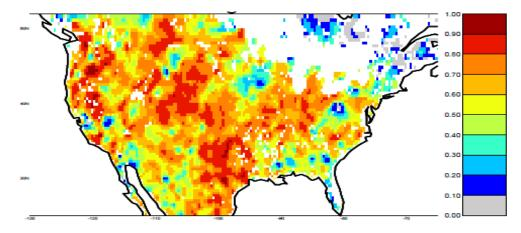




#### Basin level skill scores (time series of 10-day precipitation totals: r<sup>2</sup> vs observations)



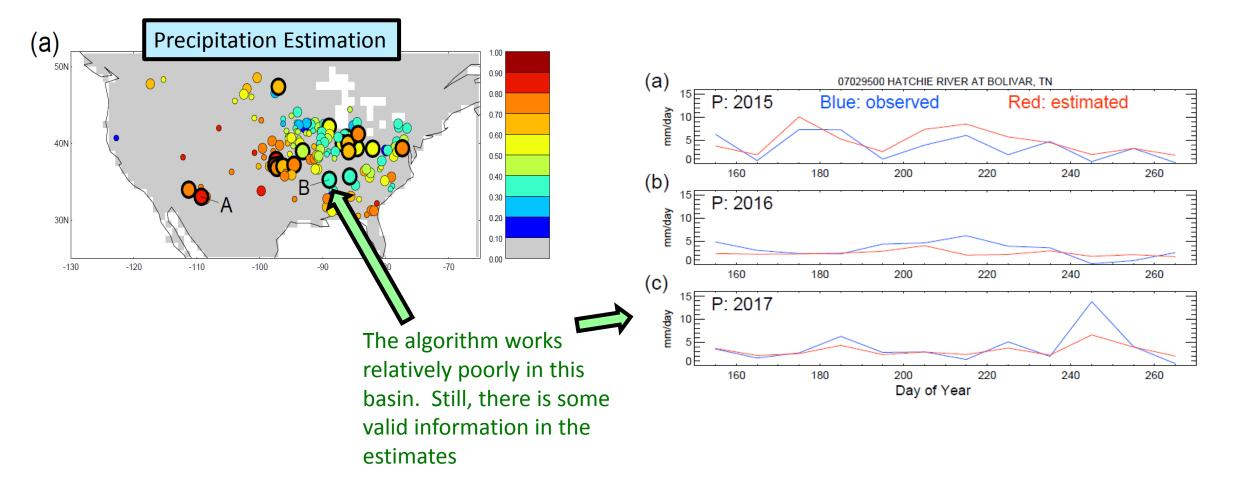
Aside: extending this analysis across the US, beyond "basins", indicates high skill throughout the west.







#### Basin level skill scores (time series of 10-day precipitation totals: r<sup>2</sup> vs observations)



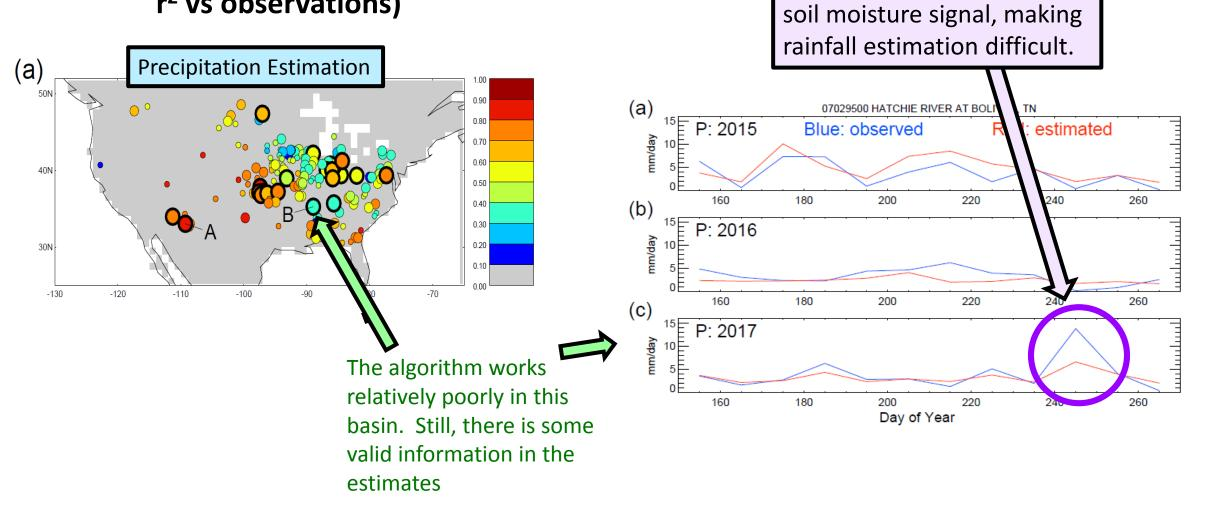




*Pardon the pun:* 

High rainfall saturates the

#### Basin level skill scores (time series of 10-day precipitation totals: r<sup>2</sup> vs observations)







## **Step 2: Streamflow Estimation**

## <u>Consider</u>:

The fraction of rainfall, P, that is converted to surface runoff, Q<sub>fast</sub>, increases with surface soil moisture, W<sub>surf</sub>:

 $Q_{fast} / P = f_1 (W_{surf})$ 

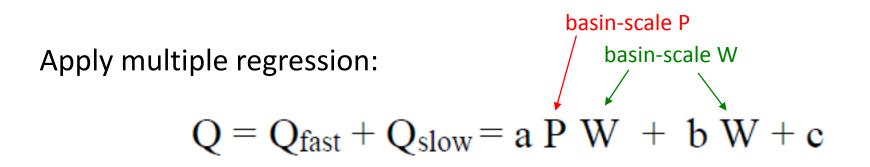


• Drainage of moisture, Q<sub>slow</sub>, to the water table (and eventually into streams) increases with increased soil moisture, W:

 $Q_{slow} = f_2(W)$ 







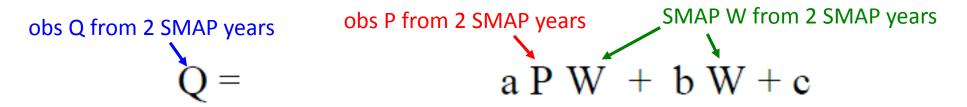
Note – in practice, more complex and accurate approaches would be used. This simple approach has the advantage, though, of demonstrating unequivocally that SMAP data hold relevant information.



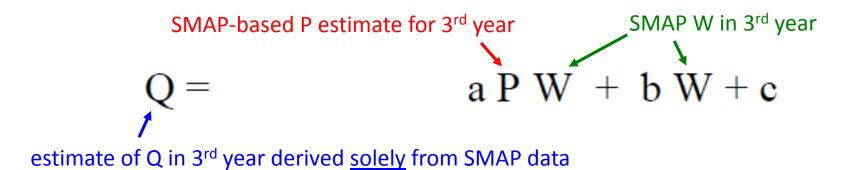


## **Cross-validate!**

Calibrate (i.e., find a, b, and c) using two years of observations:

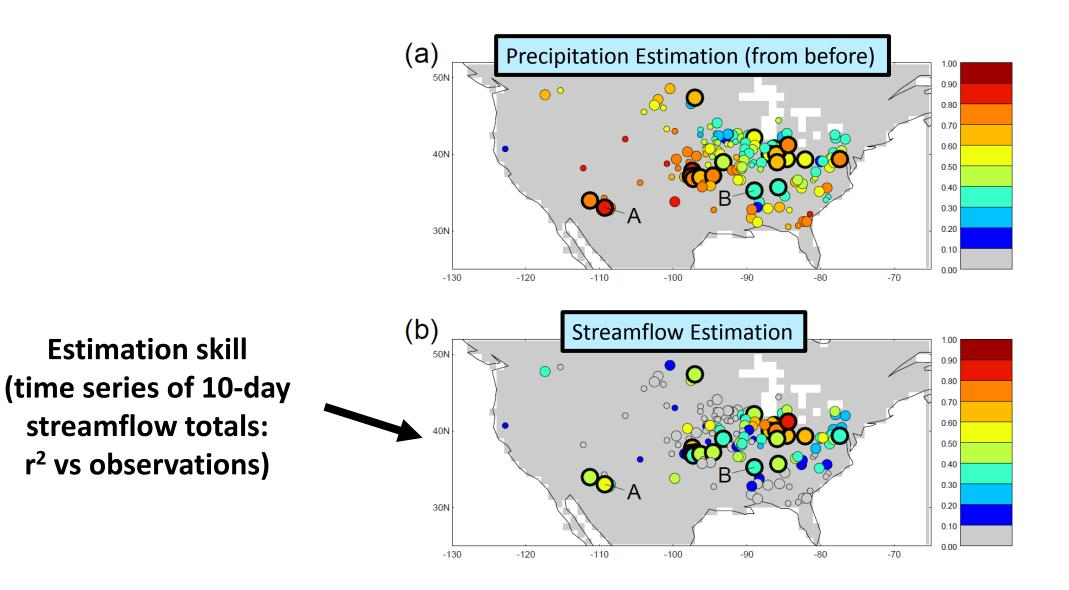


Validate against data from third year:



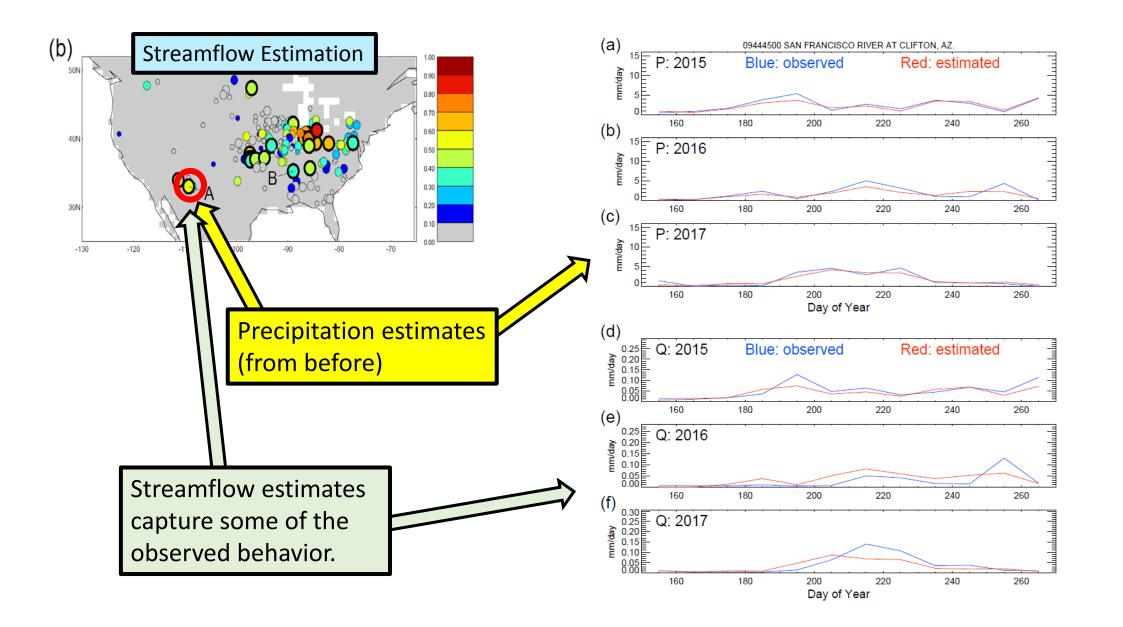






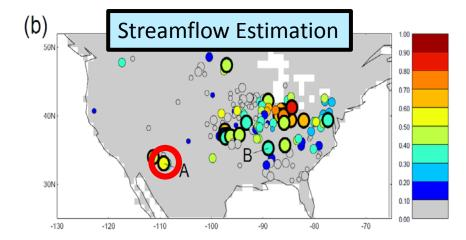


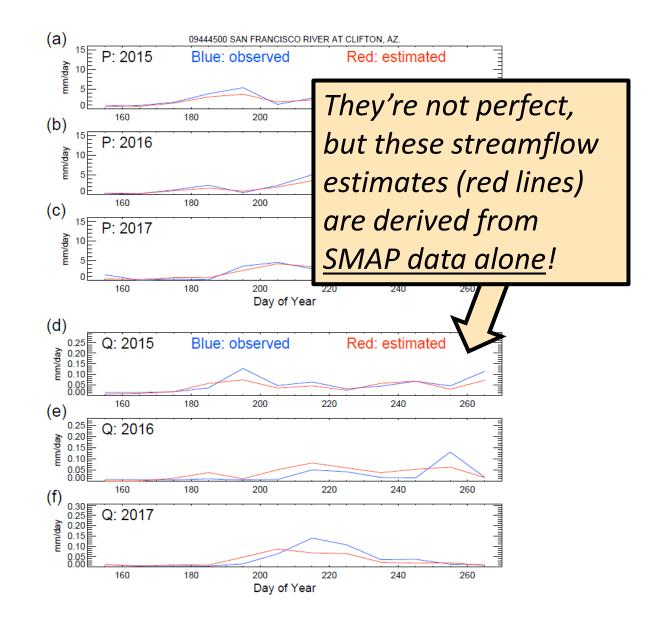






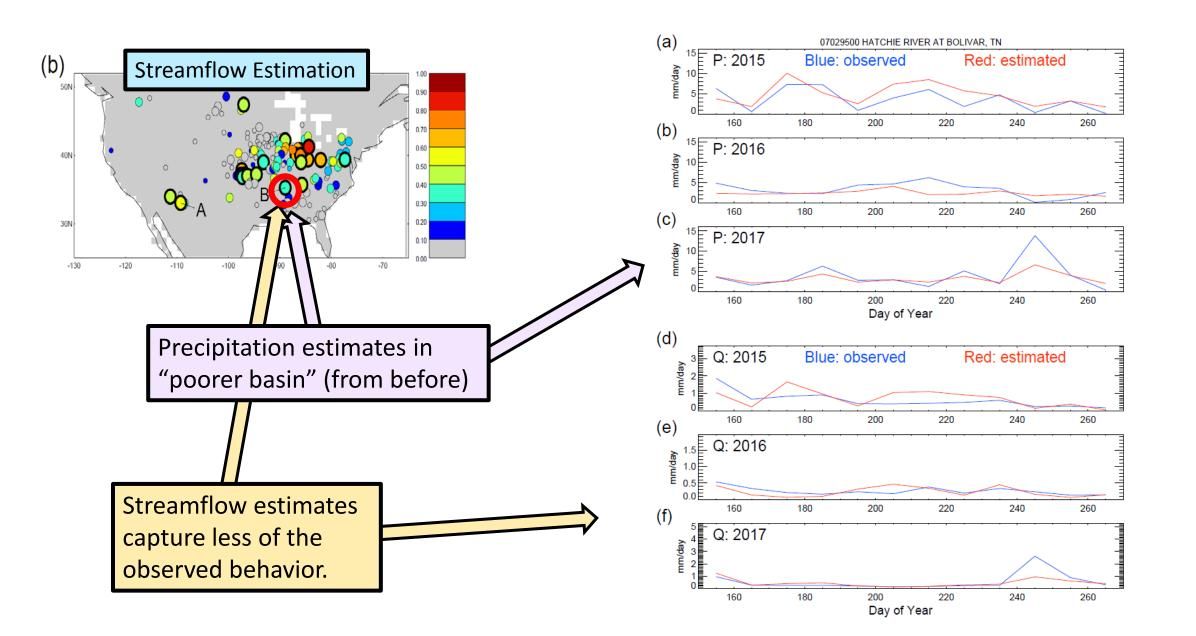






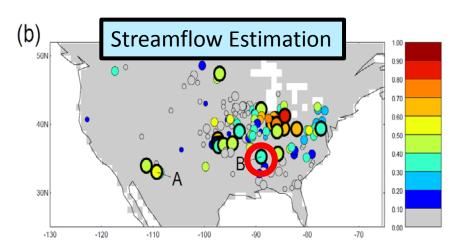


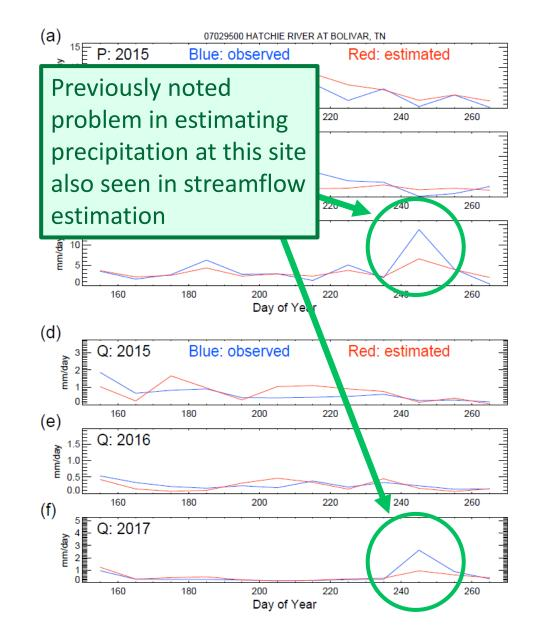










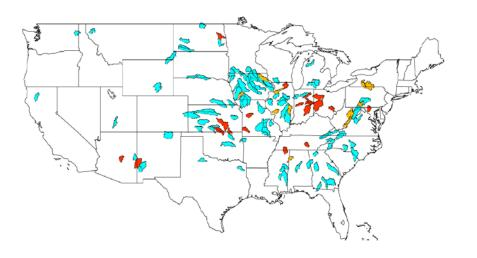


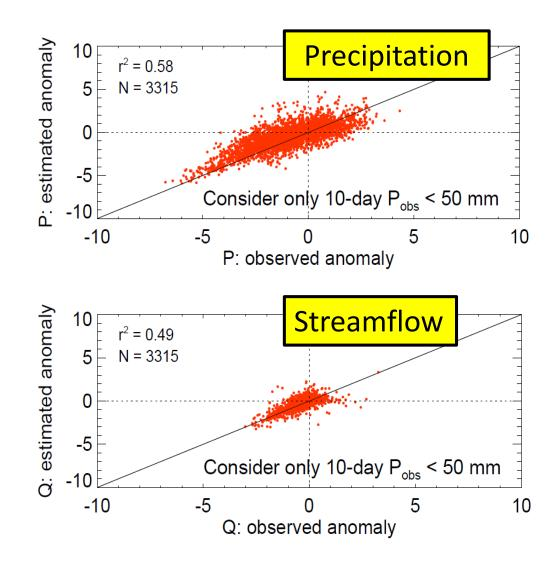


## **Inter-basin analysis**

AP SOIL MOISTURE

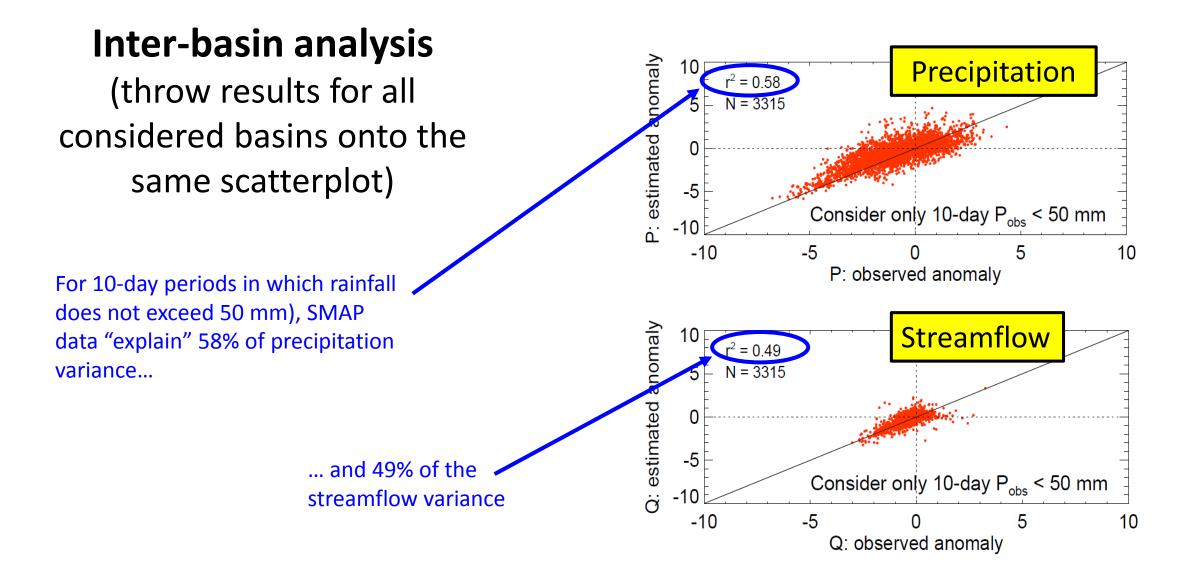
(throw results for all considered basins onto the same scatterplot)





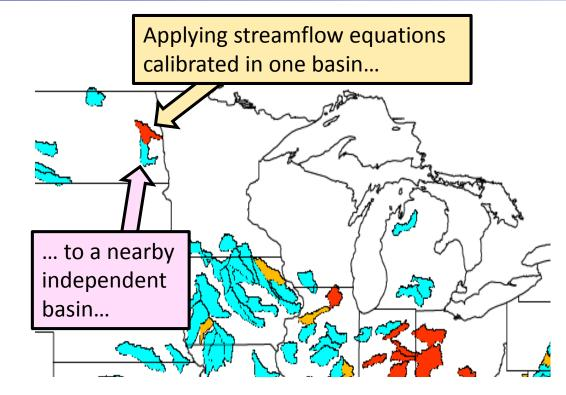




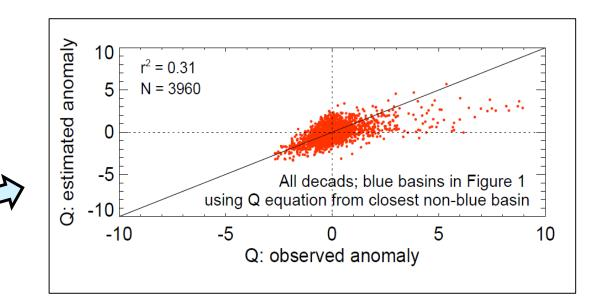








## **Transferability (streamflow)**



... produces streamflow estimates with some skill ⇒ there's hope for estimating streamflow in basins that never had a streamflow gauge.





## Main Finding:

The SMAP estimates of rainfall and streamflow are not perfect, but they do contain relevant information.

At the very least, they should prove useful for constraining, or otherwise contributing to, rainfall and streamflow estimates obtained with more conventional approaches.





#### A final comment...

Obvious question: What is the potential for examining other basin water budget components?

$$P - E - Q - \Delta storage = 0$$

We know that evapotranspiration is a strong function of soil moisture ⇒ SMAP data could, in theory, be used to estimate it. SMAP actually measures directly some of the storage change.

⇒ The potential for estimating the other components as well is indeed there.





Extra Slides

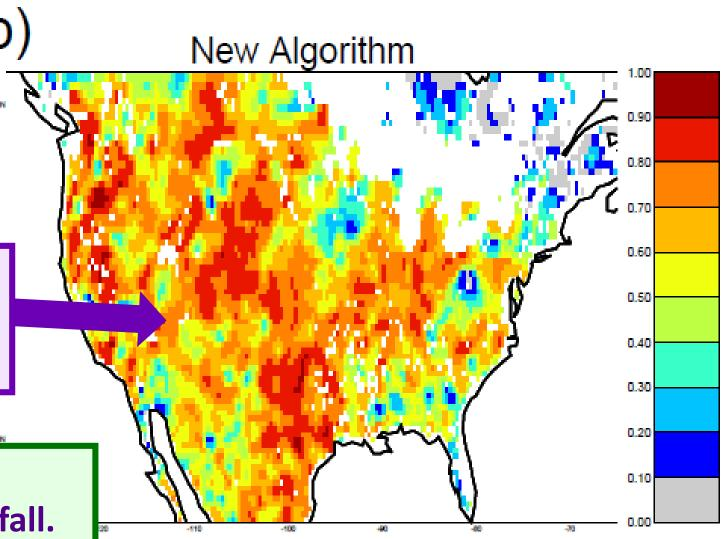
Skill (r<sup>2</sup>, vs rain gauge observations) of ~100 km, 5-day precipitation estimates

Calibrate: using P observations in June -September of 2015-2016

Validate (map on right): June – September of 2017

SMAP-based precipitation estimates are accurate! (At least to some degree...)

> ➡ We <u>can</u> use SMAP data to estimate rainfall.



GMAO





# Aggregate 10-day gridded precipitation estimates across hydrological basin of interest

## ⇒ hydrological basin precipitation estimates.

(Cross-validate:

- -- Use 2015,2016 data to calibrate model for 2017 estimates.
- -- Use 2015,2017 data to calibrate model for 2016 estimates.
- -- Use 2016,2017 data to calibrate model for 2015 estimates.)





#### **Basic idea:**

We have already shown that precipitation rates, P, can be estimated with SMAP Level 2 data (Koster et al., 2016):

 $\mathsf{P} = \mathsf{F}_1(\mathsf{W}_{\mathsf{SMAP}})$ 

Wade has also shown that SMAP data contain information on the ratio of runoff, Q, to precipitation (Crow et al., 2017):

 $Q/P = F_2(W_{SMAP})$ 

Logically, then, runoff (streamflow) itself should be extractable from SMAP data:

 $Q = F_3(W_{SMAP})$