Early Operational Activities with the Geostationary Lightning Mapper

Geoffrey T. Stano^{1,2}, Matthew R. Smith^{1,3}, Christopher J. Schultz^{1,4}, Paul J. Meyer^{1,4}, and Kevin M. McGrath^{1,5}

¹NASA Short-term Prediction Research and Transition Center (SPoRT), Marshall Space Flight Center, Huntsville, Alabama, United States

²ENSCO, Inc.,

³Earth System Science Center, University of Alabama in Huntsville,

⁴Marshal Space Flight Center, Earth Science Division,

⁵Jacobs Technology, ESSSA Group

52nd Canadian Meteorological and Oceanographic Society Congress

Halifax, Nova Scotia

12 June 2018



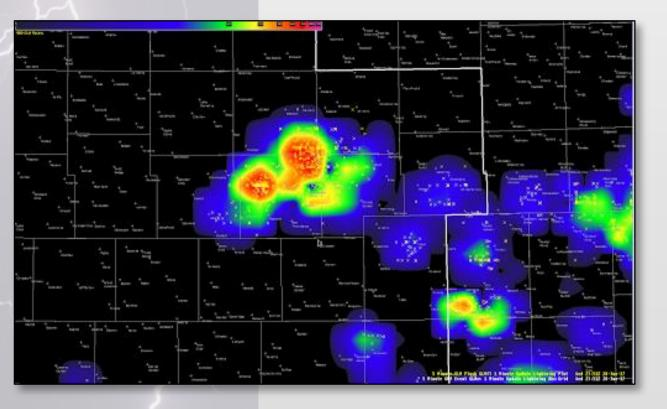
LENSCO

A Short Outline

- Role with the GOES-R Proving Ground
- Goals of an operational assessment
- Early, potential uses (examples)
- Future Work



Role With the GOES-R Proving Ground

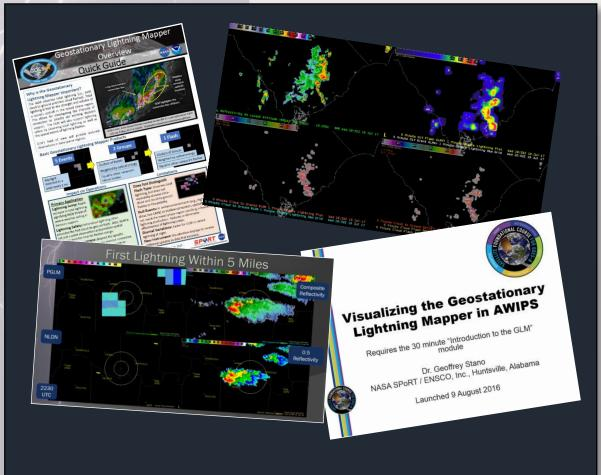


Sample of GLM event density with flash centroid points. (Preliminary, non-operational)

- Liaison to the U.S. National Weather Service for NASA SPoRT
 - Work with multiple operational partners
- Serve as GLM liaison for GOES-R
 - Focus on training
 - Focus on operational applications
- Work to advocate for operational needs
- Greatly supported by co-authors in developing quality training material



Goals of the Operational Assessment

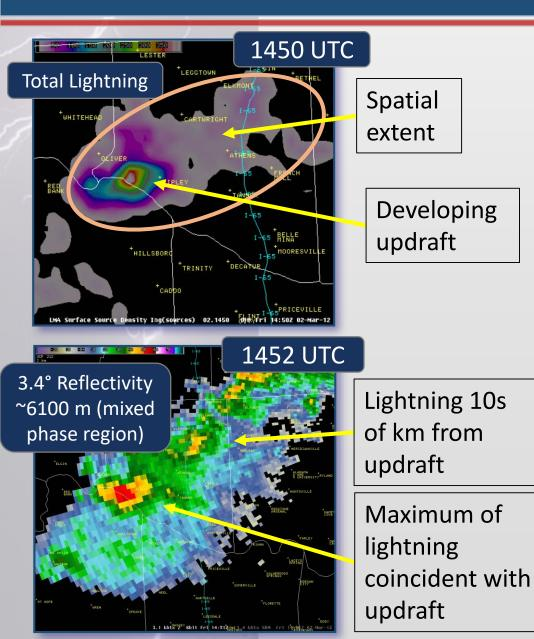


- Provide initial training
- Variety of geographic and forecast needs
- Evaluate GLM in day-to-day operations
- Compliment other Proving Ground work
- Identify uses (more than just severe weather)
- Identify forecaster-requested training
- Identify forecaster-requested "products"
- Incorporate forecaster examples into an applications library for training



Examples of initial training material.

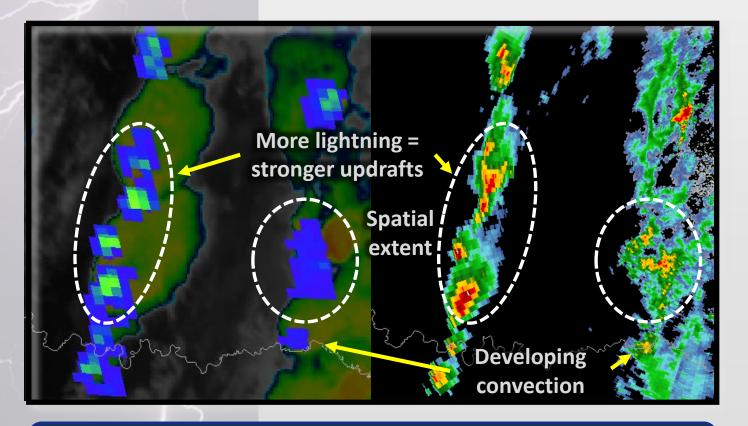
Total Lightning



- Total lighting = cloud-to-ground **and** intra-cloud
- Physical reasoning for total lightning
 - Charging occurs in mixed phase region
 - Larger, stronger updrafts = more total lightning
- Advantages
 - Intra-cloud often precedes first cloud-to-ground
 - Total lightning proxy for storm strength
 - Monitor convective development / weakening
 - Observe the spatial extent
- Early training matches GLM to forecaster _____conceptual model
 - Builds trust in GLM, particularly for data sparse areas



GLM Capabilities: Monitor Convection

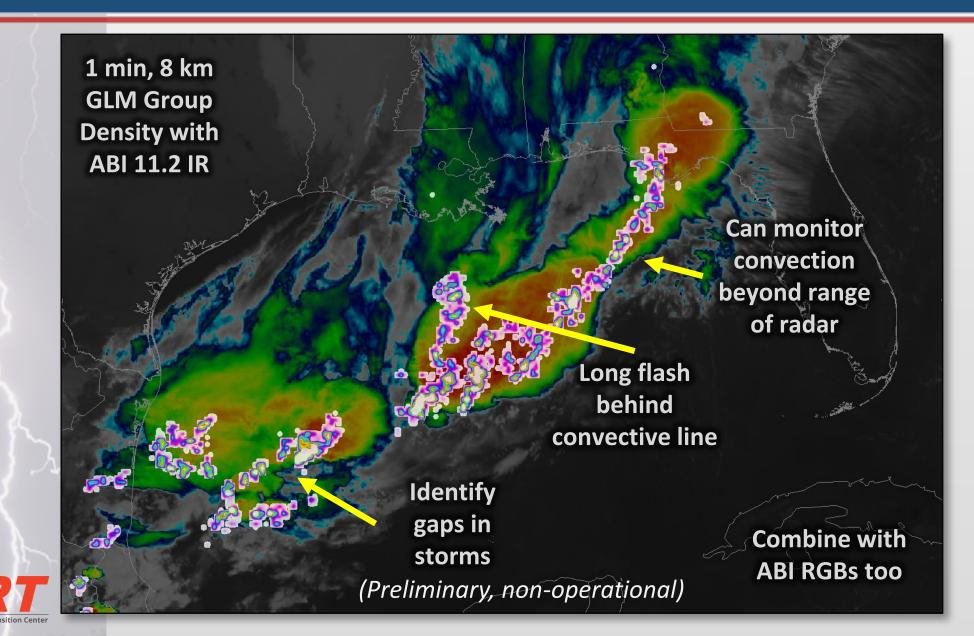


Example of GLM flash extent density overlaid on 10.3 micron ABI IR (left) compared to radar reflectivity (right)

- Identify spatial extent of lightning
 - Can extend well into the stratiform region
 - Signify possible updates to convective SIGMETs?
- Monitor convective updrafts
 - Train in regions with radar to earn trust
 - Use GLM alone in data sparse regions
 - Identify convective / nonconvective
 - Monitor development



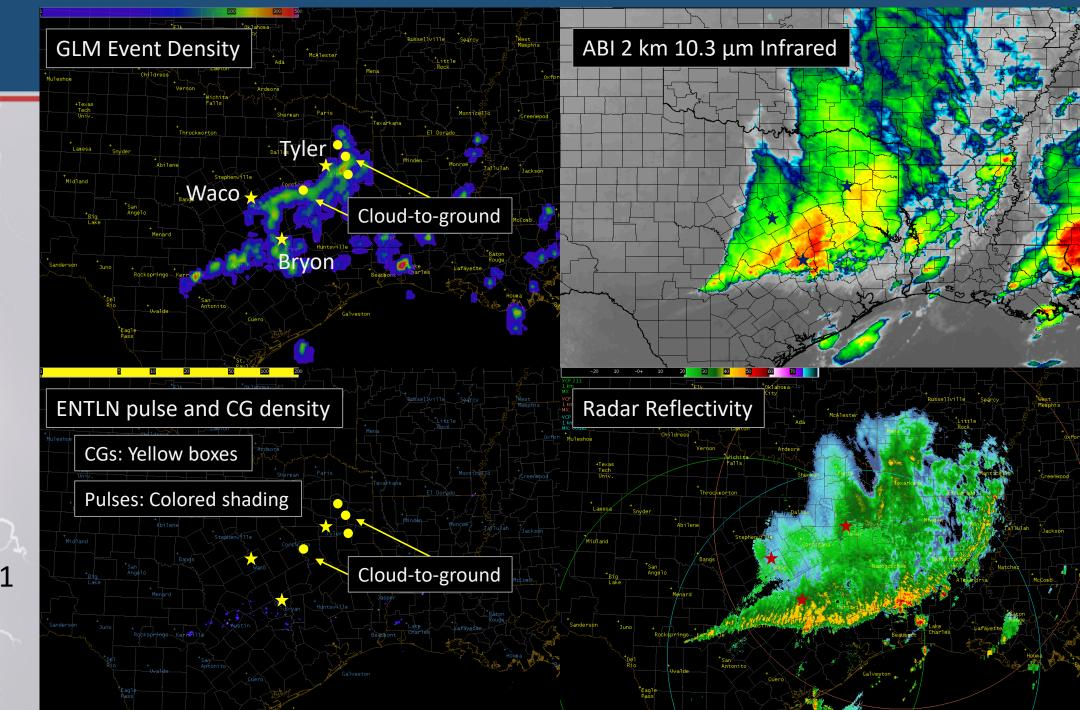
Data Sparse Region (Gulf of Mexico)



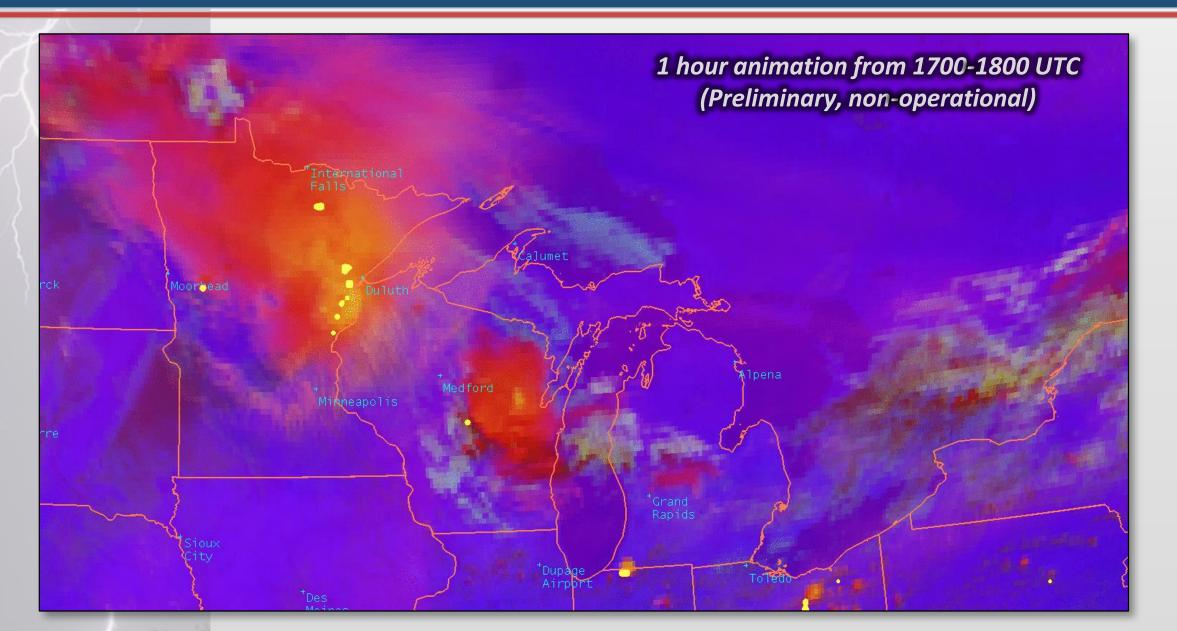


Lightning Safety


- Flash extended 100+ miles
 GLM "connects the dots" –
 - Earth Networks individual obs part of 1 contiguous flash



Long Flash Example Animation (Lightning Safety)



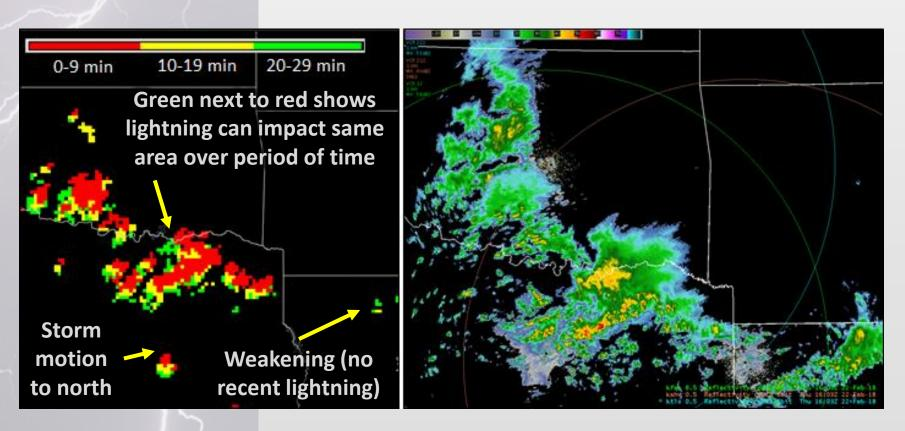
Dealing with Parallax



Will need to note the difference over Ontario and Nova Scotia

One minute GLM observations with NLDN and Earth Networks over southeast Alberta and southwest Saskatchewan

GLM Capabilities: The "stoplight" product

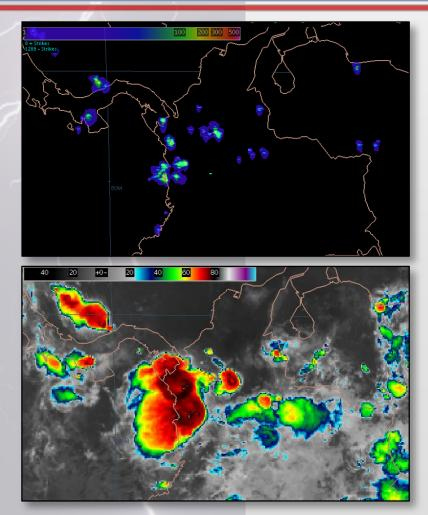


Example of the GLM stoplight product (left) with radar reflectivity covering 30 minutes from 1743-1813 UTC on 7 March 2018.



- New SPoRT ability
- Collaboration with local emergency managers
- Based on 30 min rule
- Show location and age of lightning obs in a single image
 - 0-9 min (red)
 - 10-19 min (yellow)
 - 20-29 min (green)
- Early reviews suggest not using green (may suggest safe)

Future Activities / Acknowledgements



- Continue developing Proving Ground training
- Conduct GLM assessment (Summer 2018)
- Conduct assessment with local emergency managers
- Collaborate on GLM uses with aviation partners
- Develop GLM applications library examples (from forecasters!)
- New visualizations (GLM stoplight)
- Investigate using optical energy observations
- Many thanks to the GOES-R Proving Ground for funding

GLM event density with flash centroid points (top) with ABI 11.2 micron IR (bottom) (Preliminary, non-operational)





Questions?

