Development of a Global Evaporative Stress Index Based on TIR and MW LST

Christopher Hain

NASA, Marshall Space Flight Center

Martha C. Anderson, Feng Gao

USDA-Agricultural Research Service Hydrology and Remote Sensing Laboratory Beltsville, MD

Jason Otkin

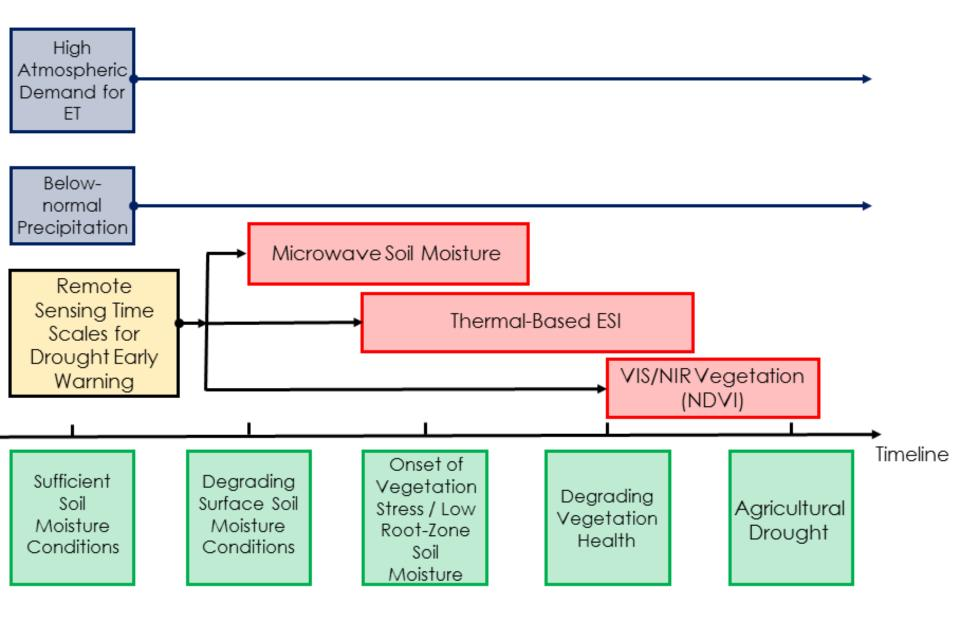
Thomas Holmes NASA-GSFC Brian Wardlow, Mark Svoboda

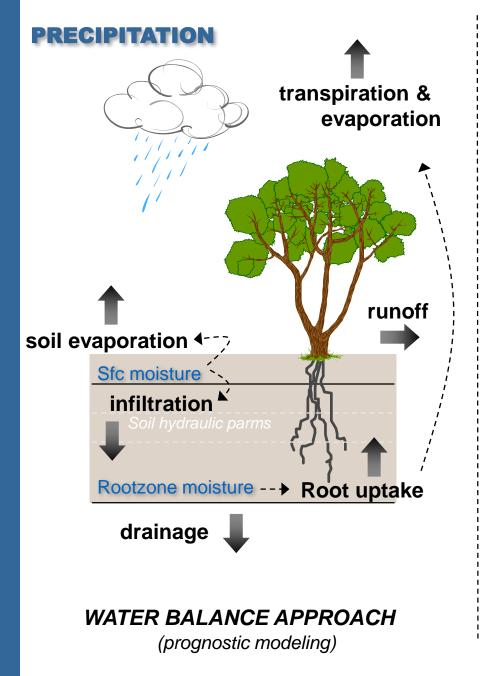
Inbal Becker-Reshef, Brian Barker

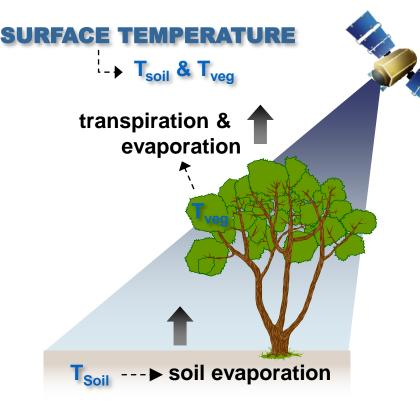
U. of Maryland

Robert Tetrault USDA-FAS

Example of the Evolution of Agricultural Drought







Given known radiative energy inputs, how much water loss is required to keep the soil and vegetation at the observed temperatures?

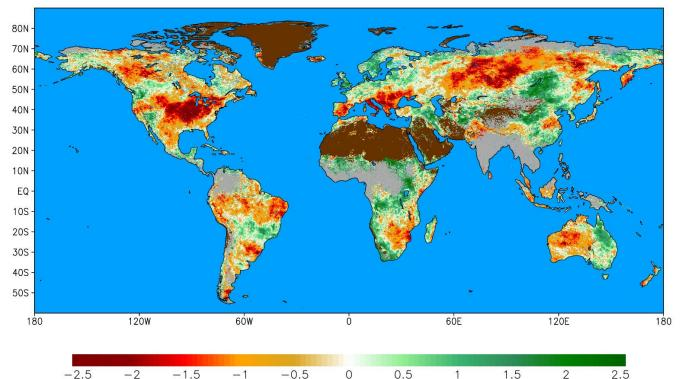
ENERGY BALANCE APPROACH

(diagnostic modeling)

ALEXI ESI represents temporal anomalies in the ratio of actual ET to potential ET.

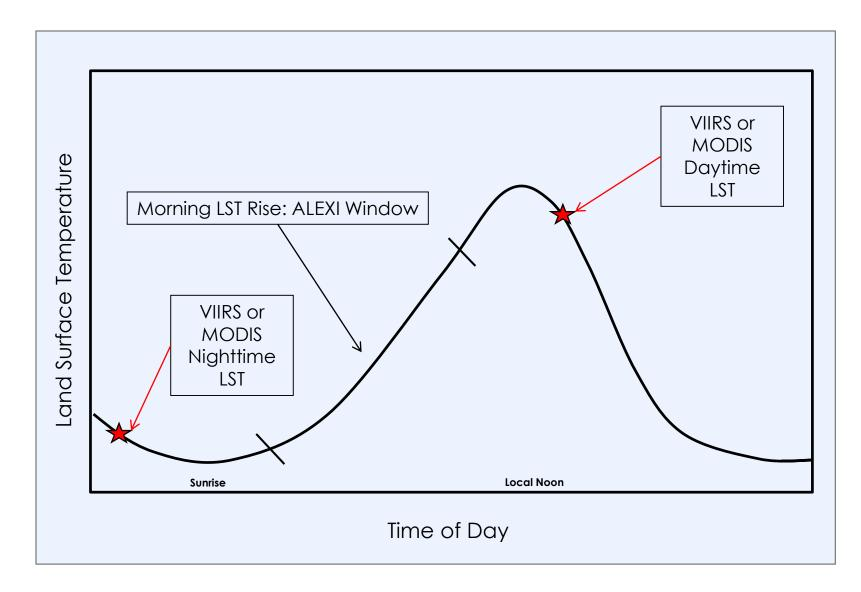
Benefits:

- **ESI does not require precipitation data**, the current surface moisture state is deduced directly from the remotely sensed LST. This is especially important in regions with minimal in-situ precipitation monitoring.
- ESI can provide an effective early warning signal of impending agricultural drought. Signatures of vegetation stress are manifested in the LST signal before any deterioration of vegetation cover occurs that could be picked up by traditional indices such as NDVI
- **ALEXI ESI inherently includes non-precipitation related moisture signals** (such as irrigation; vegetation rooted to groundwater; lateral flows) that need to be modeled a priori in prognostic LSM schemes.



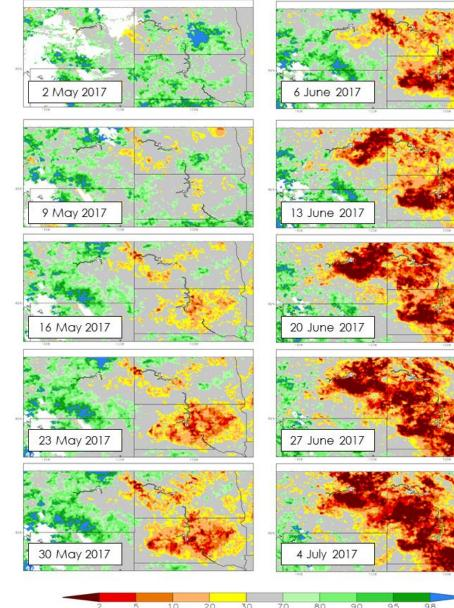
Supplementing ALEXI Capabilities with Polar Orbiting Sensors

A technique has been developed and evaluated using GOES data to train a regression model to use day-night LST differences from MODIS to predict the morning LST rise needed by ALEXI.



Thermal LST Observations **MODIS** Terra **MODIS** Aqua NPP VIIRS MW Ka-Band LST Observations TRMM SSMI AMSR-E Windsat GCOM-W1 **GPM** Core GCOM-W2 FY-3B SSMIS 2012 2008 2010 2014 2018 2004 2006 2016 2000 2002

North Central US Flash Drought of 2017



USDM:

D4

D3

D2

D1

DO

precipitation deficits,
high temperature anomalies;
strong winds;
Anomalous incoming solar radiation.

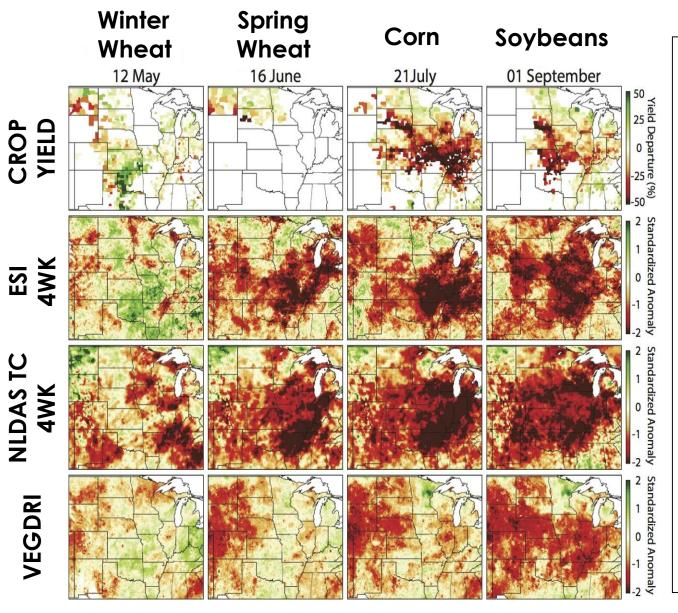
typically driven by:

ESI has the potential to provide an early warning component during such events as water stress is able to be detected in the LST signal before degradation in the vegetation health occurs.

Flash drought are rapid onset events

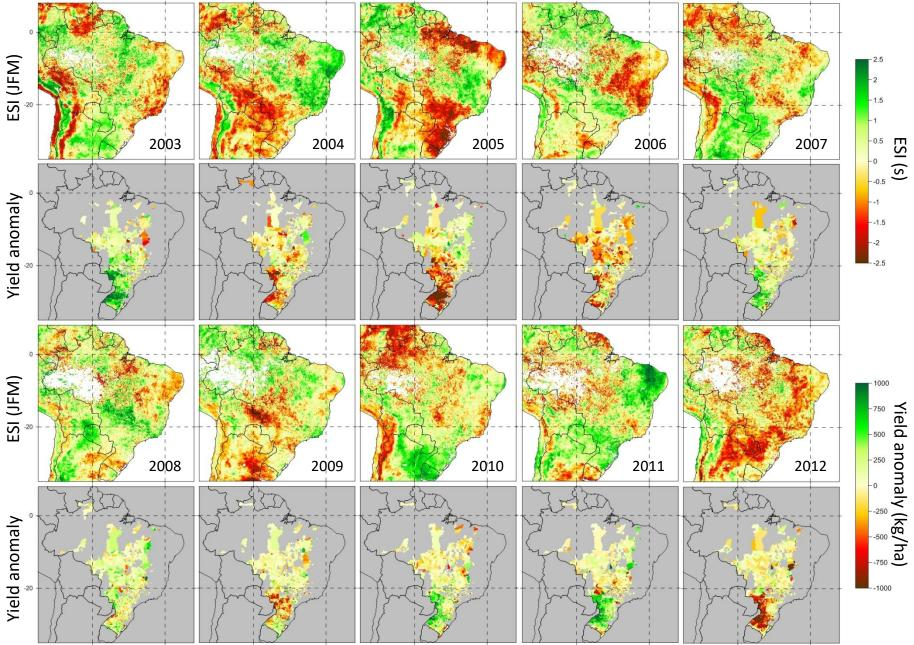
While providing information about actual vegetation stress and not just the potential for vegetation stress (e.g., PET-driven drought indicators).

Early Warning Metrics for Onset of Vegetation Stress



- Examine drought conditions during critical crop stages
- Strong relationship between wheat yield and the ESI and VegDRI during critical crop stages
- NLDAS has strong (weak) relationship to corn/soybeans (wheat) yield
- ESI had strongest correlation to the wheat, corn, and soybean yield departures

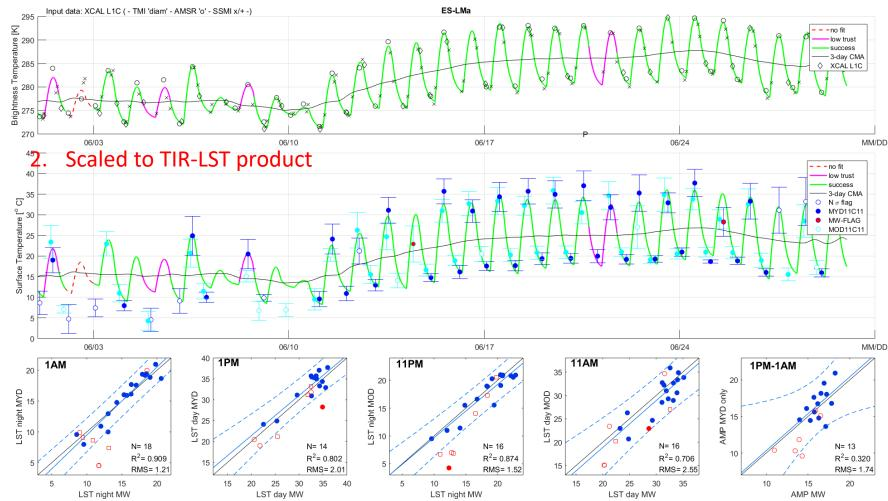
ANNUAL MUNICIPAL LEVEL SOYBEAN YIELD ANOMALIES



* Figure provided by Martha Anderson

The synergy between TIR and MW observations is further being exploited by the development of LST observations from MW observations (Ka-band).

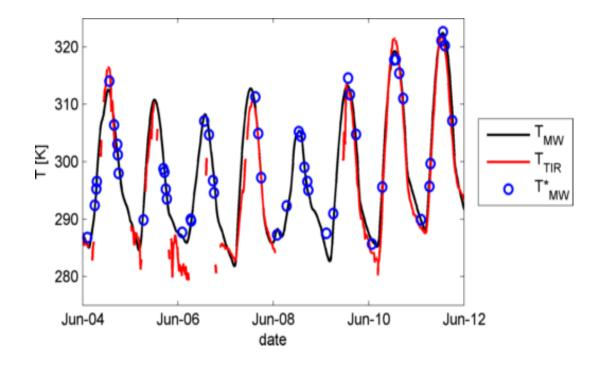
1. Diurnal Cycle fitted to Brightness Temperatures



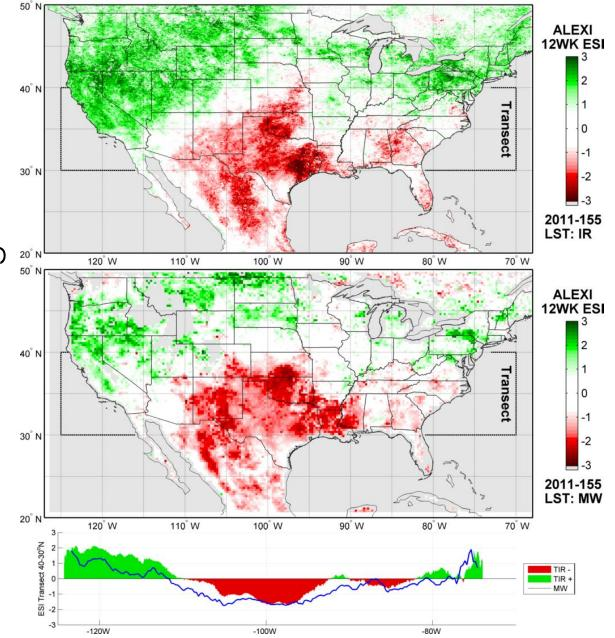
3. Feed MW-LST into ALEXI ET retrieval and use exactly as TIR-LST product

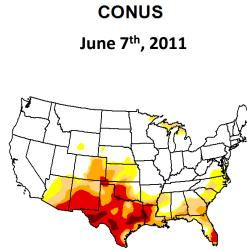
The integration of MW LST into a coupled TIR/MW ALEXI system will allow for retrieval of surface fluxes under cloud cover (where TIR-only retrievals are not possible).

This capability fills in a significant gap in a TIR-only system over tropical equatorial regions where clear-sky retrievals may only be possible 1 to 3 times per month, particularly during the wet season .



Anomaly analysis with MW-ALEX ESI 12week moving window





U.S. Drought Monitor

<u>Transition Strategy</u>:

- Thermal-only ESI is already being produced weekly in near-real-time mode at NASA SPoRT – data is available to stakeholders via ftp.
- Merged TIR+MW ESI will be ready for near-real-time production at NASA SPoRT in spring 2019.
- NASA SPoRT will continue to support near-real-time production during the project life cycle while internal funding requests are submitted at NOAA NESDIS to facilitate inclusion of the global ESI into the operational GET-D processing system.
 - Feasibility of Google Earth Engine Integration

New stakeholders:

- NASA SERVIR ESI will be available to all SERVIR hubs in Fall 2017 via SERVIR's ClimateSERV platform.
- Regional partners in Czech Republic, Brazil, India, Canada supporting drought monitoring activities

LST-Based Drought Indicators

- Diagnostically captures non-precipitation related moisture sources/sinks (irrigation, shallow groundwater, drainage)
- Provides early warning of on-set of actual vegetation stress
- Provides information about current soil moisture state without the need for knowledge of antecedent precipitation

<u>Contact</u>:

Christopher Hain (<u>christopher.hain@nasa.gov</u>)

Martha Anderson (martha.anderson@ars.usda.gov)