River Flood Prediction Using a Long Short-Term Memory Recurrent Neural Network

Andrew T. White¹, Kristopher D. White², Christopher R. Hain³, Jonathan L. Case⁴

¹University of Alabama in Huntsville/NASA MSFC SPoRT

²NWS/NASA MSFC SPoRT

³NASA MSFC SPoRT

⁴ENSCO, Inc./NASA MSFC SPORT





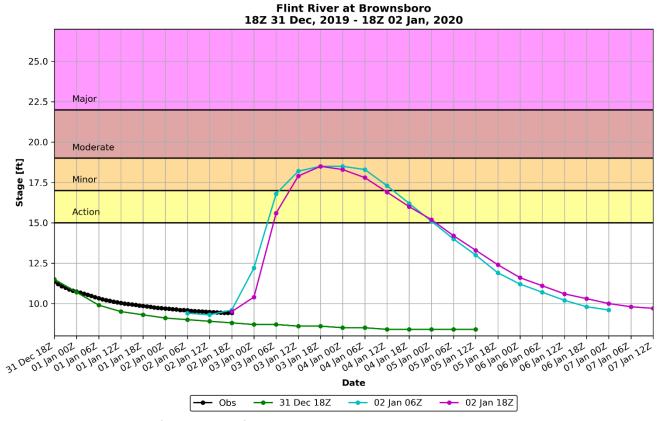






Background

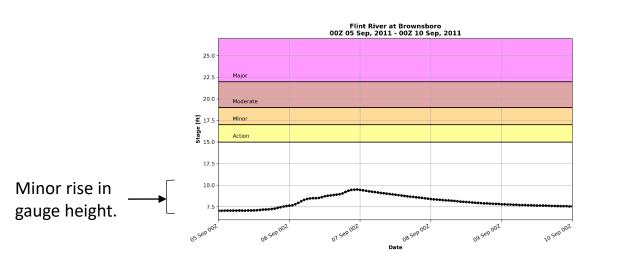
- During approaching flooding events, NWS offices rely on their River Forecast Center (RFC) to produce river gauge height predictions.
 - Typically, precipitation is only accounted for in the forecast out to 1 or 2 days.
 - Forecasts are only available for deemed "forecast points"
- Without rainfall forcing, forecasters have to rely on "rules of thumb"

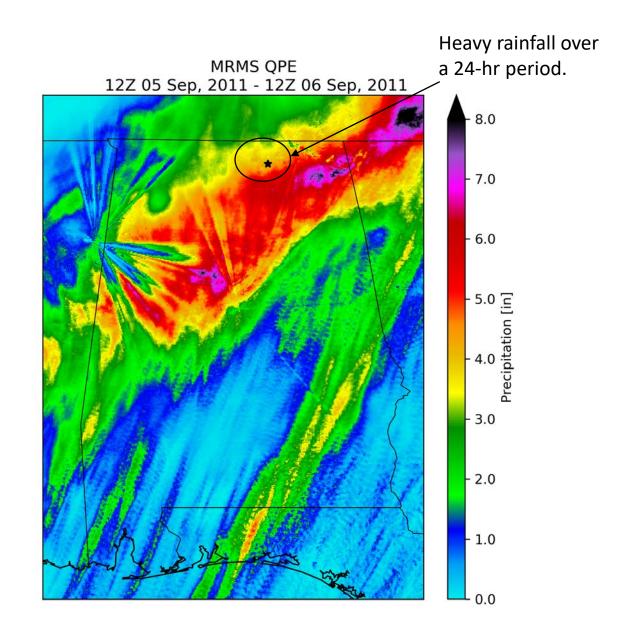


RFC forecasts for the Flint River in Northern Alabama.

Flood Forecasting

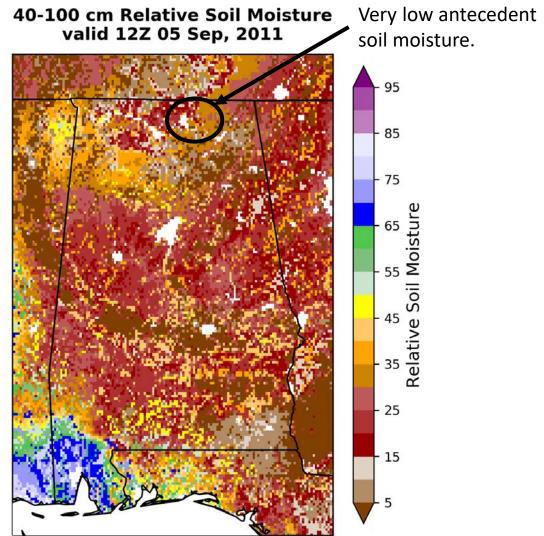
- ➤Tropical Storm Lee case study
 - Heavy rainfall was forecasted over North Alabama.
 - Widespread river flooding was forecasted.
 - ≻Very little flooding was observed.





Importance of Soil Moisture

- Rainfall alone is not enough to infer flood potential.
 - Soil moisture conditions control rainfall infiltration rates.
- Incorporation of SPoRT-LIS into flood forecasting.
 - Analyze pre-storm soil moisture conditions.



Forecasting Challenges Remain

While incorporation of soil moisture in flood forecasting has been beneficial, uncertainties remain.

>Which soil layer is most important?

> 0 − 10 cm, 10 − 40 cm, 40 − 100 cm, 100 − 200 cm, 0 − 200 cm

>Are there a critical values at which flooding becomes more likely?

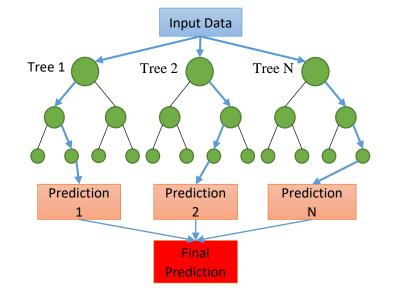
➤How fast does soil moisture change?

> What type of soil is located in the basin of interest?

Machine Learning

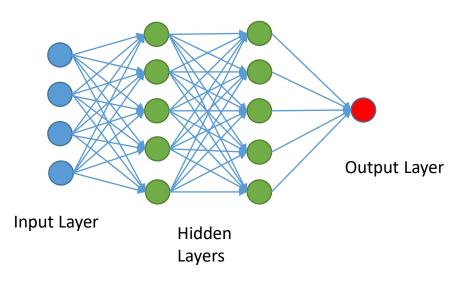
Machine learning consists of finding statistical relationships to go from an input(s) to an output.

> The developed relationships are learned from the data.



► Random Forest

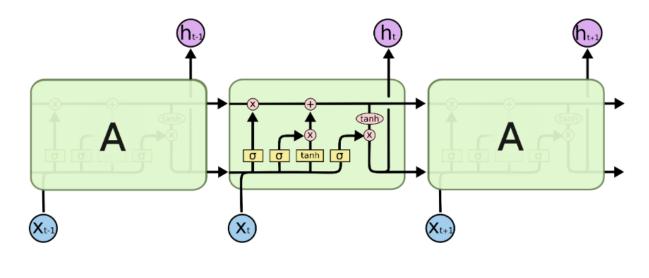
➢Neural Network



Long short-term memory (LSTM) model

➤Type of Recurrent Neural Network (RNN)

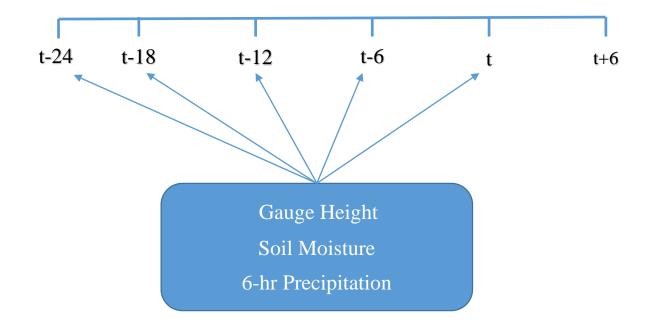
- Composed of several, connected networks which are timedependent.
- ➢ Variation of on the traditional RNN designed to use time dependent data more effectively.



Example LSTM Diagram

LSTM Model Input

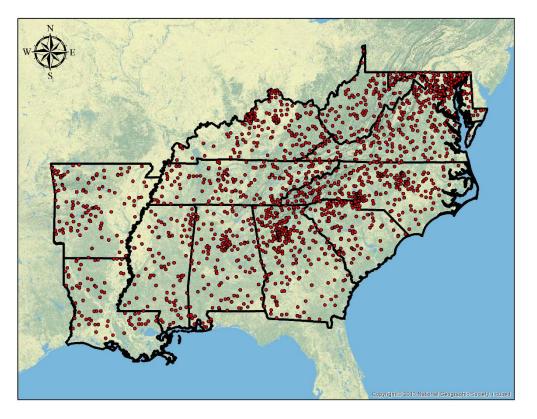
- The LSTM model was trained using available data over the Jan. 2010 – Dec. 2018.
- Input time-lagged features:
 - SPoRT LIS Relative Soil Moisture (0 10 cm, 10 – 40 cm, 40 – 100 cm, 100 – 200 cm, 0 – 200 cm)
 - Gauge Height
 - MRMS 6hr QPE for training (any QPF can be used for forecasting)



Project Area

The Geospatial Attributes of Gages for Evaluating Streamflow, version II, (GAGES-II) produced by USGS was used to get gauge and basin delineation shapefiles.

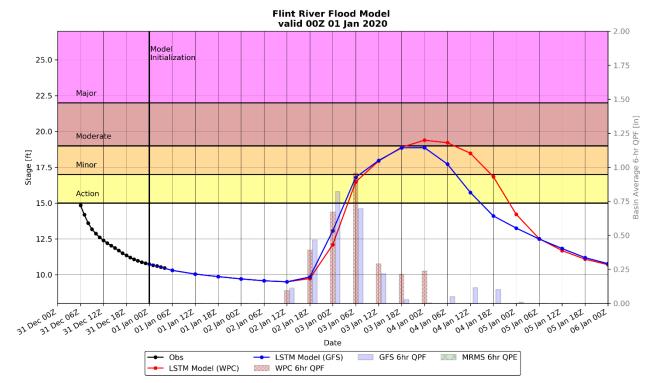
- ▶1,796 basins within the southeastU.S. were chosen for initial testing.
- Defined basin boundaries are used to take areal averages of rainfall and soil moisture.

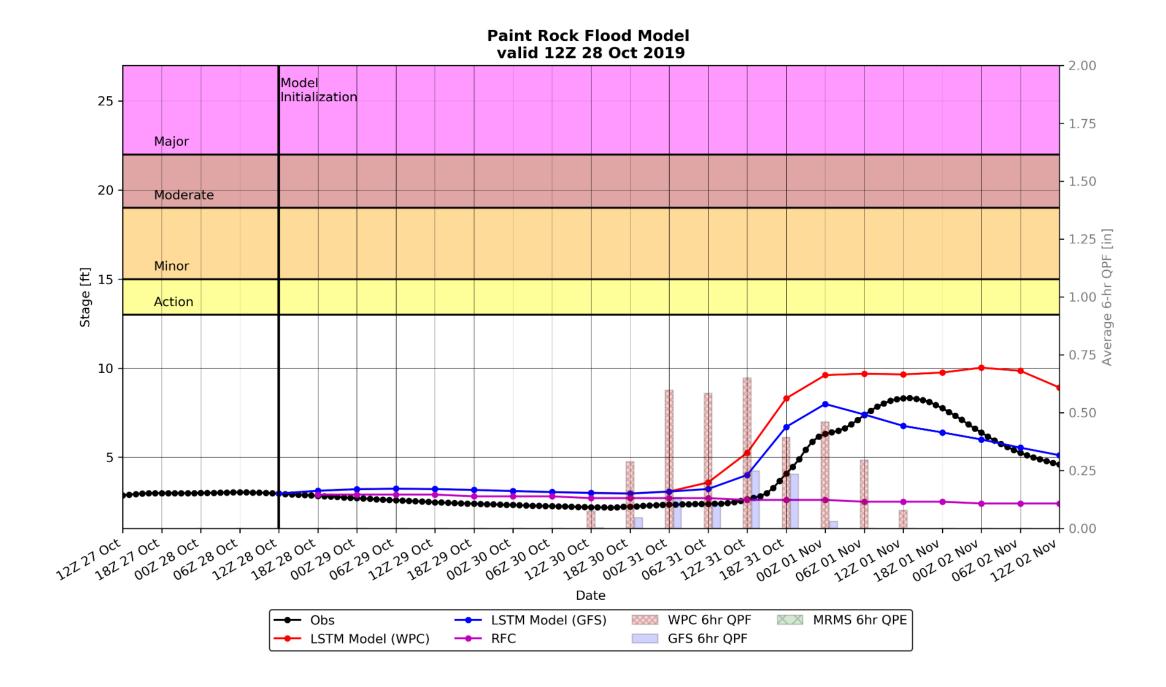


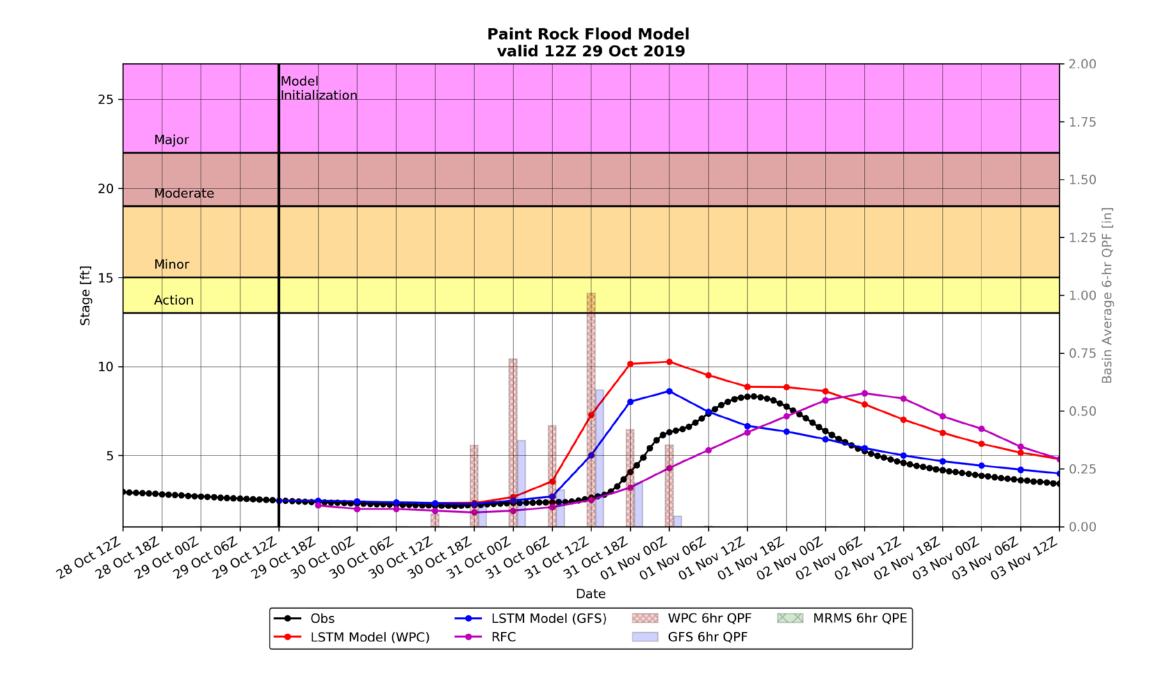
Southeast U.S. Domain

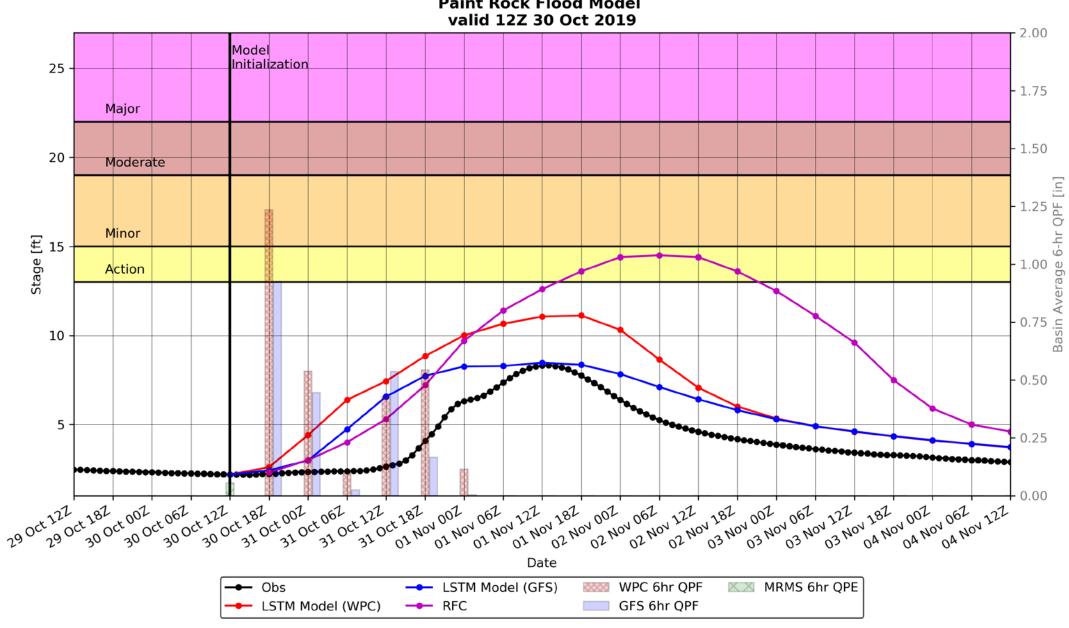
Operational Forecasts

- ≻5 day forecast of gauge height are being produced 4 times a day (0, 6, 12, 18 UTC).
 - ➤ Gauge height is predicted every 6 six hours within the 5 day period.
- Multiple models are run with different QPF (GFS, WPC) forcing.
 - Basin average precipitation is overlaid to allow forecasters to observe the model response to different forcing.







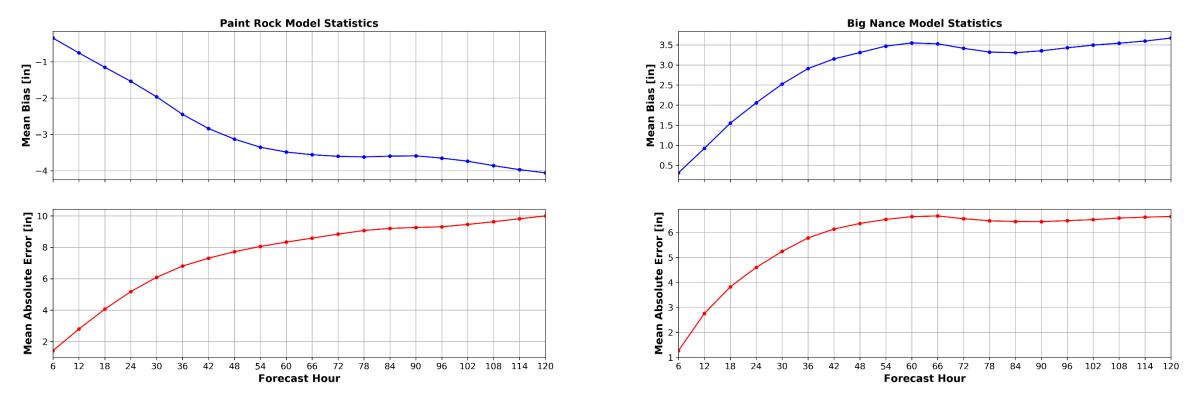


Paint Rock Flood Model

Validation

Preliminary validation was done over the January 2019 – May 2019 time period.

Mean bias and mean absolute error were calculated based on this time period.



Summary

- The LSTM approach presented here can be applied to any gauged river basin.
 - This allows NWS WFOs to have forecasts for basins that are not provided by their River Forecast Center (RFC).
- The developed model provides long-term forecasts that account for rainfall throughout.
- While the model has shown to have low error, it is only as good as the input QPF.
 - ➢ Forecasters must account for QPF uncertainties when looking at the output.

Thank you!

andrew.t.white@nasa.gov